TRACT 43212 - Plaquemines Parish, Louisiana

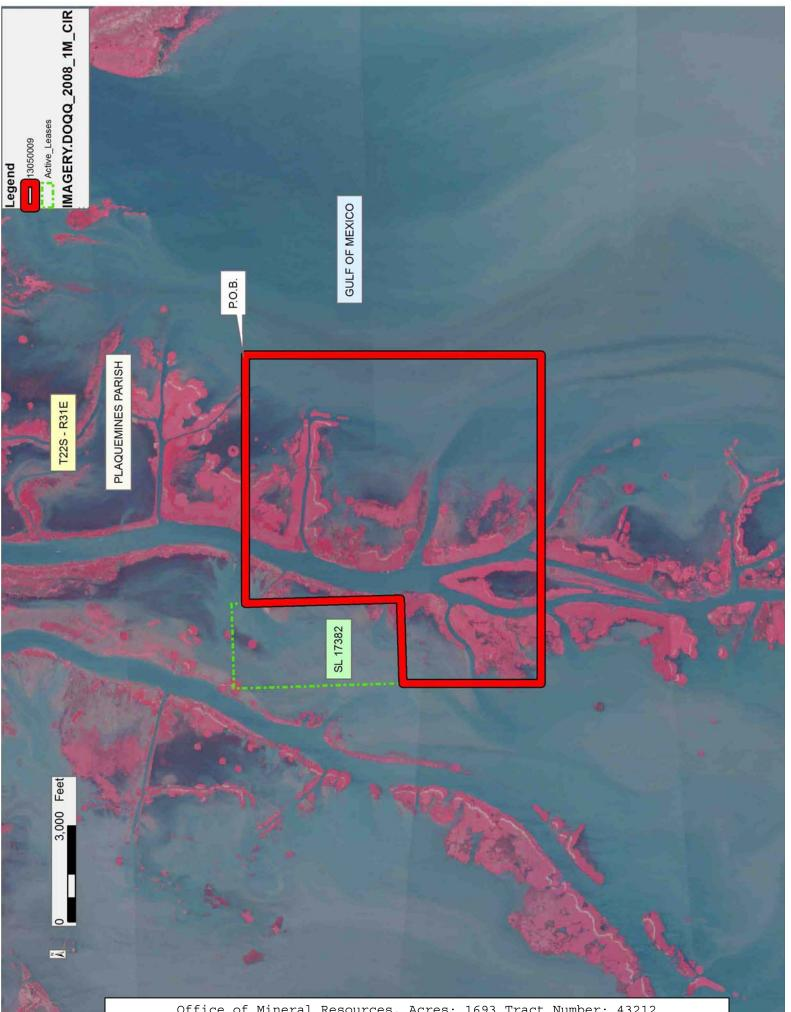
All of the lands now or formerly constituting the beds and bottoms of all water bodies of every nature and description as to which title is vested in the State of Louisiana, together with all islands arising therein and other lands formed by accretion or by reliction, where allowed by law, excepting tax adjudicated lands, and not presently under mineral lease on May 8, 2013, situated in Plaquemines Parish, Louisiana, and more particularly described as follows: Beginning at a point having Coordinates of X = 2,641,492.89 and Y = 197.761.00; thence South 9,236.00 feet to a point having Coordinates of X = 2,641,492.89 and Y = 188.525.00; thence West 10,269.50 feet to a point having Coordinates of X = 2,631,223.39 and Y = 188,525.00; thence North 4,320.06 feet to the Southwest corner of State Lease No. 17382 having Coordinates of X = 2,631,223.39 and Y = 192,845.06; thence along the boundary of said State Lease No. 17382 the following courses and distances: North 88 degrees 17 minutes 08 East 2,640.00 feet and North 01 degrees 42 minutes 53 West 4,839.12 feet to a point having Coordinates of X = 2,633,717.41 and Y = 197,761.00; thence East 7,775.47 feet to the point of beginning, LESS AND EXCEPT any right, title, and interest in lands owned by and not under lease from the State of Louisiana, on behalf of the Plaquemines Parish School Board, situated in Section 16, Township 22 South, Range 31 East, Plaquemines Parish, contained within the above described tract, Louisiana, containing approximately 1,693 acres, all as more particularly outlined on a plat on file in the Office of Mineral Resources, Department of Natural Resources. All bearings, distances and coordinates are based on Louisiana Coordinate System of 1927, (North or South Zone), where applicable.

NOTE: The above description of the Tract nominated for lease has been provided and corrected, where required, exclusively by the nomination party. Any mineral lease selected from this Tract and awarded by the Louisiana State Mineral and Energy Board shall be without warranty of any kind, either express, implied, or statutory, including, but not limited to, the implied warranties of merchantability and fitness for a particular purpose. Should the mineral lease awarded by the Louisiana State Mineral and Energy Board be subsequently modified, cancelled or abrogated due to the existence of conflicting leases, operating agreements, private claims or other future obligations or conditions which may affect all or any portion of the leased Tract, it shall not relieve the Lessee of the obligation to pay any bonus due thereon to the Louisiana State Mineral and Energy Board, nor shall the Louisiana State Mineral and Energy Board be obligated to refund any consideration paid by the Lessor prior to such modification, cancellation, or abrogation, including, but not limited to, bonuses, rentals and royalties.

NOTE: The State of Louisiana does hereby reserve, and this lease shall be subject to, the imprescriptible right of surface use in the nature of a servitude in favor of the Department of Natural Resources, including its Offices and Commissions, for the sole purpose of implementing, constructing, servicing and maintaining approved coastal zone management and/or restoration projects. Utilization of any and all rights derived under this lease by the mineral lessee, its agents, successors or assigns, shall not interfere with nor hinder the reasonable surface use by the Department of Natural Resources, its Offices or Commissions, as herein above reserved.

Applicant: HAROLD J. ANDERSON, INC.

Bidder	Cash	Price/	Rental	Oil	Gas	Other
	Payment	Acre				



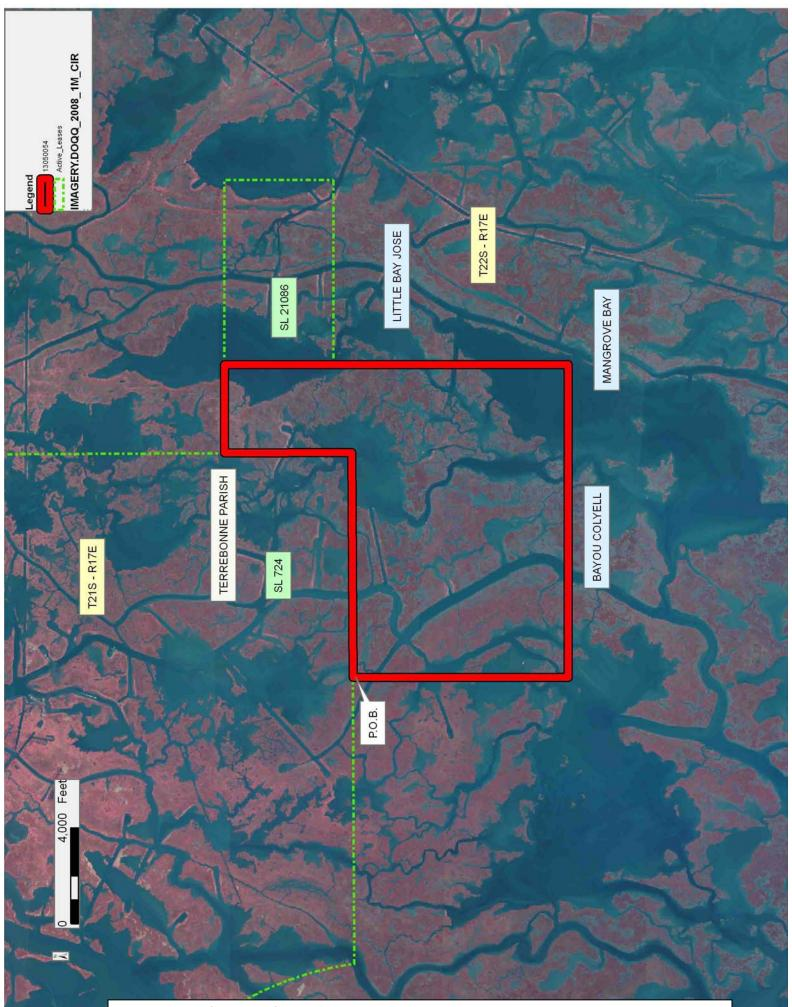
TRACT 43213 - Terrebonne Parish, Louisiana

All of the lands now or formerly constituting the beds and bottoms of all water bodies of every nature and description as to which title is vested in the State of Louisiana, together with all islands arising therein and other lands formed by accretion or by reliction, where allowed by law, excepting tax adjudicated lands, and not presently under mineral lease on in Terrebonne Parish, Louisiana, 8, 2013, situated May and more particularly described as follows: Beginning at a point on the South boundary of State Lease No. 724, as amended having Coordinates of X =2,177,466.13 and Y = 193,773.91; thence along the boundaries of said State Lease No. 724 the following courses: North 89 degrees 43 minutes 25 seconds East 9,380.44 feet to a point having Coordinates of X = 2,186,846.46 and Y = 193,819.16 and North 00 degrees 16 minutes 35 seconds West 5,313.25 feet to a point having Coordinates of X = 2,186,820.83 and Y = 199,132.35; thence East 3,691.78 feet to the Northwest corner of State Lease No. 21086 having Coordinates of X = 2,190,512.61 and Y = 199,132.35; thence South 4,550.00 feet along the West boundary of said State Lease No. 21086 to its Southwest corner having Coordinates of X = 2,190,512.61 and Y 194,582.35; thence continue South 9,771.92 feet to a point having = Coordinates of X = 2,190,512.61 and Y = 184,810.42; thence West 13,046.48 feet to a point having Coordinates of X = 2,177,466.13 and Y = 184,810.42; thence North 8,963.49 feet to the point of beginning, containing approximately 745 acres, all as more particularly outlined on a plat on file in the Office of Mineral Resources, Department of Natural Resources. All bearings, distances and coordinates are based on Louisiana Coordinate System of 1927, (North or South Zone), where applicable.

NOTE: The above description of the Tract nominated for lease has been provided and corrected, where required, exclusively by the nomination party. Any mineral lease selected from this Tract and awarded by the Louisiana State Mineral and Energy Board shall be without warranty of any kind, either express, implied, or statutory, including, but not limited to, the implied warranties of merchantability and fitness for a particular purpose. Should the mineral lease awarded by the Louisiana State Mineral and Energy Board be subsequently modified, cancelled or abrogated due to the existence of conflicting leases, operating agreements, private claims or other future obligations or conditions which may affect all or any portion of the leased Tract, it shall not relieve the Lessee of the obligation to pay any bonus due thereon to the Louisiana State Mineral and Energy Board, nor shall the Louisiana State Mineral and Energy Board be obligated to refund any consideration paid by the Lessor prior to such modification, cancellation, or abrogation, including, but not limited to, bonuses, rentals and royalties.

NOTE: The State of Louisiana does hereby reserve, and this lease shall be subject to, the imprescriptible right of surface use in the nature of a servitude in favor of the Department of Natural Resources, including its Offices and Commissions, for the sole purpose of implementing, constructing, servicing and maintaining approved coastal zone management and/or restoration projects. Utilization of any and all rights derived under this lease by the mineral lessee, its agents, successors or assigns, shall not interfere with nor hinder the reasonable surface use by the Department of Natural Resources, its Offices or Commissions, as herein above reserved.

Bidder	Cash	Price/	Rental	Oil	Gas	Other
	Payment	Acre				



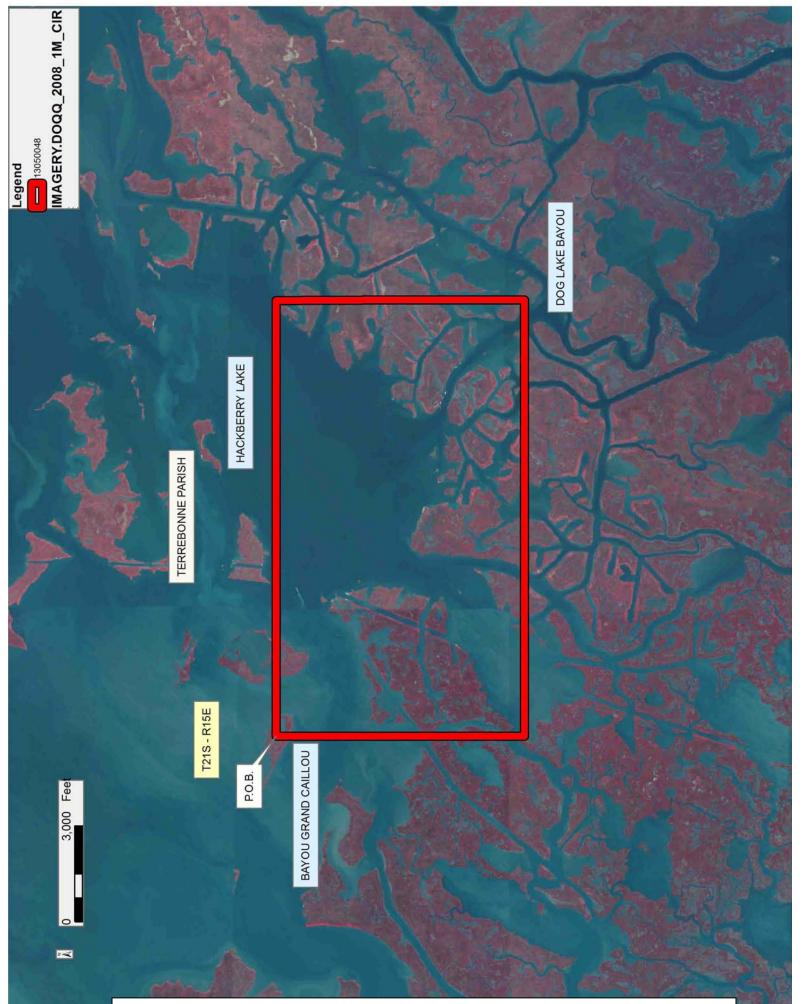
TRACT 43214 - Terrebonne Parish, Louisiana

All of the lands now or formerly constituting the beds and bottoms of all water bodies of every nature and description as to which title is vested in the State of Louisiana, together with all islands arising therein and other lands formed by accretion or by reliction, where allowed by law, excepting tax adjudicated lands, and not presently under mineral lease on May 8, 2013, situated in Terrebonne Parish, Louisiana, and more particularly described as follows: Beginning at a point having Coordinates of X = 2,141,530.30 and Y = 197,426.04; thence East 13,615.12 feet to a point having Coordinates of X = 2,155,145.41 and Y = 197,426.04; thence South 00 degrees 15 minutes 34 seconds East 3,759.76 feet to a point having Coordinates of X = 2,155,162.43 and Y = 193,666.32; thence South 3,992.76 feet to a point having Coordinates of X = 2,155,162.43 and Y = 189,673.56; thence West 13,632.13 feet to a point having Coordinates of X = 2,141,530.30 and Y = 189,673.56; thence North 7,752.48 feet to the point of beginning, containing approximately **1,349** acres, all as more particularly outlined on a plat on file in the Office of Mineral Resources, Department of Natural Resources. All bearings, distances and coordinates are based on Louisiana Coordinate System of 1927, (North or South Zone), where applicable.

NOTE: The above description of the Tract nominated for lease has been provided and corrected, where required, exclusively by the nomination party. Any mineral lease selected from this Tract and awarded by the Louisiana State Mineral and Energy Board shall be without warranty of any kind, either express, implied, or statutory, including, but not limited to, the implied warranties of merchantability and fitness for a particular purpose. Should the mineral lease awarded by the Louisiana State Mineral and Energy Board be subsequently modified, cancelled or abrogated due to the existence of conflicting leases, operating agreements, private claims or other future obligations or conditions which may affect all or any portion of the leased Tract, it shall not relieve the Lessee of the obligation to pay any bonus due thereon to the Louisiana State Mineral and Energy Board, nor shall the Louisiana State Mineral and Energy Board be obligated to refund any consideration paid by the Lessor prior to such modification, cancellation, or abrogation, including, but not limited to, bonuses, rentals and royalties.

NOTE: The State of Louisiana does hereby reserve, and this lease shall be subject to, the imprescriptible right of surface use in the nature of a servitude in favor of the Department of Natural Resources, including its Offices and Commissions, for the sole purpose of implementing, constructing, servicing and maintaining approved coastal zone management and/or restoration projects. Utilization of any and all rights derived under this lease by the mineral lessee, its agents, successors or assigns, shall not interfere with nor hinder the reasonable surface use by the Department of Natural Resources, its Offices or Commissions, as herein above reserved.

Bidder	Cash	Price/	Rental	Oil	Gas	Other
	Payment	Acre				



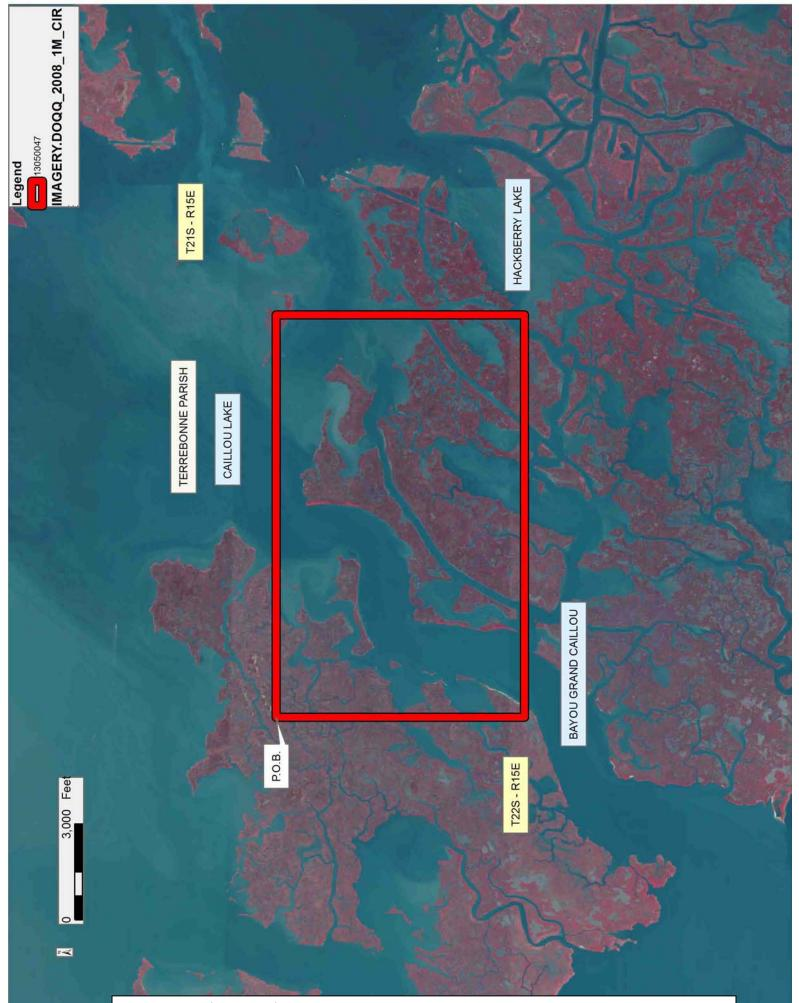
TRACT 43215 - Terrebonne Parish, Louisiana

All of the lands now or formerly constituting the beds and bottoms of all water bodies of every nature and description as to which title is vested in the State of Louisiana, together with all islands arising therein and other lands formed by accretion or by reliction, where allowed by law, excepting tax adjudicated lands, and not presently under mineral lease on May 8, 2013, situated in Terrebonne Parish, Louisiana, and more particularly described as follows: Beginning at a point having Coordinates of X = 2,128,941.78 and Y = 197,426.04; thence East 12,588.51 feet to a point having Coordinates of X = 2,141,530.30 and Y = 197,426.04; thence South 7,752.48 feet to a point having Coordinates of X = 2,141,530.30 and Y = 189,673.56; thence West 12,588.51 feet to a point having Coordinates of X = 2,128,941.78 and Y = 189,673.56; thence North 7,752.48 feet to the point of beginning, containing approximately **1111 acres**, all as more particularly outlined on a plat on file in the Office of Mineral Resources, Department of Natural Resources. All bearings, distances and coordinates are based on Louisiana Coordinate System of 1927, (North or South Zone), where applicable.

NOTE: The above description of the Tract nominated for lease has been provided and corrected, where required, exclusively by the nomination party. Any mineral lease selected from this Tract and awarded by the Louisiana State Mineral and Energy Board shall be without warranty of any kind, either express, implied, or statutory, including, but not limited to, the implied warranties of merchantability and fitness for a particular purpose. Should the mineral lease awarded by the Louisiana State Mineral and Energy Board be subsequently modified, cancelled or abrogated due to the existence of conflicting leases, operating agreements, private claims or other future obligations or conditions which may affect all or any portion of the leased Tract, it shall not relieve the Lessee of the obligation to pay any bonus due thereon to the Louisiana State Mineral and Energy Board, nor shall the Louisiana State Mineral and Energy Board be obligated to refund any consideration paid by the Lessor prior to such modification, cancellation, or abrogation, including, but not limited to, bonuses, rentals and royalties.

NOTE: The State of Louisiana does hereby reserve, and this lease shall be subject to, the imprescriptible right of surface use in the nature of a servitude in favor of the Department of Natural Resources, including its Offices and Commissions, for the sole purpose of implementing, constructing, servicing and maintaining approved coastal zone management and/or restoration projects. Utilization of any and all rights derived under this lease by the mineral lessee, its agents, successors or assigns, shall not interfere with nor hinder the reasonable surface use by the Department of Natural Resources, its Offices or Commissions, as herein above reserved.

Bidder	Cash	Price/	Rental	Oil	Gas	Other
	Payment	Acre				



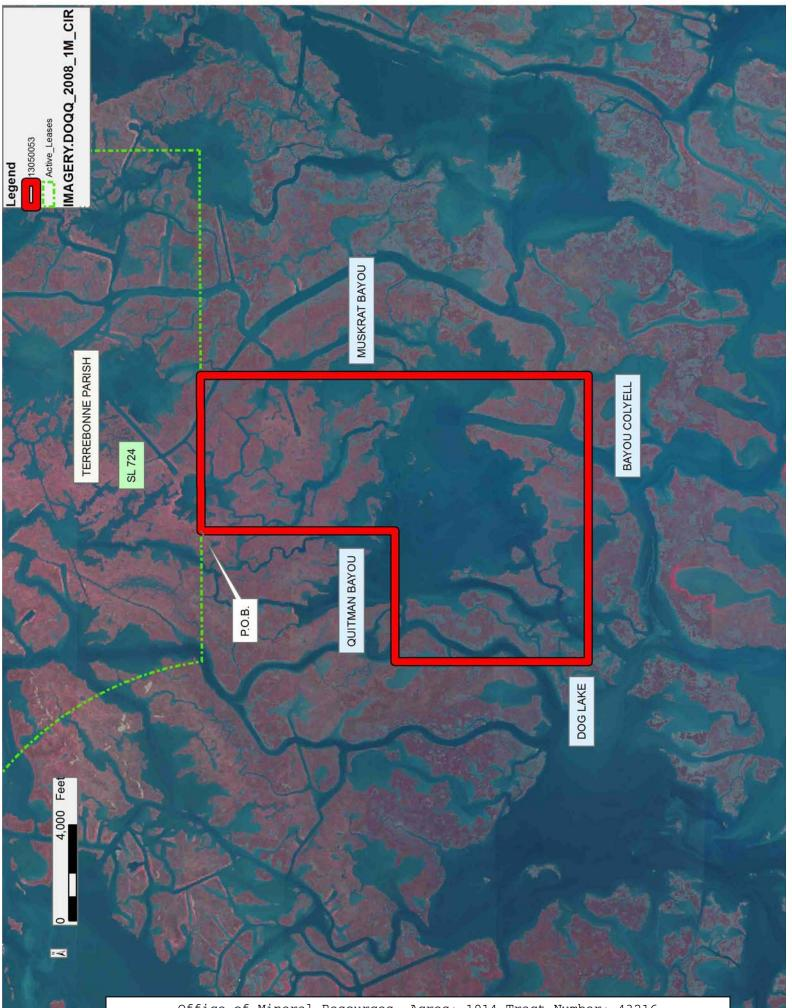
TRACT 43216 - Terrebonne Parish, Louisiana

All of the lands now or formerly constituting the beds and bottoms of all water bodies of every nature and description as to which title is vested in the State of Louisiana, together with all islands arising therein and other lands formed by accretion or by reliction, where allowed by law, excepting tax adjudicated lands, and not presently under mineral lease on in Terrebonne Parish, Louisiana, 8, 2013, situated May and more particularly described as follows: Beginning at a point on the Southern boundary of State Lease No. 724, as amended having Coordinates of X =2,170,985.25 and Y = 193,742.65; thence North 89 degrees 43 minutes 25 seconds East 6,480.96 feet along the South boundary of said State Lease No. 724 to a point having Coordinates of X = 2,177,466.13 and Y =193,773.91; thence South 16,160.44 feet to a point having Coordinates of X = 2,177,466.13 and Y = 177,613.47; thence West 11,929.82 feet to a point having Coordinates of X = 2,165,536.31 and Y = 177,613.47; thence North 8,052.85 feet to a point having Coordinates of X = 2,165,536.31 and Y = 185,666.32; thence East 5,448.94 feet to a point having Coordinates of X = 2,170,985.25 and Y = 185,666.32; thence North 8,076.33 feet to the point containing approximately 1,914 of beginning, acres, all as more particularly outlined on a plat on file in the Office of Mineral Resources, Department of Natural Resources. All bearings, distances and coordinates are based on Louisiana Coordinate System of 1927, (North or South Zone), where applicable.

NOTE: The above description of the Tract nominated for lease has been provided and corrected, where required, exclusively by the nomination party. Any mineral lease selected from this Tract and awarded by the Louisiana State Mineral and Energy Board shall be without warranty of any kind, either express, implied, or statutory, including, but not limited to, the implied warranties of merchantability and fitness for a particular purpose. Should the mineral lease awarded by the Louisiana State Mineral and Energy Board be subsequently modified, cancelled or abrogated due to the existence of conflicting leases, operating agreements, private claims or other future obligations or conditions which may affect all or any portion of the leased Tract, it shall not relieve the Lessee of the obligation to pay any bonus due thereon to the Louisiana State Mineral and Energy Board, nor shall the Louisiana State Mineral and Energy Board be obligated to refund any consideration paid by the Lessor prior to such modification, cancellation, or abrogation, including, but not limited to, bonuses, rentals and royalties.

NOTE: The State of Louisiana does hereby reserve, and this lease shall be subject to, the imprescriptible right of surface use in the nature of a servitude in favor of the Department of Natural Resources, including its Commissions, Offices and for the sole purpose of implementing, constructing, servicing and maintaining approved coastal zone management and/or restoration projects. Utilization of any and all rights derived under this lease by the mineral lessee, its agents, successors or assigns, shall not interfere with nor hinder the reasonable surface use by the Department of Natural Resources, its Offices or Commissions, as herein above reserved.

Bidder	Cash	Price/ Acre	Rental	Oil	Gas	Other
	Payment	Acre				



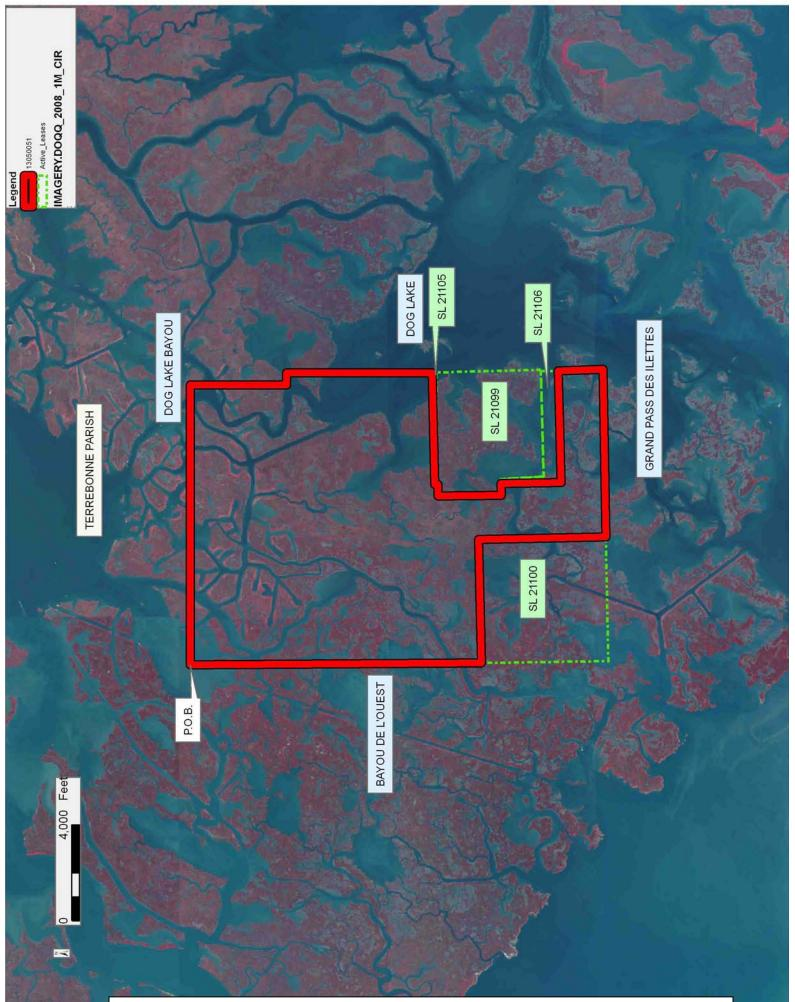
TRACT 43217 - Terrebonne Parish, Louisiana

All of the lands now or formerly constituting the beds and bottoms of all water bodies of every nature and description as to which title is vested in the State of Louisiana, together with all islands arising therein and other lands formed by accretion or by reliction, where allowed by law, excepting tax adjudicated lands, and not presently under mineral lease on May 8, 2013, situated in Terrebonne Parish, Louisiana, and more particularly described as follows: Beginning at a point having Coordinates of X = 2,143,506.40 and Y = 189,673.56; thence East 11,656.03 feet to a point having Coordinates of X = 2,155,162.43 and Y = 189,673.56; thence South 4,007.24 feet to a point having Coordinates of X = 2,155,162.43 and Y = 185,666.32; thence East 510.52 feet to a point having Coordinates of X = 2,155,672.95 and Y = 185,666.32; thence South 00 degrees 00 minutes 03 seconds East 6,071.04 feet to the Northeast corner of State Lease No. 21105 having Coordinates of X = 2,155,673.03 and Y = 179,595.28; thence along the boundaries of said State Lease No. 21105 the following courses: South 88 degrees 43 minutes 07 seconds West 4,656.84 feet to a point having Coordinates of X = 2,151,017.36 and Y = 179,491.13 and South 00 degrees 54 minutes 21 seconds East 132.74 feet to its Southwest corner and a point on the North boundary of State Lease No. 21099 having Coordinates of X = 2,151,019.46 and Y = 179,358.41; thence along the boundaries of said State Lease No. 21099 the following courses: South 89 degrees 14 minutes 27 seconds West 483.50 feet to a point having Coordinates of X = 2,150,536.00 and Y = 179,352.00, South 00 degrees 45 minutes 33 seconds East 2,641.23 feet to a point having Coordinates of X = 2,150,571.00 and Y = 176,711.00 and North 88 degrees 43 minutes 10 seconds East 490.26 feet to the Northwest corner of State Lease No. 21106 having Coordinates of X = 2,151,061.14 and Y = 176,721.96; thence along the boundaries of said State Lease No. 21106 the following courses: South 00 degrees 54 minutes 21 seconds East 2,501.33 feet to a point having Coordinates of Х = 2,151,100.68 and Y = 174,220.94 and North 88 degrees 35 minutes 25 seconds East 4,657.09 feet to its Southeast corner having Coordinates of X = 2,155,756.36 and Y = 174,335.51; thence South 01 degrees 46 minutes 40 seconds East 1,867.34 feet to a point having Coordinates of Х = 2,155,814.29 and Y = 172,469.07; thence South 89 degrees 04 minutes 00 seconds West 6,985.50 feet to the Southeast corner of State Lease No. 21100 having Coordinates of X = 2,148,829.71 and Y = 172,355.27; thence along the boundaries of said State Lease No. 21100 the following courses: North 01 degrees 07 minutes 24 seconds West 5,312.87 feet to a point having Coordinates of X = 2,148,725.56 and Y = 177,667.12 and South 88 degrees 36 minutes 30 seconds West 5,146.73 feet to its Northwest corner having Coordinates of X = 2,143,580.35 and Y = 177,542.13; thence North 00 degrees 20 minutes 57 seconds West 12,131.66 feet to the point of beginning, containing approximately 868 acres, all as more particularly outlined on a plat on file in the Office of Mineral Resources, Department of Natural Resources. All bearings, distances and coordinates are based on Louisiana Coordinate System of 1927, (North or South Zone), where applicable.

NOTE: The above description of the Tract nominated for lease has been provided and corrected, where required, exclusively by the nomination party. Any mineral lease selected from this Tract and awarded by the Louisiana State Mineral and Energy Board shall be without warranty of any kind, either express, implied, or statutory, including, but not limited to, the implied warranties of merchantability and fitness for a particular purpose. Should the mineral lease awarded by the Louisiana State Mineral and Energy Board be subsequently modified, cancelled or abrogated due to the existence of conflicting leases, operating agreements, private claims or other future obligations or conditions which may affect all or any portion of the leased Tract, it shall not relieve the Lessee of the obligation to pay any bonus due thereon to the Louisiana State Mineral and Energy Board, nor shall the Louisiana State Mineral and Energy Board be obligated to refund any consideration paid by the Lessor prior to such modification, cancellation, or abrogation, including, but not limited to, bonuses, rentals and royalties.

NOTE: The State of Louisiana does hereby reserve, and this lease shall be subject to, the imprescriptible right of surface use in the nature of a servitude in favor of the Department of Natural Resources, including its of implementing, Commissions, purpose Offices and for the sole constructing, servicing and maintaining approved coastal zone management and/or restoration projects. Utilization of any and all rights derived under this lease by the mineral lessee, its agents, successors or assigns, shall not interfere with nor hinder the reasonable surface use by the Department of Natural Resources, its Offices or Commissions, as herein above reserved.

Bidder	Cash	Price/	Rental	Oil	Gas	Other
	Payment	Acre				



Office of Mineral Resources, Acres: 868 Tract Number: 43217

TRACT 43218 - Terrebonne Parish, Louisiana

All of the lands now or formerly constituting the beds and bottoms of all water bodies of every nature and description as to which title is vested in the State of Louisiana, together with all islands arising therein and other lands formed by accretion or by reliction, where allowed by law, excepting tax adjudicated lands, and not presently under mineral lease on 8, 2013, situated in Terrebonne Parish, Louisiana, May and more particularly described as follows: Beginning at a point having Coordinates of X = 2,128,941.78 and Y = 189,673.56; thence East 14,564.62 feet to a point having Coordinates of X = 2,143,506.40 and Y = 189,673.56; thence South 00 degrees 20 minutes 57 seconds East 12,131.66 feet to the Northeast corner of State Lease No. 21100 having Coordinates of X = 2,143,580.35 and Y = 177,542.13; thence South 00 degrees 54 minutes 08 seconds East 5,269.34 feet along the West boundary of said State Lease No. 21100 to a point having Coordinates of X = 2,143,663.32 and Y = 172,273.45; thence North 89 degrees 55 minutes 01 seconds West 1,763.32 feet to a point on the East boundary of State Lease No. 15784, as amended having Coordinates of X = 2,141,900.00 and Y = 172,276.00; thence along the boundaries of said State Lease No. 15784 the following courses: North 3,724.00 feet to a point having Coordinates of X = 2,141,900.00 and Y = 176,000.00, West 3,400.00 feet to a point having Coordinates of X =2,138,500.00 and Y = 176,000.00 and South 3,670.65 feet to its Southwest corner having Coordinates of X = 2,138,500.00 and Y = 172,329.35; thence South 88 degrees 57 minutes 40 seconds West 8,826.60 feet to a point on the Louisiana Coastline, as decreed by the Supreme Court of the United States, as determined by a Special Master appointed therein, in litigation styled United States v. State of Louisiana et al No. 9 Original, in 1975, having Coordinates of X = 2,129,674.85 and Y = 172,169.32; thence along said Coastline the following courses: Northeasterly along a straight line to a point having Coordinates of X = 2,131,078 and Y = 175,500.00 and Northwesterly along a straight line to a point having Coordinates of X = 2,128,929.87 and Y = 177,567.82; thence North 00 degrees 03 minutes 23 seconds East 12,105.75 feet to point of beginning, LESS AND EXCEPT any right, title, and interest in lands owned by and not under lease from the State of Louisiana, on behalf of the Terrebonne Parish School Board, situated in Section 16, Township 22 South, Range 15 East, Terrebonne Parish, Louisiana, contained within the above described tract, containing approximately 1,668 acres, all as more particularly outlined on a plat on file in the Office of Mineral Resources, Department of Natural Resources. All bearings, distances and coordinates are based on Louisiana Coordinate System of 1927, (North or South Zone), where applicable.

NOTE: The above description of the Tract nominated for lease has been provided and corrected, where required, exclusively by the nomination party. Any mineral lease selected from this Tract and awarded by the Louisiana State Mineral and Energy Board shall be without warranty of any kind, either express, implied, or statutory, including, but not limited to, the implied warranties of merchantability and fitness for a particular purpose. Should the mineral lease awarded by the Louisiana State Mineral and Energy Board be subsequently modified, cancelled or abrogated due to the existence of conflicting leases, operating agreements, private claims or other future obligations or conditions which may affect all or any portion of the leased Tract, it shall not relieve the Lessee of the obligation to pay any bonus due thereon to the Louisiana State Mineral and Energy Board, nor shall the Louisiana State Mineral and Energy Board be obligated to refund any consideration paid by the Lessor prior to such modification, cancellation, or abrogation, including, but not limited to, bonuses, rentals and royalties.

NOTE: The State of Louisiana does hereby reserve, and this lease shall be subject to, the imprescriptible right of surface use in the nature of a servitude in favor of the Department of Natural Resources, including its Offices and Commissions, for purpose of implementing, the sole constructing, servicing and maintaining approved coastal zone management and/or restoration projects. Utilization of any and all rights derived under this lease by the mineral lessee, its agents, successors or assigns, shall not interfere with nor hinder the reasonable surface use by the Department of Natural Resources, its Offices or Commissions, as herein above reserved.

Bidder	Cash	Price/	Rental	Oil	Gas	Other
	Payment	Acre				



TRACT 43219 - Terrebonne Parish, Louisiana

All of the lands now or formerly constituting the beds and bottoms of all water bodies of every nature and description as to which title is vested in the State of Louisiana, together with all islands arising therein and other lands formed by accretion or by reliction, where allowed by law, excepting tax adjudicated lands, and not presently under mineral lease on in Terrebonne Parish, Louisiana, 8, 2013, situated May and more particularly described as follows: Beginning at a point having Coordinates of X = 2,155,672.95 and Y = 185,666.32; thence East 9,863.36 feet to a point having Coordinates of X = 2,165,536.31 and Y = 185,666.32; thence South 13,374.98 feet to a point having Coordinates of X = 2,165,536.31 and Y = 172,291.34; thence North 88 degrees 57 minutes 10 seconds West 9,723.65 feet to a point having Coordinates of X = 2,155,814.29 and Y =172,469.07; thence North 01 degrees 46 minutes 40 seconds West 1,867.34 feet to the Southeast corner of State Lease No. 21106 having Coordinates of X = 2,155,756.36 and Y = 174,335.51; thence North 00 degrees 54 minutes 28 seconds West 725.03 feet along the East boundary of said State Lease No. 21106 to its Northeast corner and a point on the South boundary of State Lease No. 21099 having Coordinates of X = 2,155,744.87 and Y =175,060.45; thence along the boundaries of said State Lease No. 21099 the following courses: North 88 degrees 31 minutes 17 seconds East 60.15 feet to a point having Coordinates of X = 2,155,805.00 and Y = 175,062.00, North 01 degrees 28 minutes 43 seconds West 4,359.79 feet to a point having Coordinates of X = 2,155,692.50 and Y = 179,420.34 and South 89 degrees 14 minutes 27 seconds West 16.69 feet to the Southeast corner of State Lease No. 21105 having Coordinates of X = 2,155,675.81 and Y = 179,420.12; thence North 00 degrees 54 minutes 28 seconds West 175.19 feet along the east boundary of said State Lease No. 21105 to its Northeast corner having Coordinates of X = 2,155,673.03 and Y = 179,595.28; thence North 00 degrees 00 minutes 03 seconds West 6,071.04 feet to the point of beginning, LESS AND EXCEPT any right, title, and interest in lands owned by and not under lease from the State of Louisiana, on behalf of the Terrebonne Parish School Board, situated in Section 16, Township 22 South, Range 16 East, Terrebonne Parish, Louisiana, contained within the above described tract, containing approximately 1,951 acres, all as more particularly outlined on a plat on file in the Office of Mineral Resources, Department of Natural Resources. All bearings, distances and coordinates are based on Louisiana Coordinate System of 1927, (North or South Zone), where applicable.

NOTE: The above description of the Tract nominated for lease has been provided and corrected, where required, exclusively by the nomination party. Any mineral lease selected from this Tract and awarded by the Louisiana State Mineral and Energy Board shall be without warranty of any kind, either express, implied, or statutory, including, but not limited to, the implied warranties of merchantability and fitness for a particular purpose. Should the mineral lease awarded by the Louisiana State Mineral and Energy Board be subsequently modified, cancelled or abrogated due to the existence of conflicting leases, operating agreements, private claims or other future obligations or conditions which may affect all or any portion of the leased Tract, it shall not relieve the Lessee of the obligation to pay any bonus due thereon to the Louisiana State Mineral and Energy Board, nor shall the Louisiana State Mineral and Energy Board be obligated to refund any consideration paid by the Lessor prior to such modification, cancellation, or abrogation, including, but not limited to, bonuses, rentals and royalties.

NOTE: The State of Louisiana does hereby reserve, and this lease shall be subject to, the imprescriptible right of surface use in the nature of a servitude in favor of the Department of Natural Resources, including its Offices and Commissions, for the sole purpose of implementing, constructing, servicing and maintaining approved coastal zone management and/or restoration projects. Utilization of any and all rights derived under this lease by the mineral lessee, its agents, successors or assigns, shall not interfere with nor hinder the reasonable surface use by the Department of Natural Resources, its Offices or Commissions, as herein above reserved.

Bidder	Cash	Price/	Rental	Oil	Gas	Other
	Payment	Acre				

