TRACT 44024 - St. Helena Parish, Louisiana

All of the lands now or formerly constituting the beds and bottoms of all water bodies of every nature and description as to which title is vested in the State of Louisiana, together with all islands arising therein and other lands formed by accretion or by reliction, where allowed by law, excepting tax adjudicated lands, and not presently under mineral lease on August 13, 2014, situated in St. Helena Parish, Louisiana, and more particularly described as follows: Beginning at a point having Coordinates of X = 2,214,050.00 and Y = 778,950.00; thence East 10,000.00 feet to a point having Coordinates of X = 2,224,050.00 and Y = 778,950.00; thence South 13,150.00 feet to a point having Coordinates of X = 2,224,050.00 and Y = 765,800.00; thence West 10,000.00 feet to a point having Coordinates of X = 2,214,050.00 and Y = 765,800.00; thence North 13,150.00 feet to the point of beginning, containing approximately 25 acres, all particularly outlined on a plat on file in the Office of Mineral Resources, Department of Natural Resources. All bearings, distances and coordinates are based on Louisiana Coordinate System of 1927, (North or South Zone), where applicable.

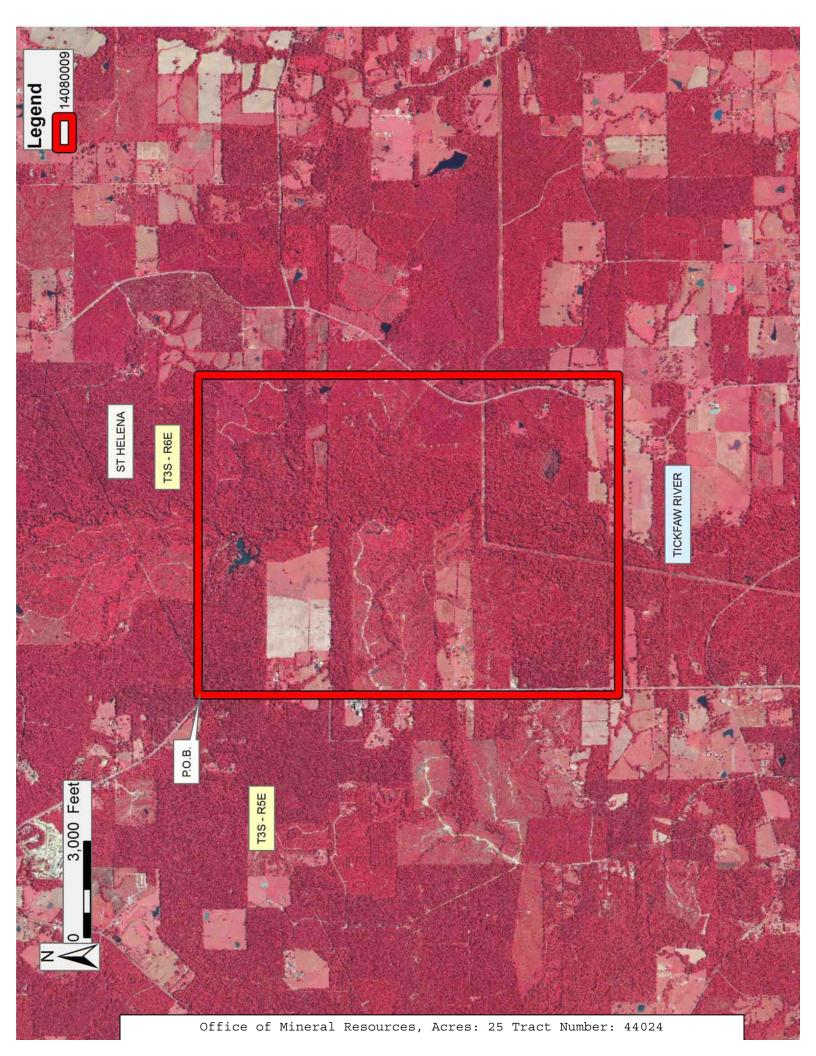
NOTE: The above description of the Tract nominated for lease has been provided and corrected, where required, exclusively by the nomination party. Any mineral lease selected from this Tract and awarded by the Louisiana State Mineral and Energy Board shall be without warranty of any kind, either express, implied, or statutory, including, but not limited to, the implied warranties of merchantability and fitness for a particular purpose. Should the mineral lease awarded by the Louisiana State Mineral and Energy Board be subsequently modified, cancelled or abrogated due to the existence of conflicting leases, operating agreements, private claims or other future obligations or conditions which may affect all or any portion of the leased Tract, it shall not relieve the Lessee of obligation to pay any bonus due thereon to the Louisiana State Mineral and Energy Board, nor shall the Louisiana State Mineral and Energy Board be obligated to refund any consideration paid by the Lessor prior to such modification, cancellation, or abrogation, including, but not limited to, bonuses, rentals and royalties.

NOTE: The Office of Mineral Resources will require a minimum bonus of \$250 per acre and a minimum royalty of 22.5%.

NOTE: A portion of this tract is located on or adjacent to a Louisiana designated Natural and Scenic River. The applicant must obtain authorization from the Louisiana Department of Wildlife and Fisheries, Scenic Rivers Program prior to initiating any activities within or adjacent to the river, including, but not limited to, crossings by roads and pipelines, well sites, production facilities and water withdrawals.

Applicant: STAFF OFFICE OF MINERAL RESOURCES

Bidder	Cash	Price/	Rental	Oil	Gas	Other
	Payment	Acre				



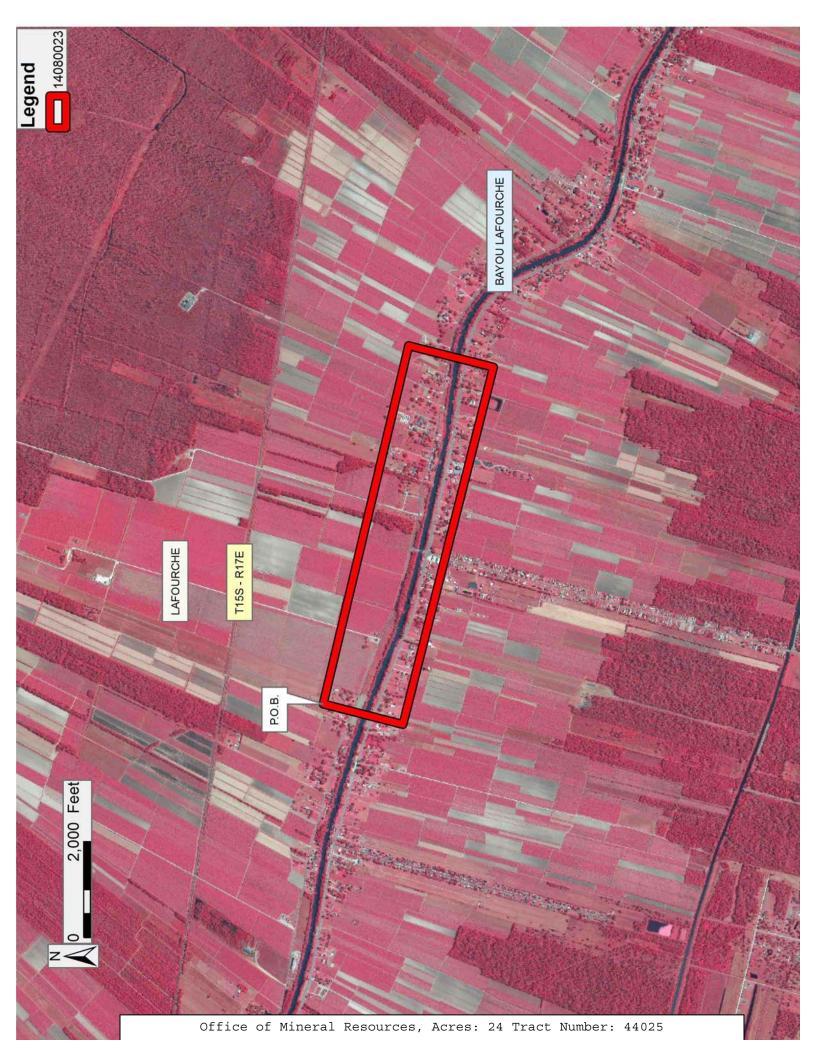
TRACT 44025 - Lafourche Parish, Louisiana

All of the lands now or formerly constituting the beds and bottoms of all water bodies of every nature and description as to which title is vested in the State of Louisiana, together with all islands arising therein and other lands formed by accretion or by reliction, where allowed by law, excepting tax adjudicated lands, and not presently under mineral lease on August 13, 2014, situated in Lafourche Parish, Louisiana, and more particularly described as follows: Beginning at a point having Coordinates of X = 2,188,898.97 and Y = 397,917.20; thence South 76 degrees 35 minutes 44 seconds East 7,679.79 feet to a point having Coordinates of X = 2,196,369.54 and Y = 396,136.84; thence South 14 degrees 12 minutes 02 seconds West 1,815.61 feet to a point having Coordinates 2,195,924.14 and Y = 394,376.71; thence North 75 degrees 49 minutes 36 West 7,684.24 feet to a point having Coordinates 2,188,473.81 and Y = 396,258.23; thence North 14 degrees 22 minutes 27 seconds East 1,712.59 feet to the point of beginning, containing approximately 24 acres, all as more particularly outlined on a plat on file in the Office of Mineral Resources, Department of Natural Resources. All bearings, distances and coordinates are based on Louisiana Coordinate System of 1927, (North or South Zone), where applicable.

NOTE: The above description of the Tract nominated for lease has been provided and corrected, where required, exclusively by the nomination party. Any mineral lease selected from this Tract and awarded by the Louisiana State Mineral and Energy Board shall be without warranty of any kind, either express, implied, or statutory, including, but not limited to, the implied warranties of merchantability and fitness for a particular purpose. Should the mineral lease awarded by the Louisiana State Mineral and Energy Board be subsequently modified, cancelled or abrogated due to the existence of conflicting leases, operating agreements, private claims or other future obligations or conditions which may affect all or any portion of the leased Tract, it shall not relieve the Lessee of obligation to pay any bonus due thereon to the Louisiana State Mineral and Energy Board, nor shall the Louisiana State Mineral and Energy Board be obligated to refund any consideration paid by the Lessor prior to such modification, cancellation, or abrogation, including, but not limited to, bonuses, rentals and royalties.

Applicant: LESLIE M. COOPER

Bidder	Cash	Price/	Rental	Oil	Gas	Other
	Payment	Acre				



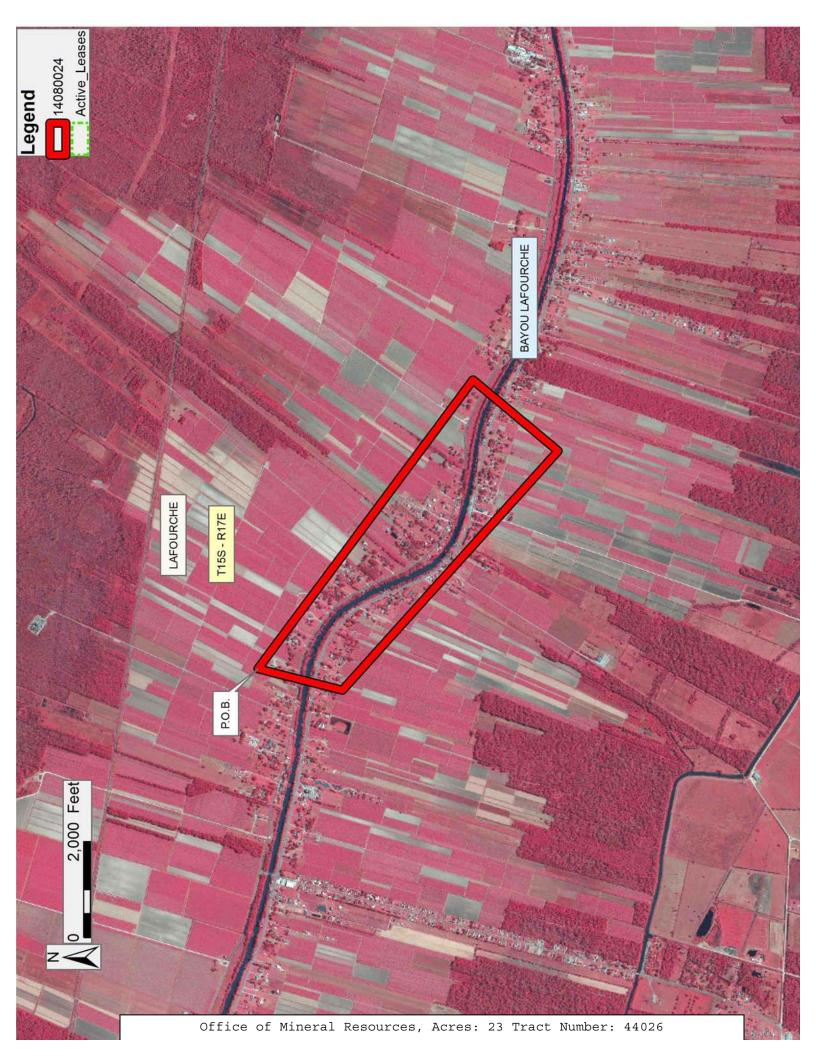
TRACT 44026 - Lafourche Parish, Louisiana

All of the lands now or formerly constituting the beds and bottoms of all water bodies of every nature and description as to which title is vested in the State of Louisiana, together with all islands arising therein and other lands formed by accretion or by reliction, where allowed by law, excepting tax adjudicated lands, and not presently under mineral lease on August 13, 2014, situated in Lafourche Parish, Louisiana, and more particularly described as follows: Beginning at a point having Coordinates of X = 2,196,369.54 and Y = 396,136.84; thence South 53 degrees 18 minutes 20 seconds East 7,504.03 feet to a point having Coordinates of X =2,202,386.52 and Y = 391,652.82; thence South 39 degrees 50 minutes 48 West 2,306.61 feet to a point having Coordinates 2,200,908.60 and Y = 389,881.89; thence North 47 degrees 57 minutes 25 West 6,711.79 feet to a point having Coordinates 2,195,924.14 and Y = 394,376.71; thence North 14 degrees 12 minutes 02 seconds East 1,815.61 feet to the point of beginning, containing approximately 23 acres, all as more particularly outlined on a plat on file in the Office of Mineral Resources, Department of Natural Resources. All bearings, distances and coordinates are based on Louisiana Coordinate System of 1927, (North or South Zone), where applicable.

NOTE: The above description of the Tract nominated for lease has been provided and corrected, where required, exclusively by the nomination party. Any mineral lease selected from this Tract and awarded by the Louisiana State Mineral and Energy Board shall be without warranty of any kind, either express, implied, or statutory, including, but not limited to, the implied warranties of merchantability and fitness for a particular purpose. Should the mineral lease awarded by the Louisiana State Mineral and Energy Board be subsequently modified, cancelled or abrogated due to the existence of conflicting leases, operating agreements, private claims or other future obligations or conditions which may affect all or any portion of the leased Tract, it shall not relieve the Lessee of obligation to pay any bonus due thereon to the Louisiana State Mineral and Energy Board, nor shall the Louisiana State Mineral and Energy Board be obligated to refund any consideration paid by the Lessor prior to such modification, cancellation, or abrogation, including, but not limited to, bonuses, rentals and royalties.

Applicant: LESLIE M. COOPER

Bidder	Cash	Price/	Rental	Oil	Gas	Other
	Payment	Acre				



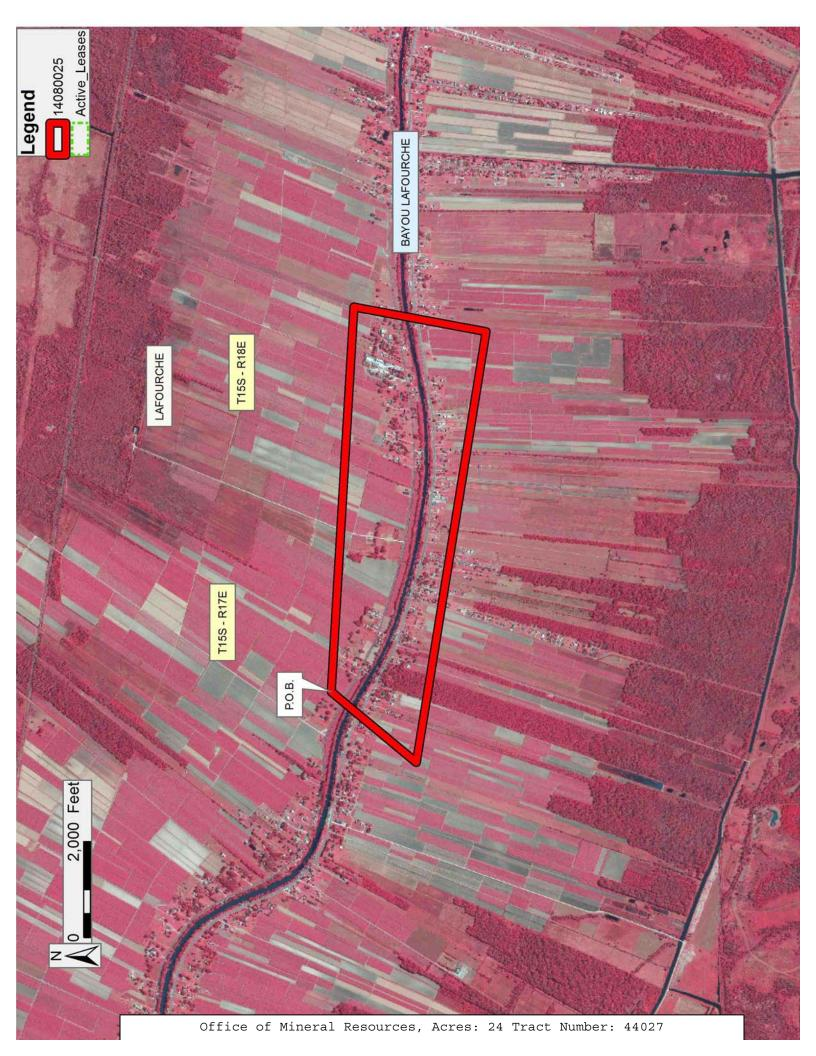
TRACT 44027 - Lafourche Parish, Louisiana

All of the lands now or formerly constituting the beds and bottoms of all water bodies of every nature and description as to which title is vested in the State of Louisiana, together with all islands arising therein and other lands formed by accretion or by reliction, where allowed by law, excepting tax adjudicated lands, and not presently under mineral lease on August 13, 2014, situated in Lafourche Parish, Louisiana, and more particularly described as follows: Beginning at a point having Coordinates of X = 2,202,386.52 and Y = 391,652.82; thence South 86 degrees 39 minutes 30 seconds East 8,032.81 feet to a point having Coordinates of X =2,210,405.67 and Y = 391,184.59; thence South 10 degrees 32 minutes 47 seconds West 2,800.42 feet to a point having Coordinates of 2,209,893.11 and Y = 388,431.48; thence North 80 degrees 49 minutes 46 West 9,100.83 feet to a point having Coordinates of 2,200,908.60 and Y = 389,881.89; thence North 39 degrees 50 minutes 48 seconds East 2,306.61 feet to the point of beginning, containing approximately 24 acres, all as more particularly outlined on a plat on file in the Office of Mineral Resources, Department of Natural Resources. All bearings, distances and coordinates are based on Louisiana Coordinate System of 1927, (North or South Zone), where applicable.

NOTE: The above description of the Tract nominated for lease has been provided and corrected, where required, exclusively by the nomination party. Any mineral lease selected from this Tract and awarded by the Louisiana State Mineral and Energy Board shall be without warranty of any kind, either express, implied, or statutory, including, but not limited to, the implied warranties of merchantability and fitness for a particular purpose. Should the mineral lease awarded by the Louisiana State Mineral and Energy Board be subsequently modified, cancelled or abrogated due to the existence of conflicting leases, operating agreements, private claims or other future obligations or conditions which may affect all or any portion of the leased Tract, it shall not relieve the Lessee of obligation to pay any bonus due thereon to the Louisiana State Mineral and Energy Board, nor shall the Louisiana State Mineral and Energy Board be obligated to refund any consideration paid by the Lessor prior to such modification, cancellation, or abrogation, including, but not limited to, bonuses, rentals and royalties.

Applicant: LESLIE M. COOPER

Bidder	Cash	Price/	Rental	Oil	Gas	Other
	Payment	Acre				



TRACT 44028 - Lafourche Parish, Louisiana

All of the lands now or formerly constituting the beds and bottoms of all water bodies of every nature and description as to which title is vested in the State of Louisiana, together with all islands arising therein and other lands formed by accretion or by reliction, where allowed by law, excepting tax adjudicated lands, and not presently under mineral lease on 2014, situated in Lafourche Parish, Louisiana, and more August 13, particularly described as follows: Beginning at a point having Coordinates of X = 2,252,548.00 and Y = 346,271.73; thence North 71 degrees 53 minutes seconds East 8,907.97 feet to a point having Coordinates of X =2,261,014.59 and Y = 349,041.00; thence East 6,226.20 feet to a point having Coordinates of X = 2,267,240.79 and Y = 349,041.00; thence South approximately 3,171 feet to the Northwest corner of State Lease No. 1730, as amended; thence along the boundary of said State Lease No. 1730, as amended, the following courses: South 48 degrees 00 minutes 00 seconds West 434.33 feet to a point; South 36 degrees 33 minutes 05 seconds West 970.22 feet to a point; South 29 degrees 11 minutes 25 seconds West 410.08 feet to a point; South 27 degrees 30 minutes 43 seconds West 216.48 feet to a point; South 21 degrees 43 minutes 22 seconds West 540.37 feet to a point; South 19 degrees 51 minutes 56 seconds West 582.67 feet to a point; South 17 degrees 11 minutes 55 seconds West 615.52 feet to a point; South 15 degrees 48 minutes 09 seconds West 220.33 feet to a point; South 12 degrees 15 minutes 53 seconds West 188.30 feet to a point; South 07 degrees 54 minutes 26 seconds West 218.07 feet to a point; South 03 degrees 34 minutes 35 seconds West 160.31 feet to a point; and South 07 degrees 58 minutes 11 seconds East 143.31 feet to a point; thence South 44 degrees 24 minutes 40 seconds West approximately 10,237 feet to a point having Coordinates of X = 2,258,176.00 and Y = 334,385.00; thence West 5,628.00 feet to a point having Coordinates of X = 2,252,548.00 and Y =334,385.00; thence North 11,886.73 feet to the point of beginning, containing approximately 87 acres, all as more particularly outlined on a plat on file in the Office of Mineral Resources, Department of Natural Resources. All bearings, distances and coordinates are based on Louisiana Coordinate System of 1927, (North or South Zone), where applicable.

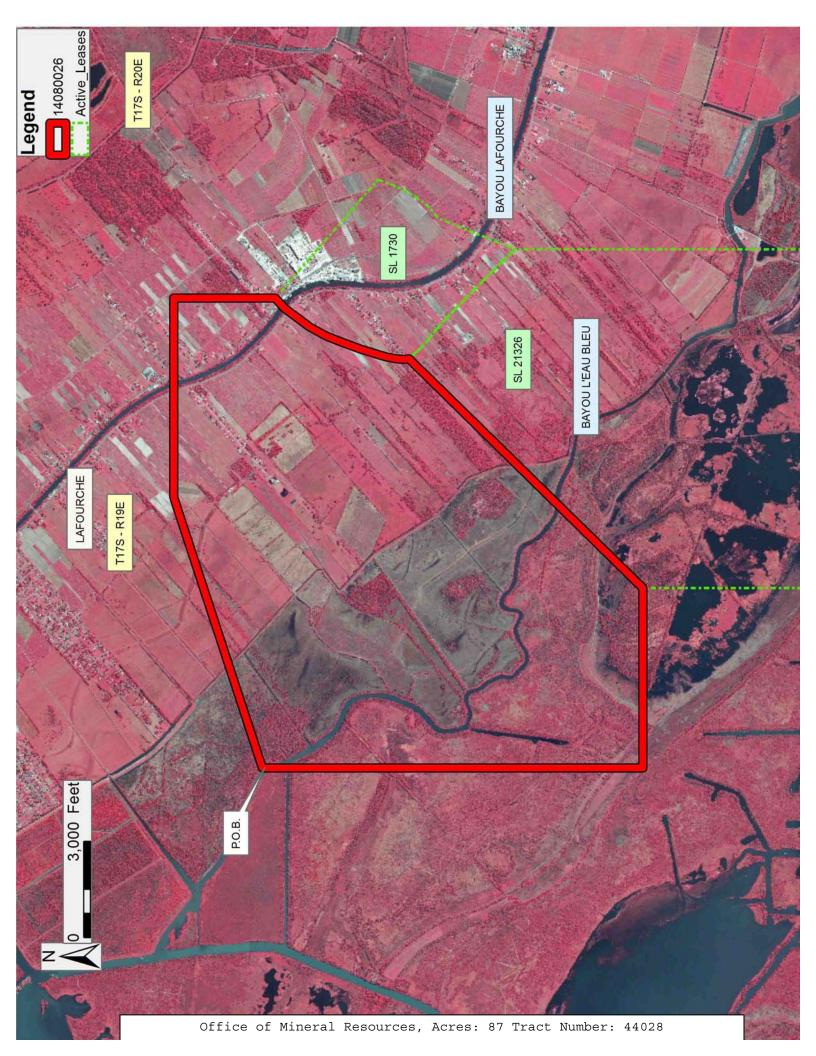
NOTE: The above description of the Tract nominated for lease has been provided and corrected, where required, exclusively by the nomination party. Any mineral lease selected from this Tract and awarded by the Louisiana State Mineral and Energy Board shall be without warranty of any kind, either express, implied, or statutory, including, but not limited to, the implied warranties of merchantability and fitness for a particular purpose. Should the mineral lease awarded by the Louisiana State Mineral and Energy Board be subsequently modified, cancelled or abrogated due to the existence of conflicting leases, operating agreements, private claims or other future obligations or conditions which may affect all or any portion of the leased Tract, it shall not relieve the Lessee of the obligation to pay any bonus due thereon to the Louisiana State Mineral and Energy Board, nor shall the Louisiana State Mineral and Energy Board be obligated to refund any consideration paid by the Lessor prior to such

modification, cancellation, or abrogation, including, but not limited to, bonuses, rentals and royalties.

NOTE: The State of Louisiana does hereby reserve, and this lease shall be subject to, the imprescriptible right of surface use in the nature of a servitude in favor of the Department of Natural Resources, including its Offices and Commissions, for the sole purpose of implementing, constructing, servicing and maintaining approved coastal zone management and/or restoration projects. Utilization of any and all rights derived under this lease by the mineral lessee, its agents, successors or assigns, shall not interfere with nor hinder the reasonable surface use by the Department of Natural Resources, its Offices or Commissions, as herein above reserved.

Applicant: UNION RESOURCES

Bidder	Cash	Price/	Rental	Oil	Gas	Other
	Payment	Acre				



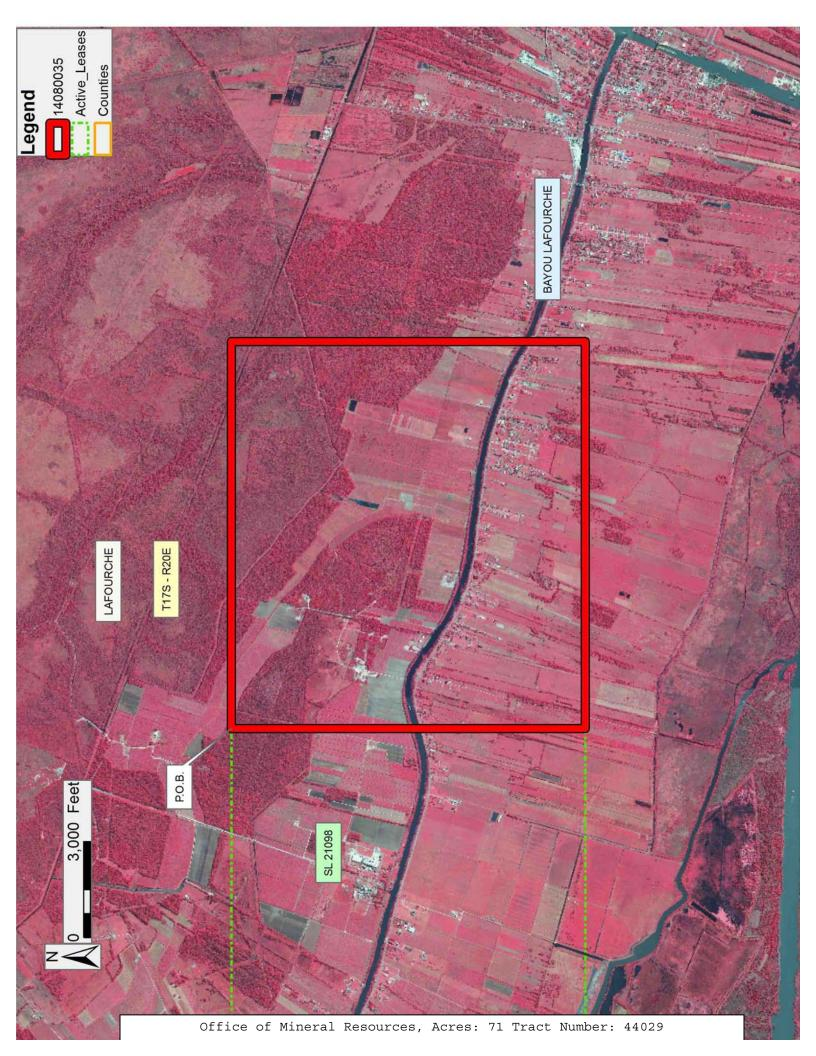
TRACT 44029 - Lafourche Parish, Louisiana

All of the lands now or formerly constituting the beds and bottoms of all water bodies of every nature and description as to which title is vested in the State of Louisiana, together with all islands arising therein and other lands formed by accretion or by reliction, where allowed by law, excepting tax adjudicated lands, and not presently under mineral lease on August 13, 2014, situated in Lafourche Parish, Louisiana, and more particularly described as follows: Beginning at the Northeast corner of State Lease No. 21098 having Coordinates of X = 2,280,029.79 and Y =342,661.85; thence East 12,105.21 feet to a point having Coordinates of X = 2,292,135.00 and Y = 342,661.85; thence South 11,052.02 feet to a point having Coordinates of X = 2,292,135.00 and Y = 331,609.83; thence West 12,105.21 feet to the Southeast corner of said State Lease No. 21098 having Coordinates of X = 2,280,029.79 and Y = 331,609.83; Thence North 11,052.02 feet along the East line of said State Lease No. 21098 to the Point of Beginning, containing approximately 71 acres, all as particularly outlined on a plat on file in the Office of Mineral Resources, Department of Natural Resources. All bearings, distances and coordinates are based on Louisiana Coordinate System of 1927, (North or South Zone), where applicable.

NOTE: The above description of the Tract nominated for lease has been provided and corrected, where required, exclusively by the nomination party. Any mineral lease selected from this Tract and awarded by the Louisiana State Mineral and Energy Board shall be without warranty of any kind, either express, implied, or statutory, including, but not limited to, the implied warranties of merchantability and fitness for a particular purpose. Should the mineral lease awarded by the Louisiana State Mineral and Energy Board be subsequently modified, cancelled or abrogated due to the existence of conflicting leases, operating agreements, private claims or other future obligations or conditions which may affect all or any portion of the leased Tract, it shall not relieve the Lessee of obligation to pay any bonus due thereon to the Louisiana State Mineral and Energy Board, nor shall the Louisiana State Mineral and Energy Board be obligated to refund any consideration paid by the Lessor prior to such modification, cancellation, or abrogation, including, but not limited to, bonuses, rentals and royalties.

Applicant: UNION RESOURCES

Bidder	Cash	Price/	Rental	Oil	Gas	Other
	Payment	Acre				



TRACT 44030 - St. Mary Parish, Louisiana

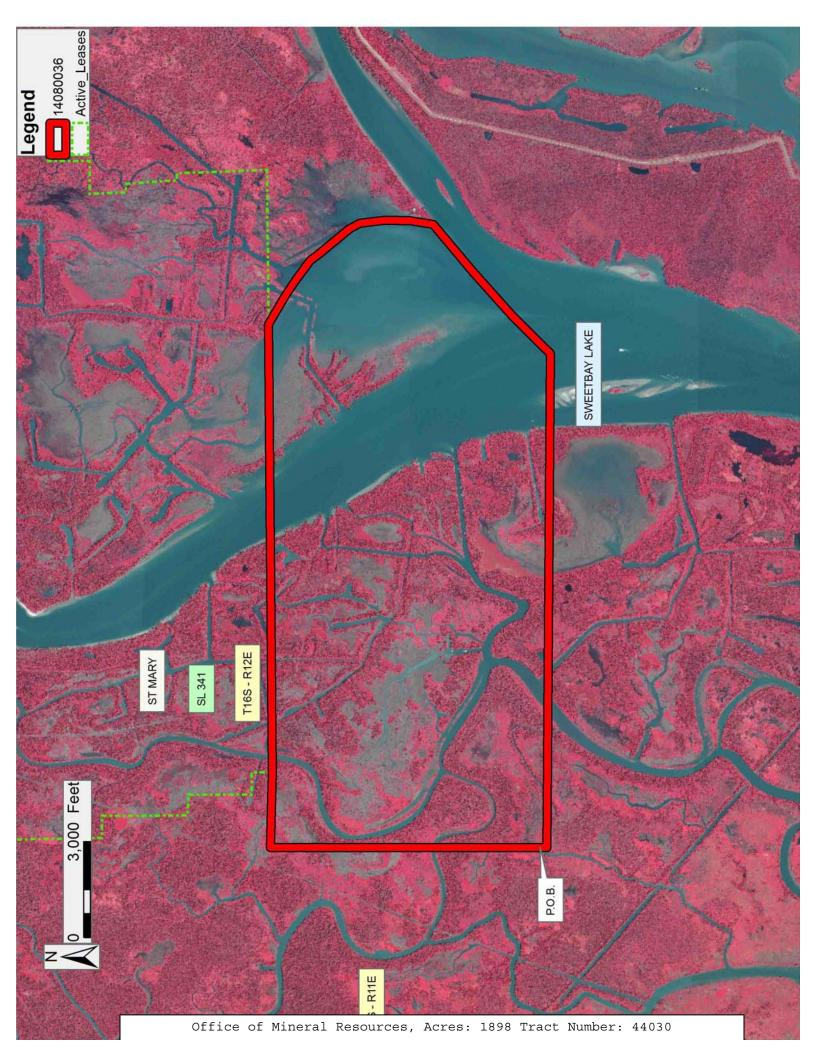
All of the lands now or formerly constituting the beds and bottoms of all water bodies of every nature and description as to which title is vested in the State of Louisiana, together with all islands arising therein and other lands formed by accretion or by reliction, where allowed by law, excepting tax adjudicated lands, and not presently under mineral lease on August 13, 2014, situated in St. Mary Parish, Louisiana, and more particularly described as follows: Beginning at a point having Coordinates of X = 2,017,406.19 and Y = 332,121.34; thence North 8,640.00 feet to a point having Coordinates of X = 2,017,406.19 and Y = 340,761.34; thence Easterly approximately 2,333 feet to the most Southerly Southwest corner of State Lease No. 341; thence Easterly along said Southern Boundary of said State Lease No. 341 to a point on the Eastern Shoreline of Sweet Bay Lake; thence Southeasterly along said shoreline of said Sweet Bay Lake to of intersection with the bank of Bayou Shaffer; Southwesterly to a point having Coordinates of X = 2,032,841.95 and Y =332,010.23; thence North 89 degrees 35 minutes 15 seconds West 15,436.16 feet to the point of beginning, containing approximately 1,898 acres, all as more particularly outlined on a plat on file in the Office of Mineral Resources, Department of Natural Resources. All bearings, distances and coordinates are based on Louisiana Coordinate System of 1927, (North or South Zone), where applicable.

NOTE: The above description of the Tract nominated for lease has been provided and corrected, where required, exclusively by the nomination party. Any mineral lease selected from this Tract and awarded by the Louisiana State Mineral and Energy Board shall be without warranty of any kind, either express, implied, or statutory, including, but not limited to, the implied warranties of merchantability and fitness for a particular purpose. Should the mineral lease awarded by the Louisiana State Mineral and Energy Board be subsequently modified, cancelled or abrogated due to the existence of conflicting leases, operating agreements, private claims or other future obligations or conditions which may affect all or any portion of the leased Tract, it shall not relieve the Lessee of the obligation to pay any bonus due thereon to the Louisiana State Mineral and Energy Board, nor shall the Louisiana State Mineral and Energy Board be obligated to refund any consideration paid by the Lessor prior to such modification, cancellation, or abrogation, including, but not limited to, bonuses, rentals and royalties.

Department of Natural Resources, its Offices or Commissions, as herein above reserved.

Applicant: THEOPHILUS OIL, GAS & LAND SERVICES, LLC

Bidder	Cash	Price/	Rental	Oil	Gas	Other
	Payment	Acre				



TRACT 44031 - Plaquemines Parish, Louisiana

All of the lands now or formerly constituting the beds and bottoms of all water bodies of every nature and description as to which title is vested in the State of Louisiana, together with all islands arising therein and other lands formed by accretion or by reliction, where allowed by law, excepting tax adjudicated lands, and not presently under mineral lease on August 13, 2014, situated in Plaguemines Parish, Louisiana, and more particularly described as follows: Beginning at a point having Coordinates of X = 2,564,363.83 and Y = 307,600.00; thence South 13,214.51 feet to a point on the North line of State Lease No. 21380 having Coordinates of X = 2,564,363.83 and Y = 294,385.49; thence West 7,115.24 feet along the North line of said State Lease No. 21380 to its Northwest corner having Coordinates of X = 2,557,248.59 and Y = 294,385.49; thence West 3,480.00 feet to a point having Coordinates of X = 2,553,768.59 and Y = 294,385.49; thence North 13,214.51 feet to a point having Coordinates of X = 2,553,768.59 and Y = 307,600.00; thence East 10,595.24 feet to the Point of Beginning, LESS AND EXCEPT any right, title, and interest in lands owned by and not under lease from the State of Louisiana, on behalf of the Plaquemines Parish School Board, situated in Section 16, Township 18 South, Range 16 East, Plaquemines Parish, Louisiana, contained within the above described tract, containing approximately 2,422 acres, all as more particularly outlined on a plat on file in the Office of Mineral Resources, Department of Natural Resources. All bearings, distances and coordinates are based on Louisiana Coordinate System of 1927, (North or South Zone), where applicable.

NOTE: The above description of the Tract nominated for lease has been provided and corrected, where required, exclusively by the nomination party. Any mineral lease selected from this Tract and awarded by the Louisiana State Mineral and Energy Board shall be without warranty of any kind, either express, implied, or statutory, including, but not limited to, the implied warranties of merchantability and fitness for a particular purpose. Should the mineral lease awarded by the Louisiana State Mineral and Energy Board be subsequently modified, cancelled or abrogated due to the existence of conflicting leases, operating agreements, private claims or other future obligations or conditions which may affect all or any portion of the leased Tract, it shall not relieve the Lessee of the obligation to pay any bonus due thereon to the Louisiana State Mineral and Energy Board, nor shall the Louisiana State Mineral and Energy Board be obligated to refund any consideration paid by the Lessor prior to such modification, cancellation, or abrogation, including, but not limited to, bonuses, rentals and royalties.

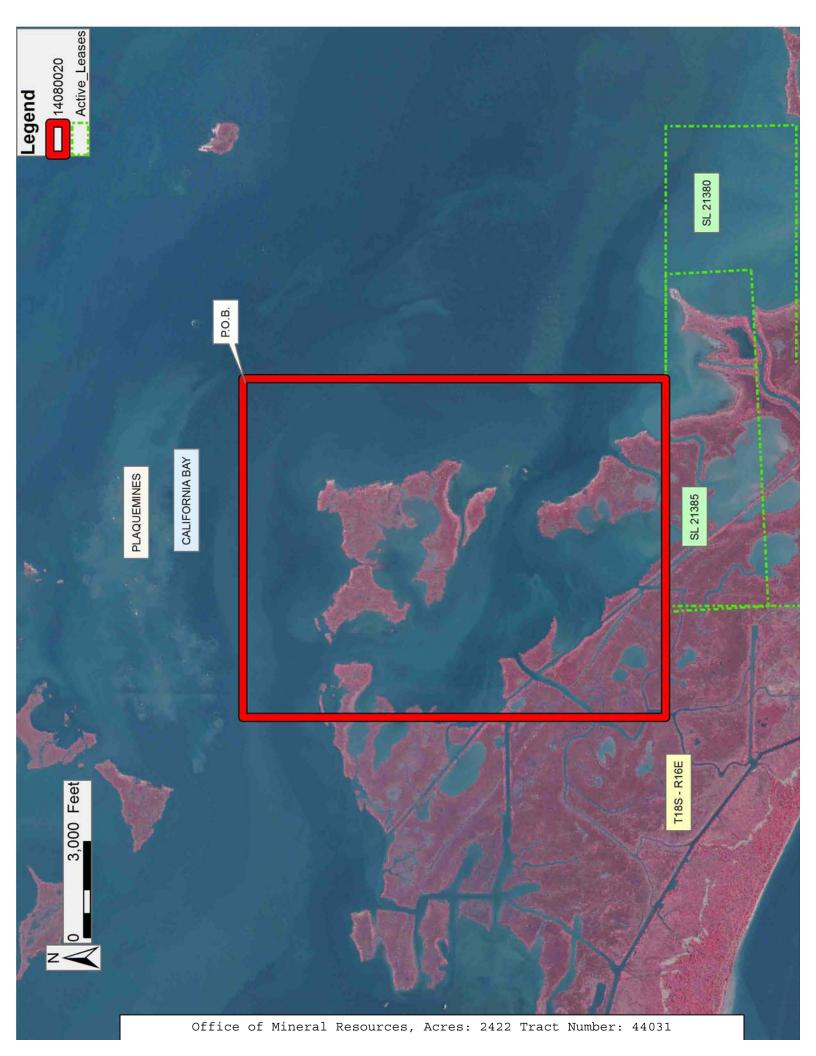
NOTE: The State of Louisiana does hereby reserve, and this lease shall be subject to, the imprescriptible right of surface use in the nature of a servitude in favor of the Department of Natural Resources, including its Offices and Commissions, for the sole purpose of implementing, constructing, servicing and maintaining approved coastal zone management and/or restoration projects. Utilization of any and all rights derived

under this lease by the mineral lessee, its agents, successors or assigns, shall not interfere with nor hinder the reasonable surface use by the Department of Natural Resources, its Offices or Commissions, as herein above reserved.

NOTE: This tract is located in an area designated by the Louisiana Legislature or the Wildlife and Fisheries Commission as a Public Oyster Seed Ground, Reservation, or area of Calcasieu or Sabine Lake. Proposed projects occurring in these areas will be evaluated on a case by case basis by Louisiana Department of Wildlife & Fisheries. Modifications to proposed project features including, but not limited to, access routes, well sites, flowlines, and appurtenant structures maybe required by the Louisiana Department of Wildlife and Fisheries. In addition, compensatory mitigation will be required to offset unavoidable habitat impacts.

Applicant: SPILLWAY ENERGY PARTNERS

Bidder	Cash		Rental	Oil	Gas	Other
	Payment	Acre				



TRACT 44032 - Plaquemines Parish, Louisiana

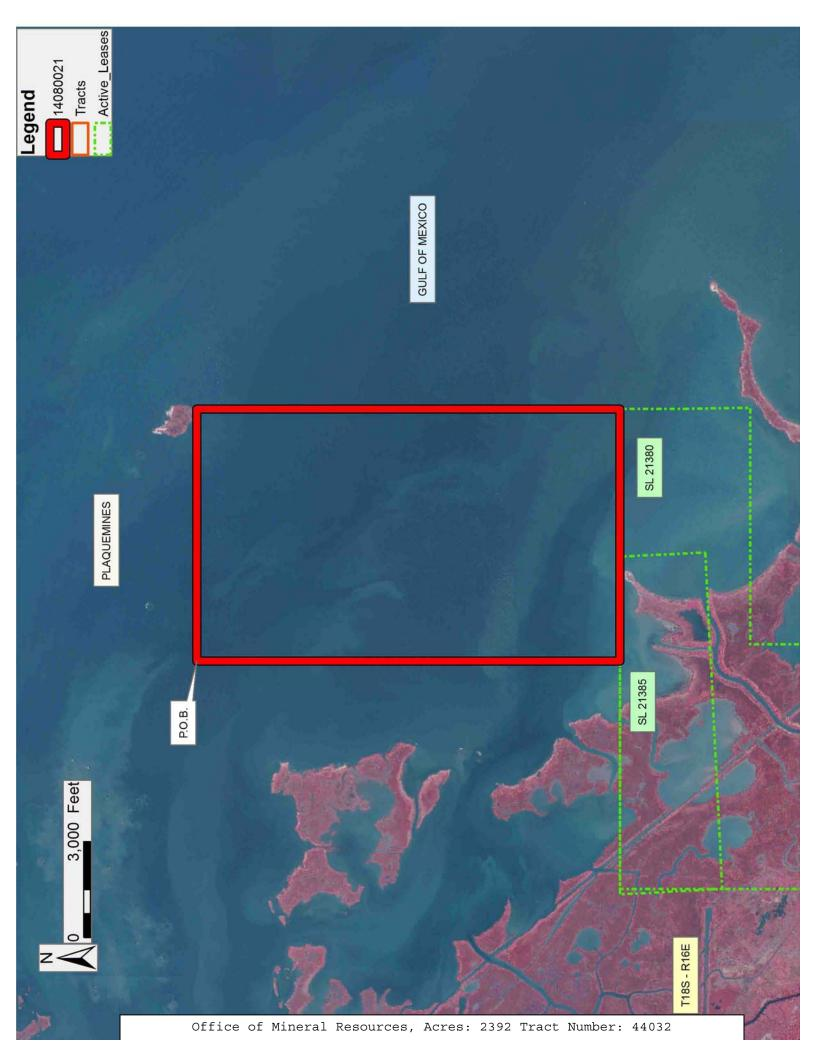
All of the lands now or formerly constituting the beds and bottoms of all water bodies of every nature and description as to which title is vested in the State of Louisiana, together with all islands arising therein and other lands formed by accretion or by reliction, where allowed by law, excepting tax adjudicated lands, and not presently under mineral lease on August 13, 2014, situated in Plaguemines Parish, Louisiana, and more particularly described as follows: Beginning at a point having Coordinates of X = 2,564,363.83 and Y = 307,600.00; thence East 7,884.76 feet to a point having Coordinates of X = 2,572,248.59 and Y = 307,600.00; thence South 13,214.51 feet to the Northeast corner of State Lease No. 21380 having Coordinates of X = 2,572,248.59 and Y = 294,385.49; thence West 7,884.76 feet along the North line of said State Lease No. 21380 to a point having Coordinates of X = 2,564,363.83 and Y = 294,385.49; thence North 13,214.51 feet to the Point of Beginning, containing approximately 2,392 acres, all as more particularly outlined on a plat on file in the Office of Mineral Resources, Department of Natural Resources. bearings, distances and coordinates are based on Louisiana Coordinate System of 1927, (North or South Zone), where applicable.

NOTE: The above description of the Tract nominated for lease has been provided and corrected, where required, exclusively by the nomination party. Any mineral lease selected from this Tract and awarded by the Louisiana State Mineral and Energy Board shall be without warranty of any kind, either express, implied, or statutory, including, but not limited to, the implied warranties of merchantability and fitness for a particular purpose. Should the mineral lease awarded by the Louisiana State Mineral and Energy Board be subsequently modified, cancelled or abrogated due to the existence of conflicting leases, operating agreements, private claims or other future obligations or conditions which may affect all or any portion of the leased Tract, it shall not relieve the Lessee of the obligation to pay any bonus due thereon to the Louisiana State Mineral and Energy Board, nor shall the Louisiana State Mineral and Energy Board be obligated to refund any consideration paid by the Lessor prior to such modification, cancellation, or abrogation, including, but not limited to, bonuses, rentals and royalties.

NOTE: This tract is located in an area designated by the Louisiana Legislature or the Wildlife and Fisheries Commission as a Public Oyster Seed Ground, Reservation, or area of Calcasieu or Sabine Lake. Proposed projects occurring in these areas will be evaluated on a case by case basis by Louisiana Department of Wildlife & Fisheries. Modifications to proposed project features including, but not limited to, access routes, well sites, flowlines, and appurtenant structures maybe required by the Louisiana Department of Wildlife and Fisheries. In addition, compensatory mitigation will be required to offset unavoidable habitat impacts.

Applicant: SPILLWAY ENERGY PARTNERS

Bidder	Cash	Price/	Rental	Oil	Gas	Other
	Payment	Acre				



TRACT 44033 - Plaquemines Parish, Louisiana

All of the lands now or formerly constituting the beds and bottoms of all water bodies of every nature and description as to which title is vested in the State of Louisiana, together with all islands arising therein and other lands formed by accretion or by reliction, where allowed by law, excepting tax adjudicated lands, and not presently under mineral lease on August 13, 2014, situated in Plaguemines Parish, Louisiana, and more particularly described as follows: Beginning at a point having Coordinates of X = 2,553,768.59 and Y = 302,754.76; thence South 8,369.27 feet to a point having Coordinates of X = 2,553,768.59 and Y = 294,385.49; thence East 3,480.00 feet to the Northwest corner of State Lease No. 21380 having Coordinates of X = 2,557,248.59 and Y = 294,385.49; thence South 7,500.00 feet along the West line of said State Lease No. 21380 to its Southwest corner, said corner also being the Northwest corner of State Lease No. 21381, having Coordinates of X = 2,557,248.59 and Y = 286,885.49; thence South 2,610.73 feet along the West line of said State Lease No. 21381 to its Southwest corner having Coordinates of X = 2,557,248.59 and Y =284,274.76; thence West 18,480.00 feet to a point having Coordinates of X = 2,538,768.59 and Y = 284,274.76; thence North approximately 8,710 feet to a point on the Southern boundary of State Lease No. 1794, as amended; thence along the boundary of said State Lease No. 1794, as amended, the following courses: Southeasterly, Northeasterly, Northwesterly, Westerly, and Northerly to a point of intersection with an East-West line having a Coordinate of Y = 302,754.76; thence East approximately 3,465 feet to the point of beginning, LESS AND EXCEPT any portion of State Lease No. 1794, as amended, that may lie within the above described tract, also LESS AND EXCEPT any right, title, and interest in lands owned by and not under lease from the State of Louisiana, on behalf of the Plaquemines Parish School Board, situated in Section 16, Township 18 South, Range 16 East, Plaquemines Parish, Louisiana, contained within the above described tract, containing approximately 1,166 acres, all as more particularly outlined on a plat on file in the Office of Mineral Resources, Department of Natural Resources. All bearings, distances and coordinates are based on Louisiana Coordinate System of 1927, (North or South Zone), where applicable.

NOTE: The above description of the Tract nominated for lease has been provided and corrected, where required, exclusively by the nomination party. Any mineral lease selected from this Tract and awarded by the Louisiana State Mineral and Energy Board shall be without warranty of any kind, either express, implied, or statutory, including, but not limited to, the implied warranties of merchantability and fitness for a particular purpose. Should the mineral lease awarded by the Louisiana State Mineral and Energy Board be subsequently modified, cancelled or abrogated due to the existence of conflicting leases, operating agreements, private claims or other future obligations or conditions which may affect all or any portion of the leased Tract, it shall not relieve the Lessee of the obligation to pay any bonus due thereon to the Louisiana State Mineral and Energy Board, nor shall the Louisiana State Mineral and Energy Board be obligated to refund any consideration paid by the Lessor prior to such

modification, cancellation, or abrogation, including, but not limited to, bonuses, rentals and royalties.

NOTE: The State of Louisiana does hereby reserve, and this lease shall be subject to, the imprescriptible right of surface use in the nature of a servitude in favor of the Department of Natural Resources, including its Offices and Commissions, for the sole purpose of implementing, constructing, servicing and maintaining approved coastal zone management and/or restoration projects. Utilization of any and all rights derived under this lease by the mineral lessee, its agents, successors or assigns, shall not interfere with nor hinder the reasonable surface use by the Department of Natural Resources, its Offices or Commissions, as herein above reserved.

Applicant: SPILLWAY ENERGY PARTNERS

Bidder	Cash	Price/	Rental	Oil	Gas	Other
	Payment	Acre				

