# TRACT 44034 - Plaquemines Parish, Louisiana

All of the lands now or formerly constituting the beds and bottoms of all water bodies of every nature and description as to which title is vested in the State of Louisiana, together with all islands arising therein and other lands formed by accretion or by reliction, where allowed by law, excepting tax adjudicated lands, and not presently under mineral lease on August 13, 2014, situated in Plaguemines Parish, Louisiana, and more particularly described as follows: Beginning at the Southeast corner of State Lease No. 21381 having Coordinates of X = 2,561,248.59 and Y =284,274.76; thence North 2,610.73 feet along the East line of said State Lease No. 21381 to its Northeast corner, said corner also being a point on the Southern boundary of State Lease No. 21380, having Coordinates of X = 2,561,248.59 and Y = 286,885.49; thence along the boundary of said State Lease No. 21380 the following courses: East 3,633.67 feet to a point having Coordinates of X = 2,564,882.26 and Y = 286,885.49; North 3,429.27 feet to appoint having Coordinates of X = 2,564,882.26 and Y = 290,314.76; East 7,400.00 feet to a point having Coordinates of X = 2,572,282.26 and Y= 290,314.76, and Northerly approximately 898 feet to a point on the Western boundary of State Lease No. 195, as amended; thence along the boundary of said State Lease No. 195, as amended, the following courses: Southeasterly, Northeasterly, Southeasterly, Northeasterly, Southeasterly, Southwesterly, Northwesterly, Southwesterly, Southeasterly, Southwesterly to an East West line having a Coordinate of Y = 284,274.76; thence West approximately 12,394 feet to the point of beginning, LESS AND EXCEPT any portion of State Lease No. 195, as amended, that may lie within the above described tract, containing approximately 1,031 acres, all as more particularly outlined on a plat on file in the Office of Mineral Resources, Department of Natural Resources. All bearings, distances and coordinates are based on Louisiana Coordinate System of 1927, (North or South Zone), where applicable.

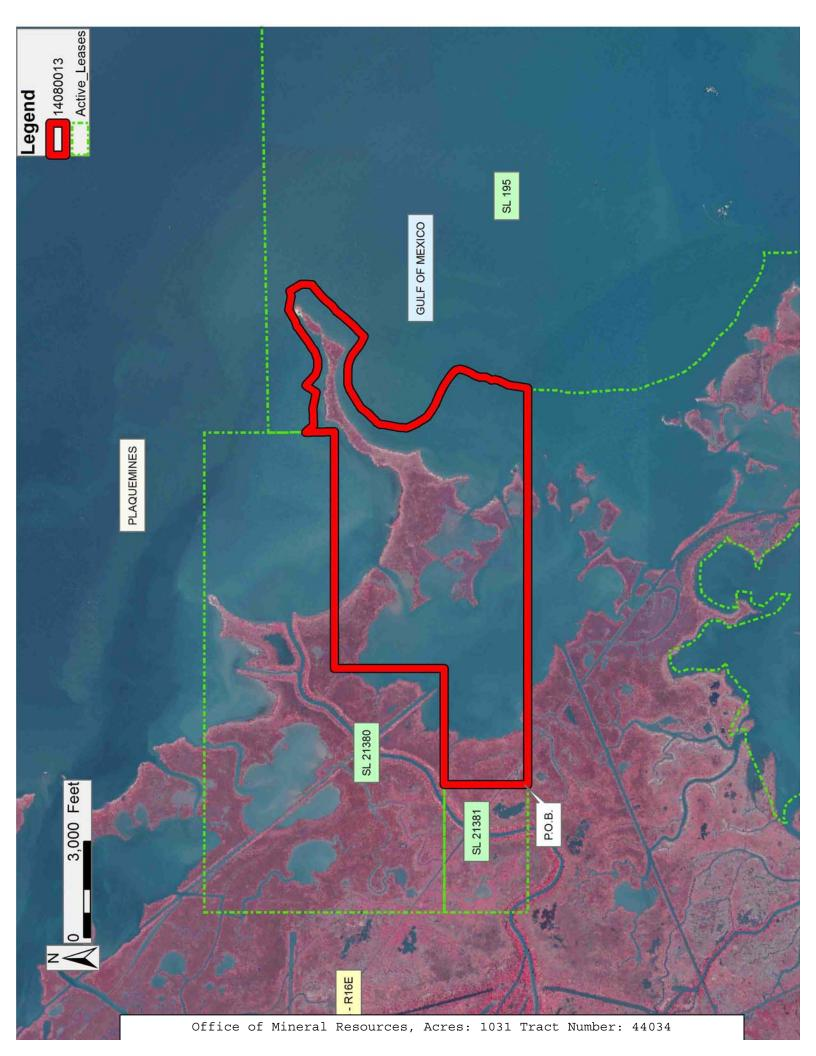
NOTE: The above description of the Tract nominated for lease has been provided and corrected, where required, exclusively by the nomination party. Any mineral lease selected from this Tract and awarded by the Louisiana State Mineral and Energy Board shall be without warranty of any kind, either express, implied, or statutory, including, but not limited to, the implied warranties of merchantability and fitness for a particular purpose. Should the mineral lease awarded by the Louisiana State Mineral and Energy Board be subsequently modified, cancelled or abrogated due to the existence of conflicting leases, operating agreements, private claims or other future obligations or conditions which may affect all or any portion of the leased Tract, it shall not relieve the Lessee of obligation to pay any bonus due thereon to the Louisiana State Mineral and Energy Board, nor shall the Louisiana State Mineral and Energy Board be obligated to refund any consideration paid by the Lessor prior to such modification, cancellation, or abrogation, including, but not limited to, bonuses, rentals and royalties.

NOTE: The State of Louisiana does hereby reserve, and this lease shall be subject to, the imprescriptible right of surface use in the nature of a servitude in favor of the Department of Natural Resources, including its Offices and Commissions, for the sole purpose of implementing, constructing, servicing and maintaining approved coastal zone management and/or restoration projects. Utilization of any and all rights derived under this lease by the mineral lessee, its agents, successors or assigns, shall not interfere with nor hinder the reasonable surface use by the Department of Natural Resources, its Offices or Commissions, as herein above reserved.

NOTE: This tract is located in an area designated by the Louisiana Legislature or the Wildlife and Fisheries Commission as a Public Oyster Seed Ground, Reservation, or area of Calcasieu or Sabine Lake. Proposed projects occurring in these areas will be evaluated on a case by case basis by Louisiana Department of Wildlife & Fisheries. Modifications to proposed project features including, but not limited to, access routes, well sites, flowlines, and appurtenant structures maybe required by the Louisiana Department of Wildlife and Fisheries. In addition, compensatory mitigation will be required to offset unavoidable habitat impacts.

Applicant: SPILLWAY ENERGY PARTNERS

Bidder	Cash Payment	Price/ Acre	Rental	Oil	Gas	Other
	Payment	ACIE				



# TRACT 44035 - Plaquemines Parish, Louisiana

All of the lands now or formerly constituting the beds and bottoms of all water bodies of every nature and description as to which title is vested in the State of Louisiana, together with all islands arising therein and other lands formed by accretion or by reliction, where allowed by law, excepting tax adjudicated lands, and not presently under mineral lease on August 13, 2014, situated in Plaguemines Parish, Louisiana, and more particularly described as follows: Beginning at a point on the South line of State Lease No. 21381 having Coordinates of X = 2,559,398.73 and Y = 284,274.76; thence South 14,355.08 feet to a point having Coordinates of X = 2,559,398.73 and Y = 269,919.68; thence West 18,480.00 feet to a point having Coordinates of X = 2,540,918.73 and Y = 269,919.68; thence North 14,355.08 feet to a point having Coordinates of X = 2,540,918.73 and Y =284,274.76; thence East 16,329.86 feet to the Southwest corner of said State Lease No. 21381 having Coordinates of X = 2,557,248.59 and Y =284,274.76; thence East 2,150.14 feet along the South line of said State Lease No. 21381 to the Point of Beginning, LESS AND EXCEPT any right, title, and interest in lands owned by and not under lease from the State of Louisiana, on behalf of the Plaquemines Parish School Board, situated in Section 16, Township 19 South, Range 16 East, Plaquemines Parish, contained within the above described tract approximately 1,401 acres, all as more particularly outlined on a plat on file in the Office of Mineral Resources, Department of Natural Resources. All bearings, distances and coordinates are based on Louisiana Coordinate System of 1927, (North or South Zone), where applicable.

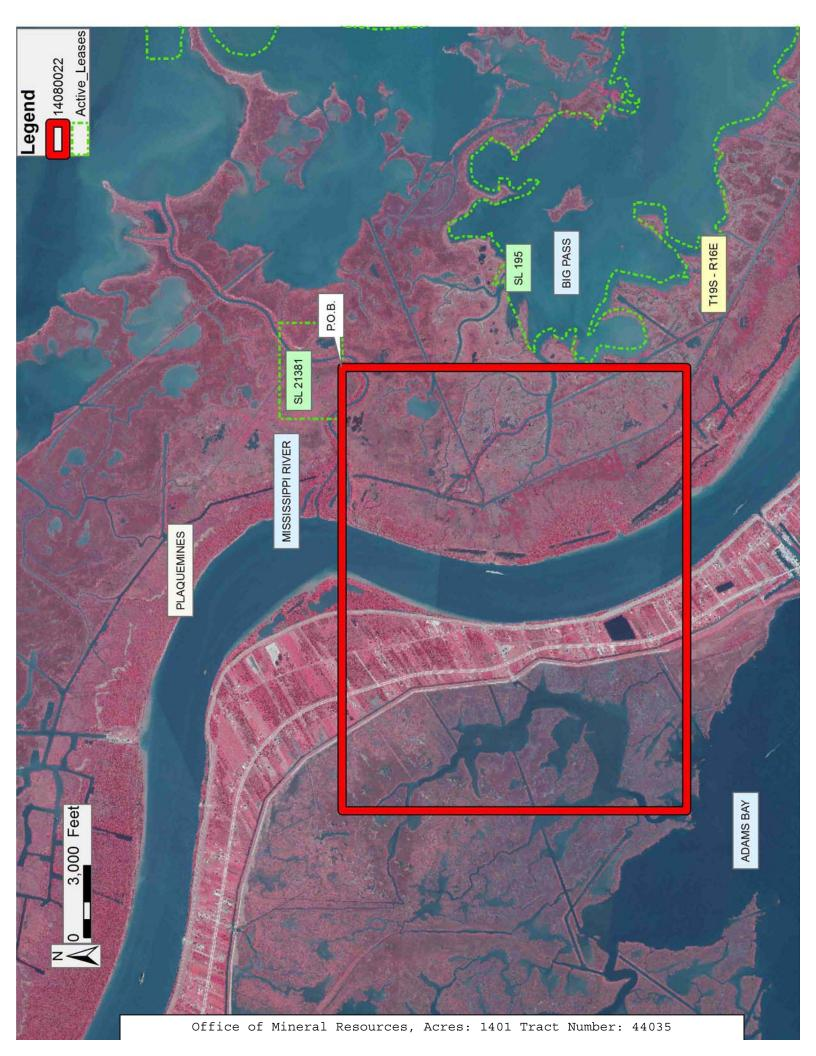
NOTE: The above description of the Tract nominated for lease has been provided and corrected, where required, exclusively by the nomination party. Any mineral lease selected from this Tract and awarded by the Louisiana State Mineral and Energy Board shall be without warranty of any kind, either express, implied, or statutory, including, but not limited to, the implied warranties of merchantability and fitness for a particular purpose. Should the mineral lease awarded by the Louisiana State Mineral and Energy Board be subsequently modified, cancelled or abrogated due to the existence of conflicting leases, operating agreements, private claims or other future obligations or conditions which may affect all or any portion of the leased Tract, it shall not relieve the Lessee of the obligation to pay any bonus due thereon to the Louisiana State Mineral and Energy Board, nor shall the Louisiana State Mineral and Energy Board be obligated to refund any consideration paid by the Lessor prior to such modification, cancellation, or abrogation, including, but not limited to, bonuses, rentals and royalties.

NOTE: The State of Louisiana does hereby reserve, and this lease shall be subject to, the imprescriptible right of surface use in the nature of a servitude in favor of the Department of Natural Resources, including its Offices and Commissions, for the sole purpose of implementing, constructing, servicing and maintaining approved coastal zone management and/or restoration projects. Utilization of any and all rights derived

under this lease by the mineral lessee, its agents, successors or assigns, shall not interfere with nor hinder the reasonable surface use by the Department of Natural Resources, its Offices or Commissions, as herein above reserved.

Applicant: SPILLWAY ENERGY PARTNERS

Bidder	Cash	Price/	Rental	Oil	Gas	Other
	Payment	Acre				



# TRACT 44036 - Plaquemines Parish, Louisiana

All of the lands now or formerly constituting the beds and bottoms of all water bodies of every nature and description as to which title is vested in the State of Louisiana, together with all islands arising therein and other lands formed by accretion or by reliction, where allowed by law, excepting tax adjudicated lands, and not presently under mineral lease on August 13, 2014, situated in Plaguemines Parish, Louisiana, and more particularly described as follows: Beginning at a point on the South line of State Lease No. 21381 having Coordinates of X = 2,559,398.73 and Y = 284,274.76; thence East 1,849.86 feet along the South line of said Sate Lease No 21381 to its Southeast corner having Coordinates of 2,561,248.59 and Y = 284,274.76; thence East approximately 12,394 feet to a point on the Western boundary of said State Lease No. 195, as amended; thence along the boundary of said State Lease No. 195, as amended, the following courses: Southwesterly, Southeasterly, Southerly, Southwesterly, Northwesterly, Southwesterly, Northwesterly, Southwesterly, Northwesterly, Southwesterly, Northeasterly, Northwesterly, Southeasterly, Southwesterly to an East West line having a Coordinate of Y = 269,919.68; thence West approximately 3,773 feet to a point having Coordinates of X =2,559,398.73 and Y = 269,919.68; thence North 14,355.08 feet to the point of beginning, LESS AND EXCEPT any portion of State Lease No. 195, amended, that may lie within the above described tract, also LESS AND EXCEPT any right, title, and interest in lands owned by and not under lease from the State of Louisiana, on behalf of the Plaquemines Parish School Board, situated in Section 16, Township 19 South, Range 16 East, Plaquemines Parish, Louisiana, contained within the above described tract, containing approximately 1,838 acres, all as more particularly outlined on a plat on file in the Office of Mineral Resources, Department of Natural Resources. All bearings, distances and coordinates are based on Louisiana Coordinate System of 1927, (North or South Zone), where applicable.

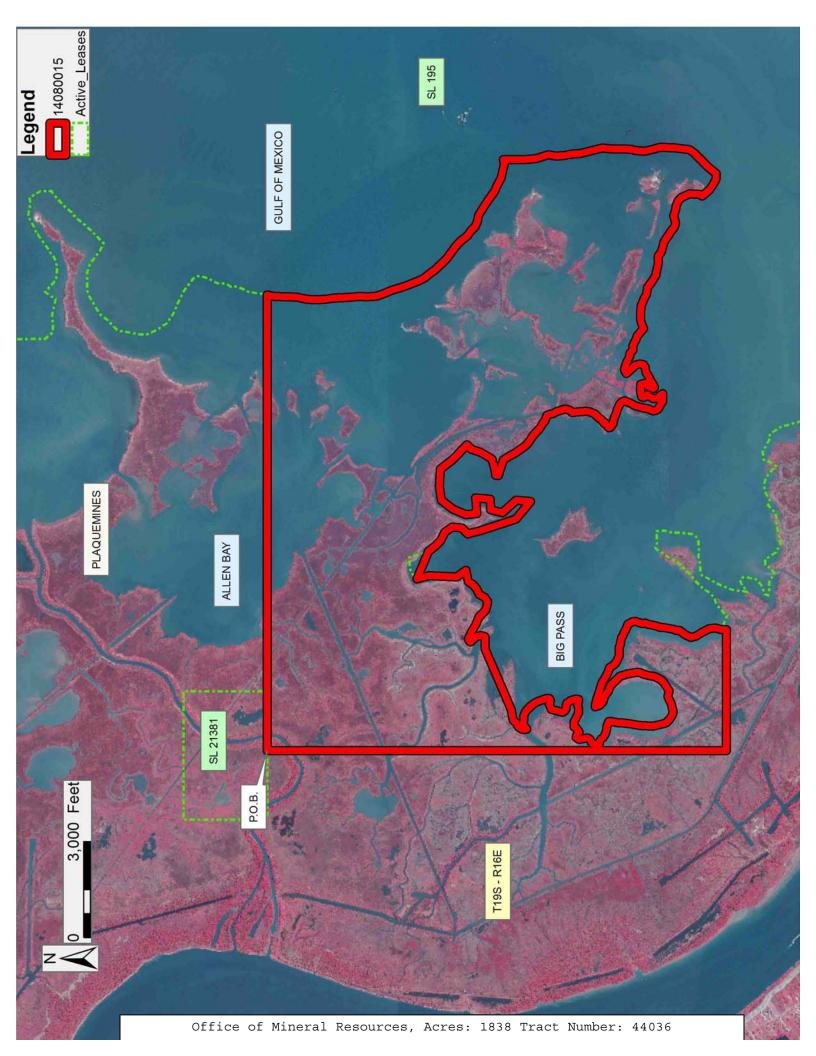
NOTE: The above description of the Tract nominated for lease has been provided and corrected, where required, exclusively by the nomination party. Any mineral lease selected from this Tract and awarded by the Louisiana State Mineral and Energy Board shall be without warranty of any kind, either express, implied, or statutory, including, but not limited to, the implied warranties of merchantability and fitness for a particular purpose. Should the mineral lease awarded by the Louisiana State Mineral and Energy Board be subsequently modified, cancelled or abrogated due to the existence of conflicting leases, operating agreements, private claims or other future obligations or conditions which may affect all or any portion of the leased Tract, it shall not relieve the Lessee of obligation to pay any bonus due thereon to the Louisiana State Mineral and Energy Board, nor shall the Louisiana State Mineral and Energy Board be obligated to refund any consideration paid by the Lessor prior to such modification, cancellation, or abrogation, including, but not limited to, bonuses, rentals and royalties.

NOTE: The State of Louisiana does hereby reserve, and this lease shall be subject to, the imprescriptible right of surface use in the nature of a servitude in favor of the Department of Natural Resources, including its Offices and Commissions, for the sole purpose of implementing, constructing, servicing and maintaining approved coastal zone management and/or restoration projects. Utilization of any and all rights derived under this lease by the mineral lessee, its agents, successors or assigns, shall not interfere with nor hinder the reasonable surface use by the Department of Natural Resources, its Offices or Commissions, as herein above reserved.

NOTE: This tract is located in an area designated by the Louisiana Legislature or the Wildlife and Fisheries Commission as a Public Oyster Seed Ground, Reservation, or area of Calcasieu or Sabine Lake. Proposed projects occurring in these areas will be evaluated on a case by case basis by Louisiana Department of Wildlife & Fisheries. Modifications to proposed project features including, but not limited to, access routes, well sites, flowlines, and appurtenant structures maybe required by the Louisiana Department of Wildlife and Fisheries. In addition, compensatory mitigation will be required to offset unavoidable habitat impacts.

Applicant: SPILLWAY ENERGY PARTNERS

Cash	Price/	Rental	Oil	Gas	Other
Payment	Acre				



# TRACT 44037 - Plaquemines Parish, Louisiana

All of the lands now or formerly constituting the beds and bottoms of all water bodies of every nature and description as to which title is vested in the State of Louisiana, together with all islands arising therein and other lands formed by accretion or by reliction, where allowed by law, excepting tax adjudicated lands, and not presently under mineral lease on August 13, 2014, situated in Plaguemines Parish, Louisiana, and more particularly described as follows: Beginning at a point having Coordinates of X = 2,562,999.00 and Y = 253,656.82, said point being the northwest corner of State of Louisiana State Lease No. 21133; Thence South 956.82 feet on and along the western boundary of said State of Louisiana State Lease No. 21133 to a point having Coordinates of X = 2,562,999.00 and Y =252,700.00, said point being the southwest corner of said State of Louisiana State Lease No. 21133, said point also being the northwest corner of State of Louisiana State Lease No. 21071; Thence on and along the western boundary of said State of Louisiana State Lease No. 21071 the following courses and distances, to wit: South 3,978.00 feet to a point having Coordinates of X = 2,562,999.00 and Y = 248,722.00; East 1,265.00 feet to a point having Coordinates of X = 2,564,264.00 and Y = 248,722.00; South 1,358.00 feet to a point having Coordinates of X = 2,564,264.00 and Y = 247,364.00; South 63 degrees 58 minutes 21 seconds East 1,620.33 feet to a point having Coordinates of X = 2,565,720.00 and Y = 246,653.00; and South 827 feet, more or less, to a point on a western boundary of State of Louisiana State Lease No. 192, as amended; Thence Southerly 2,981 feet, more or less, on and along said western boundary of said State of Louisiana State Lease No. 192, as amended, to a point on a northern boundary of State of Louisiana State Lease No. 3212; Thence South 88 degrees 20 minutes 06 seconds West 4,294 feet, more or less, on and along said northern boundary of said State of Louisiana State Lease No. 3212, to a point being the northwest corner of State of Louisiana State Lease No. Thence Northerly 2,000 feet, more or less, to a point having Coordinates of X = 2,560,605.29 and Y = 243,887.48; Thence West 11,127.65 feet to a point having Coordinates of X = 2,549,477.64 and Y = 243,887.48; Thence North 9,769.34 feet to a point having Coordinates of 2,549,477.64 and Y = 253,656.82; Thence East 13,521.36 feet to the Point 2,441 containing approximately acres, all particularly outlined on a plat on file in the Office of Mineral Resources, Department of Natural Resources. All bearings, distances and coordinates are based on Louisiana Coordinate System of 1927, (North or South Zone), where applicable.

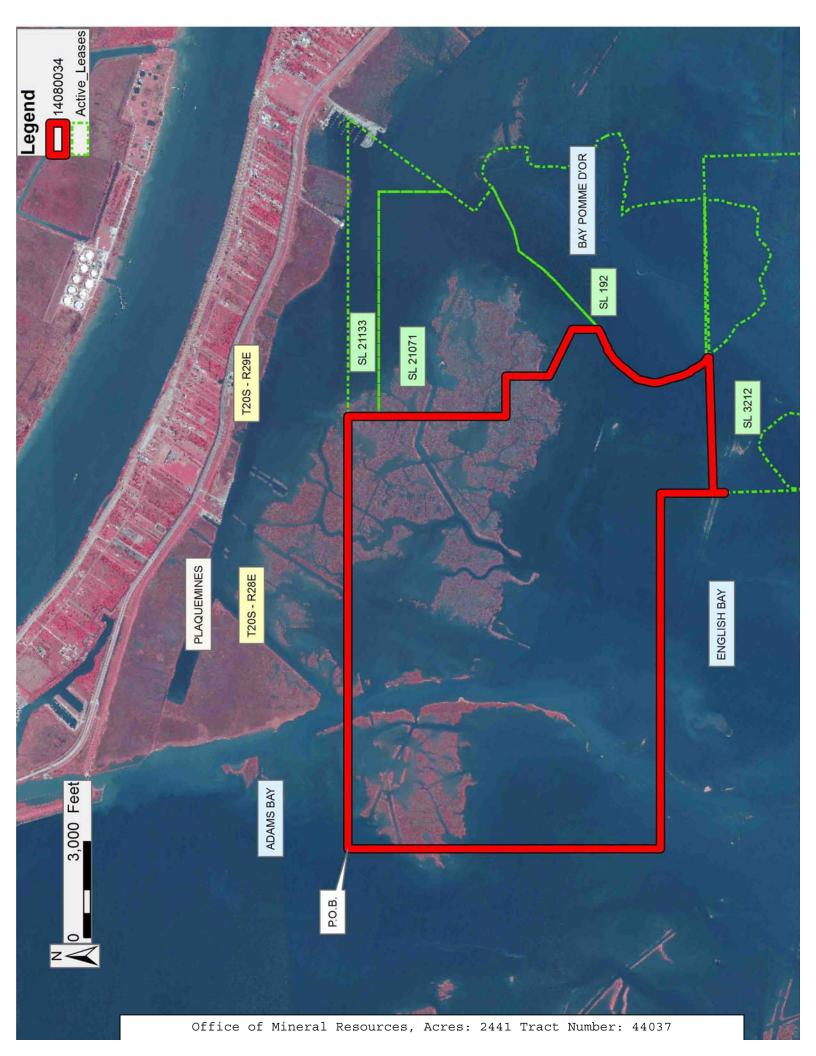
NOTE: The above description of the Tract nominated for lease has been provided and corrected, where required, exclusively by the nomination party. Any mineral lease selected from this Tract and awarded by the Louisiana State Mineral and Energy Board shall be without warranty of any kind, either express, implied, or statutory, including, but not limited to, the implied warranties of merchantability and fitness for a particular purpose. Should the mineral lease awarded by the Louisiana State Mineral and Energy Board be subsequently modified, cancelled or abrogated due to

the existence of conflicting leases, operating agreements, private claims or other future obligations or conditions which may affect all or any portion of the leased Tract, it shall not relieve the Lessee of the obligation to pay any bonus due thereon to the Louisiana State Mineral and Energy Board, nor shall the Louisiana State Mineral and Energy Board be obligated to refund any consideration paid by the Lessor prior to such modification, cancellation, or abrogation, including, but not limited to, bonuses, rentals and royalties.

NOTE: The State of Louisiana does hereby reserve, and this lease shall be subject to, the imprescriptible right of surface use in the nature of a servitude in favor of the Department of Natural Resources, including its Offices and Commissions, for the sole purpose of implementing, constructing, servicing and maintaining approved coastal zone management and/or restoration projects. Utilization of any and all rights derived under this lease by the mineral lessee, its agents, successors or assigns, shall not interfere with nor hinder the reasonable surface use by the Department of Natural Resources, its Offices or Commissions, as herein above reserved.

Applicant: ROBERT A. SCHROEDER, INC.

Bidder	Cash	Price/	Rental	Oil	Gas	Other
	Payment	Acre				



## TRACT 44038 - Terrebonne Parish, Louisiana

All of the lands now or formerly constituting the beds and bottoms of all water bodies of every nature and description as to which title is vested in the State of Louisiana, together with all islands arising therein and other lands formed by accretion or by reliction, where allowed by law, excepting tax adjudicated lands, and not presently under mineral lease on August 13, 2014, situated in Terrebonne Parish, Louisiana, and more particularly described as follows: Beginning at a point having Coordinates of X = 2,275,075.04 and Y = 148,705.57, said point being the Northeast corner of Tract Alc of State of Louisiana State Lease No.188; thence West 1,221.34 feet along the North line of said Tract A1c of State Lease No. 188 to a point having Coordinates of X = 2,273,853.70 and Y = 148,705.57, said point being the Northwest corner of said Tract Alc of State Lease No. 188, said point also being on an Eastern boundary of State Lease No. 301, as amended; thence along the boundaries of said State Lease No. 301, as amended, the following courses: West 1,000.16 feet to a point having Coordinates of X = 2,272,853.54 and Y = 148,705.57; South 89 degrees 25 minutes 39 seconds West 1,918.64 feet to a point having Coordinates of X =2,270,935.00 and Y = 148,686.40; North 00 degrees 09 minutes 45 seconds East 951.70 feet to a point having Coordinates of X = 2,270,937.70 and Y =149,638.10; West 3,574.50 feet to a point having Coordinates of X =2,267,363.20 and Y = 149,638.10; South 576.00 feet to a point having Coordinates of X = 2,267,363.20 and Y = 149,062.10; North 85 degrees 49 minutes 23 seconds West 1,611.78 feet to a point having Coordinates of X =2,265,755.70 and Y = 149,179.50; North 2,189.60 feet to a point having Coordinates of X = 2,265,755.70 and Y = 151,369.10; North 89 degrees 57 minutes 22 seconds East 1,175.10 feet to a point having Coordinates of X = 2,266,930.80 and Y = 151,370.00; North 00 degrees 10 minutes 30 seconds West 425.40 feet to a point having Coordinates of X = 2,266,929.50 and Y =151,795.40; South 89 degrees 58 minutes 57 seconds East 5,924.04 feet to a point having Coordinates of X = 2,272,853.54 and Y = 151,793.59; North 1,194.16 feet to a point having Coordinates of X = 2,272,853.54 and Y =152,987.75; East 969.05 feet to a point having Coordinates of X 2,273,822.59 and Y = 152,987.75; and North 00 degrees 25 minutes 04 seconds West 470.42 feet to a point having Coordinates of X = 2,273,819.16and Y = 153,458.16, said point being the Southwest corner of Tract Ala of State Lease No. 188; thence along the boundaries of said Tract Ala of State Lease No. 188 the following courses: East 3,786.33 feet to a point having Coordinates of X = 2,277,605.50 and Y = 153,458.16; South 1,590.00 feet to a point having Coordinates of X = 2,277,605.50 and Y = 151,868.16; East 2,940.00 feet to a point having Coordinates of X = 2,280,545.50 and Y= 151,868.16; South 180.00 feet to a point having Coordinates of X = 2,280,545.50 and Y = 151,688.16; and East 1,224.94 feet to a point having Coordinates of X = 2,281,770.44 and Y = 151,688.16; thence South 2,422.95 feet to a point having Coordinates of X = 2,281,770.44 and Y = 149,265.21, said point being on the Northern boundary of Tract Alb of State Lease No. 188; thence along the Northern, Western and Southern boundaries of said Tract Alb of State Lease No. 188 the following courses: South 45 degrees 00 minutes 00 seconds West 1,561.86 feet to a point having Coordinates of

X = 2,280,666.04 and Y = 148,160.81; South 45 degrees 00 minutes 00 seconds East 1,026.01 feet to a point having Coordinates of 2,281,391.54 and Y = 147,435.31; South 24 degrees 22 minutes 46 seconds East 1,237.25 feet to a point having Coordinates of X = 2,281,902.25 and Y= 146,308.39; and along an arc to the left having a center of X = 2,276,861.00 and Y = 161,325.00 and a radius of 15,840 feet to a point of intersection with the Northern boundary of Tract 1 of State Lease No. 2703; thence along the Northern and Western boundaries of said Tract 1 of State Lease No. 2703 the following courses: South 45 degrees 00 minutes 00 seconds West 2,261.29 feet; and South 1,656.90 feet to the Southwest corner of said Tract 1 of State Lease No. 2703; thence approximately 1,423 feet, to a point having Coordinates 2,280,567.17 and Y = 141,648.97, said point being on the Louisiana Coastline as decreed by the Supreme Court of the United States, determined by a Special Master appointed therein, in litigation styled United States v. State of Louisiana et al No. 9 Original, in 1975; thence along said Louisiana Coastline the following courses: Northwesterly on a straight line to a point having Coordinates of X = 2,274,749 and Y =143,161; Northwesterly on a straight line to a point having Coordinates of X = 2,270,205 and Y = 145,091; Northwesterly on a straight line to a point having Coordinates of X = 2,264,450 and Y = 147,674; and and Northwesterly on a straight line of intersection with the East boundary of State Lease No. 1249, as amended having Coordinates of X = 2,264,446.02 and Y =147,676.30; thence North 1,913.02 feet along said Eastern boundary of said State Lease No. 1249, as amended, to a point on a Southern boundary of said State Lease No. 301, as amended; thence Easterly, Southeasterly and Northerly along said Southern boundary of said State Lease No. 301, as amended, to the Southwest corner of said Tract Alc of State Lease No. 188, having Coordinates of X = 2,273,875.04 and Y = 145,768.52; thence along the Southern and Western boundaries of said Tract Alc of State Lease No. 188 following courses and distances, to wit: along an arc to the left having a center of X = 2,276,861.00 and Y = 161,325.00 and a radius of 15,840 feet to a point having Coordinates of X = 2,275,075.04 and Y =145,585.57, said point being the Southeast corner of said Tract A1c of State Lease No. 188; and North 3,120.00 feet to the point of beginning, (This tract includes only waterbottoms claimed and owned by the State of Louisiana and specifically excludes any land which the State may claim or own and to which title to the mineral rights are vested in the State), containing approximately 2,333 acres, all as more particularly outlined on a plat on file in the Office of Mineral Resources, Department of Natural Resources. All bearings, distances and coordinates are based on Louisiana Coordinate System of 1927, (North or South Zone), where applicable.

NOTE: The above description of the Tract nominated for lease has been provided and corrected, where required, exclusively by the nomination party. Any mineral lease selected from this Tract and awarded by the Louisiana State Mineral and Energy Board shall be without warranty of any kind, either express, implied, or statutory, including, but not limited to, the implied warranties of merchantability and fitness for a particular

purpose. Should the mineral lease awarded by the Louisiana State Mineral and Energy Board be subsequently modified, cancelled or abrogated due to the existence of conflicting leases, operating agreements, private claims or other future obligations or conditions which may affect all or any portion of the leased Tract, it shall not relieve the Lessee of the obligation to pay any bonus due thereon to the Louisiana State Mineral and Energy Board, nor shall the Louisiana State Mineral and Energy Board be obligated to refund any consideration paid by the Lessor prior to such modification, cancellation, or abrogation, including, but not limited to, bonuses, rentals and royalties.

NOTE: The State of Louisiana does hereby reserve, and this lease shall be subject to, the imprescriptible right of surface use in the nature of a servitude in favor of the Department of Natural Resources, including its and Commissions, for the sole purpose of implementing, constructing, servicing and maintaining approved coastal zone management and/or restoration projects. Utilization of any and all rights derived under this lease by the mineral lessee, its agents, successors or assigns, shall not interfere with nor hinder the reasonable surface use by the Department of Natural Resources, its Offices or Commissions, as herein above reserved.

Applicant: ROBERT A. SCHROEDER, INC.

Bidder	Cash	Price/	Rental	Oil	Gas	Other
	Payment	Acre				

