TRACT 44053 - Portion of Blocks 1, and 2, Breton Sound Area, Blocks 68, and 69, Chandeleur Sound Area, St. Bernard Parish, Louisiana

All of the lands now or formerly constituting the beds and bottoms of all water bodies of every nature and description as to which title is vested in the State of Louisiana, together with all islands arising therein and other lands formed by accretion or by reliction, where allowed by law, excepting tax adjudicated lands, and not presently under mineral lease on September 10, 2014, situated in St. Bernard Parish, Louisiana, and more particularly described as follows: Beginning at a point within Block 68, Chandeleur Sound Area, having Coordinates of X = 2,650,523.48 and Y =381,833.00; thence South 503.00 feet to a point on the common block line between Block 68, Chandeleur Sound Area and Block 2, Breton Sound Area having Coordinates of X = 2,650,523.48 and Y = 381,330.00; thence South 6,674.00 feet to a point having Coordinates of X = 2,650,523.48; and Y =374,656.00; thence West 423.48 feet to a point on the common block line between said Block 2, Breton Sound Area, and Block 1, Breton Sound Area, having Coordinates of X = 2,650,100.00 and Y = 374,656.00; thence West 14,750.00 feet to a point on the common block line between said Block 1 and Block 4, Main Pass Area, having Coordinates of X = 2,635,350.00; and Y = 374,656.00; thence North 3,274.00 feet to the Southeast corner of State Lease No. 16300 having Coordinates of X = 2,635,350.00 and Y = 377,930.00; thence continue North 1943.60 feet along the East boundary of said State Lease No. 16300 to its Northeast corner having Coordinates of 2,635,350.00 and Y = 379,873.60; thence continue North 1,626.00 feet to the Northwest corner of said Block 1 to a point having Coordinates of X = 2,635,350.00 and Y = 381,330.00; thence continue North 503.02 feet along the common block line between said Block 70 and Block 69, having Coordinates of X = 2,635,350.00 and Y = 381,833.00; thence East 1,476.00 feet to the south Southwest corner of State Lease No. 16799, having Coordinates of X = 2,636,826.00 and Y = 381,833.00; thence East 8,714.00 feet along the South Line of said State Lease No. 16799 to its Southeast corner, having Coordinates of X = 2,645,540.00 and Y = 381,833.00; thence East 4,560.00 feet to a point on the common block line between said Block 69 and said Block 68, having Coordinates of X = 2,650,100.00 and Y =381,833.00; thence East 423.48 feet to the Point of Beginning, containing 2,500 acres, all as more particularly outlined on a plat on file in the Resources, Department of Office of Mineral Natural Resources. bearings, distances and coordinates are based on Louisiana Coordinate System of 1927, (North or South Zone), where applicable.

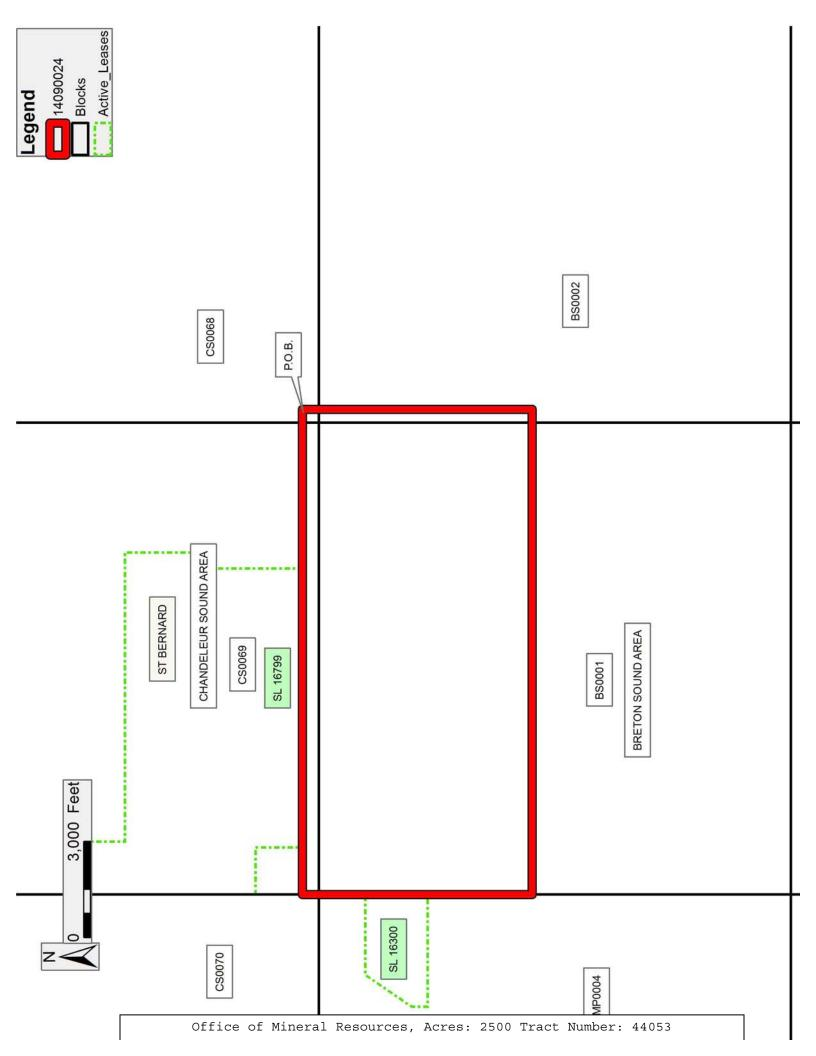
NOTE: The above description of the Tract nominated for lease has been provided and corrected, where required, exclusively by the nomination party. Any mineral lease selected from this Tract and awarded by the Louisiana State Mineral and Energy Board shall be without warranty of any kind, either express, implied, or statutory, including, but not limited to, the implied warranties of merchantability and fitness for a particular purpose. Should the mineral lease awarded by the Louisiana State Mineral and Energy Board be subsequently modified, cancelled or abrogated due to the existence of conflicting leases, operating agreements, private claims

or other future obligations or conditions which may affect all or any portion of the leased Tract, it shall not relieve the Lessee of the obligation to pay any bonus due thereon to the Louisiana State Mineral and Energy Board, nor shall the Louisiana State Mineral and Energy Board be obligated to refund any consideration paid by the Lessor prior to such modification, cancellation, or abrogation, including, but not limited to, bonuses, rentals and royalties.

NOTE: The State of Louisiana does hereby reserve, and this lease shall be subject to, the imprescriptible right of surface use in the nature of a servitude in favor of the Department of Natural Resources, including its Offices and Commissions, for the sole purpose of implementing, constructing, servicing and maintaining approved coastal zone management and/or restoration projects. Utilization of any and all rights derived under this lease by the mineral lessee, its agents, successors or assigns, shall not interfere with nor hinder the reasonable surface use by the Department of Natural Resources, its Offices or Commissions, as herein above reserved.

NOTE: This tract is located in an area designated by the Louisiana Legislature or the Wildlife and Fisheries Commission as a Public Oyster Seed Ground, Reservation, or area of Calcasieu or Sabine Lake. Proposed projects occurring in these areas will be evaluated on a case by case basis by Louisiana Department of Wildlife & Fisheries. Modifications to proposed project features including, but not limited to, access routes, well sites, flowlines, and appurtenant structures maybe required by the Louisiana Department of Wildlife and Fisheries. In addition, compensatory mitigation will be required to offset unavoidable habitat impacts.

Bidder	Cash	Price/	Rental	Oil	Gas	Other
	Payment	Acre				



TRACT 44054 - Portion of Block 1, Breton Sound Area, St. Bernard Parish, Louisiana

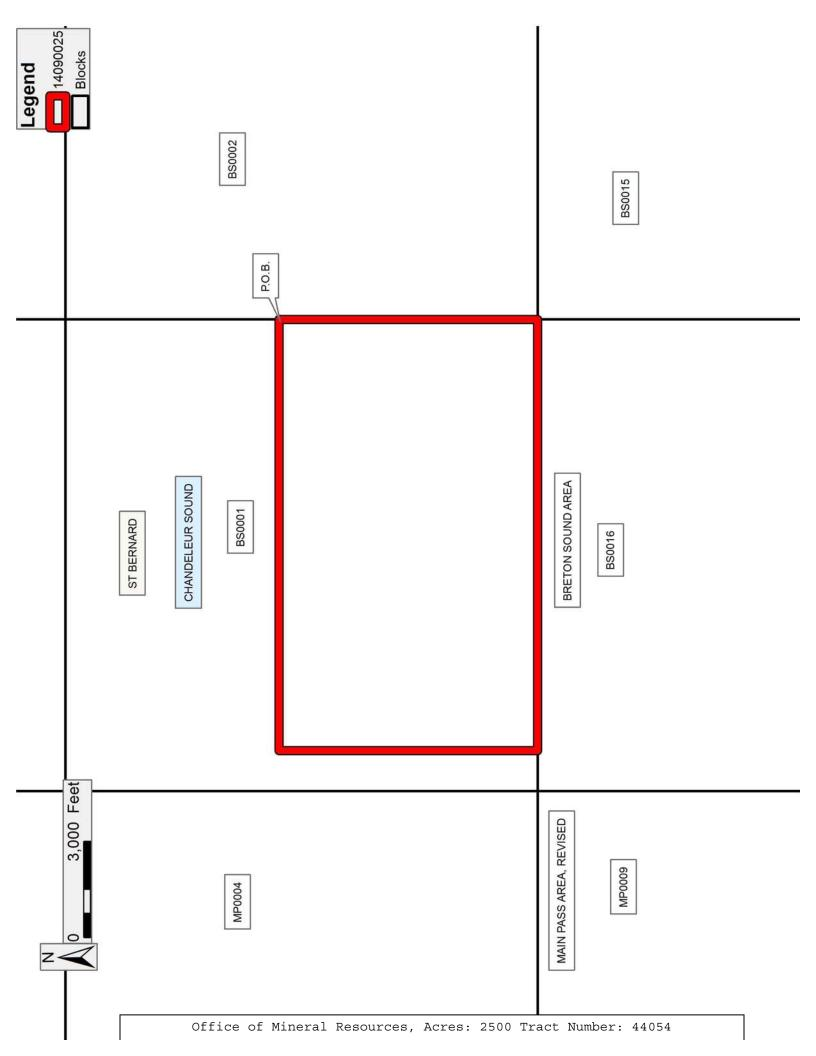
All of the lands now or formerly constituting the beds and bottoms of all water bodies of every nature and description as to which title is vested in the State of Louisiana, together with all islands arising therein and other lands formed by accretion or by reliction, where allowed by law, excepting tax adjudicated lands, and not presently under mineral lease on September 10, 2014, situated in St. Bernard Parish, Louisiana, and more particularly described as follows: Beginning at a point within Block 1, Breton Sound Area, having Coordinates of X = 2,650,100.00 and Y =374,656.00; thence South 8,076.00 feet to a point having Coordinates of X = 2,650,100.00 and Y = 366,580.00; thence West 13,484.39 feet to a point having Coordinates of X = 2,636,615.61 and Y = 366,580.00; thence North 8,076.00 feet to a point having Coordinates of X = 2,636,615.61 and Y =374,656.00; thence East 13,484.39 feet to the Point of Beginning, containing 2,500 acres, all as more particularly outlined on a plat on file in the Office of Mineral Resources, Department of Natural Resources. All bearings, distances and coordinates are based on Louisiana Coordinate System of 1927, (North or South Zone), where applicable.

NOTE: The above description of the Tract nominated for lease has been provided and corrected, where required, exclusively by the nomination party. Any mineral lease selected from this Tract and awarded by the Louisiana State Mineral and Energy Board shall be without warranty of any kind, either express, implied, or statutory, including, but not limited to, the implied warranties of merchantability and fitness for a particular purpose. Should the mineral lease awarded by the Louisiana State Mineral and Energy Board be subsequently modified, cancelled or abrogated due to the existence of conflicting leases, operating agreements, private claims or other future obligations or conditions which may affect all or any portion of the leased Tract, it shall not relieve the Lessee of the obligation to pay any bonus due thereon to the Louisiana State Mineral and Energy Board, nor shall the Louisiana State Mineral and Energy Board be obligated to refund any consideration paid by the Lessor prior to such modification, cancellation, or abrogation, including, but not limited to, bonuses, rentals and royalties.

NOTE: The State of Louisiana does hereby reserve, and this lease shall be subject to, the imprescriptible right of surface use in the nature of a servitude in favor of the Department of Natural Resources, including its Offices and Commissions, for the sole purpose of implementing, constructing, servicing and maintaining approved coastal zone management and/or restoration projects. Utilization of any and all rights derived under this lease by the mineral lessee, its agents, successors or assigns, shall not interfere with nor hinder the reasonable surface use by the Department of Natural Resources, its Offices or Commissions, as herein above reserved.

NOTE: This tract is located in an area designated by the Louisiana Legislature or the Wildlife and Fisheries Commission as a Public Oyster Seed Ground, Reservation, or area of Calcasieu or Sabine Lake. Proposed projects occurring in these areas will be evaluated on a case by case basis by Louisiana Department of Wildlife & Fisheries. Modifications to proposed project features including, but not limited to, access routes, well sites, flowlines, and appurtenant structures maybe required by the Louisiana Department of Wildlife and Fisheries. In addition, compensatory mitigation will be required to offset unavoidable habitat impacts.

Bidder	Cash	Price/	Rental	Oil	Gas	Other
	Payment	Acre				



TRACT 44055 - Portion of Blocks 30, and 35, Breton Sound Area, Plaquemines Parish, Louisiana

All of the lands now or formerly constituting the beds and bottoms of all water bodies of every nature and description as to which title is vested in the State of Louisiana, together with all islands arising therein and other lands formed by accretion or by reliction, where allowed by law, excepting tax adjudicated lands, and not presently under mineral lease on September 10, 2014, situated in Plaquemines Parish, Louisiana, and more particularly described as follows: Beginning at a point on the common line of Block 29 and Block 30, Breton Sound Area and a point on the West boundary of State Lease No. 2000, as amended having Coordinates of X = 2,679,600.00 and Y = 326,205.00; thence South 3,875.00 feet along the common block line between said Block 29 and said Block 30, Breton Sound Area, and the common corner of Block 35 and Block 36, Breton Sound Area, also along the west boundary of said State Lease No. 2000 to its Southwest corner and the Northwest corner of State Lease No. 1320, as amended having Coordinates of X = 2,679,600.00 and Y = 322,330.00; thence South 5,050.00 feet along the common block line between said Block 35 and Block 36 and the west boundary of said State Lease No. 1230 to a point having Coordinates of X = 2,679,600.00 and Y = 317,280.00; thence West 12,201.68 feet to a point having Coordinates of X = 2,667,398.32; and Y =317,280.00; thence North 5,050.00 feet to a point on the common block line between said Block 30 and Block 35, Breton Sound Area having Coordinates of X = 2,667,398.32 and Y = 322,330.00; thence North 3,875.00 feet to a point having Coordinates of X = 2,667,398.32; and Y = 326,205.00; thence East 12,201.68 feet to the Point of Beginning, containing 2,500 acres, all as more particularly outlined on a plat on file in the Office of Mineral Resources, Department of Natural Resources. All bearings, distances and coordinates are based on Louisiana Coordinate System of 1927, (North or South Zone), where applicable.

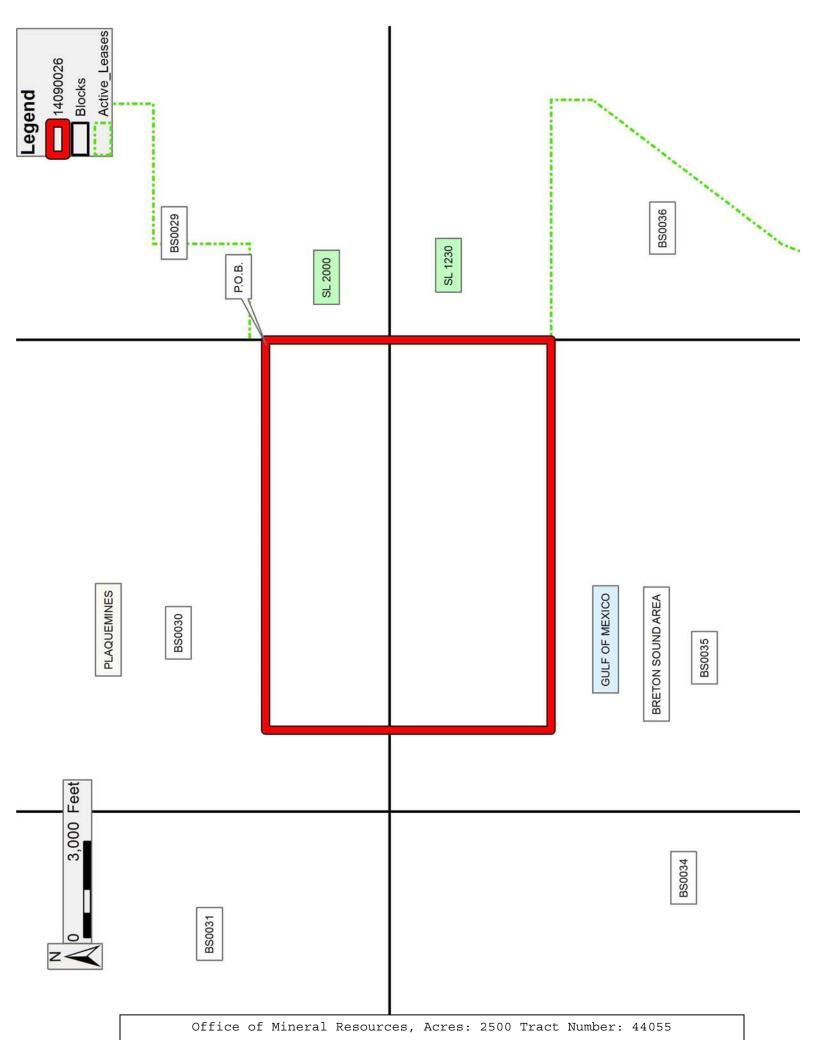
NOTE: The above description of the Tract nominated for lease has been provided and corrected, where required, exclusively by the nomination party. Any mineral lease selected from this Tract and awarded by the Louisiana State Mineral and Energy Board shall be without warranty of any kind, either express, implied, or statutory, including, but not limited to, the implied warranties of merchantability and fitness for a particular purpose. Should the mineral lease awarded by the Louisiana State Mineral and Energy Board be subsequently modified, cancelled or abrogated due to the existence of conflicting leases, operating agreements, private claims or other future obligations or conditions which may affect all or any portion of the leased Tract, it shall not relieve the Lessee of the obligation to pay any bonus due thereon to the Louisiana State Mineral and Energy Board, nor shall the Louisiana State Mineral and Energy Board be obligated to refund any consideration paid by the Lessor prior to such modification, cancellation, or abrogation, including, but not limited to, bonuses, rentals and royalties.

NOTE: The State of Louisiana does hereby reserve, and this lease shall be subject to, the imprescriptible right of surface use in the nature of a servitude in favor of the Department of Natural Resources, including its Offices and Commissions, for the sole purpose of implementing, constructing, servicing and maintaining approved coastal zone management and/or restoration projects. Utilization of any and all rights derived under this lease by the mineral lessee, its agents, successors or assigns, shall not interfere with nor hinder the reasonable surface use by the Department of Natural Resources, its Offices or Commissions, as herein above reserved.

NOTE: It appears, according to our records, that a portion of this Tract is located within the restrictive safety fairway area as set out by the Corps of Engineers, U.S. Army and/or the restrictive anchorage area as set out by the U.S. Coast Guard.

NOTE: This tract is located in an area designated by the Louisiana Legislature or the Wildlife and Fisheries Commission as a Public Oyster Seed Ground, Reservation, or area of Calcasieu or Sabine Lake. Proposed projects occurring in these areas will be evaluated on a case by case basis by Louisiana Department of Wildlife & Fisheries. Modifications to proposed project features including, but not limited to, access routes, well sites, flowlines, and appurtenant structures maybe required by the Louisiana Department of Wildlife and Fisheries. In addition, compensatory mitigation will be required to offset unavoidable habitat impacts.

Bidder	Cash		Rental	Oil	Gas	Other
	Payment	Acre				



TRACT 44056 - Portion of Block 48, Breton Sound Area, Plaquemines Parish, Louisiana

All of the lands now or formerly constituting the beds and bottoms of all water bodies of every nature and description as to which title is vested in the State of Louisiana, together with all islands arising therein and other lands formed by accretion or by reliction, where allowed by law, excepting tax adjudicated lands, and not presently under mineral lease on September 10, 2014, situated in Plaquemines Parish, Louisiana, and more particularly described as follows: Beginning at a point within Block 48, Breton Sound Area, having Coordinates of X = 2,648,867.71 and Y =300,886.10; thence South 8,056.10 feet to a point on the common block line between said Block 48 AND Block 49, Breton Sound Area having Coordinates of X = 2,648,867.71 and Y = 292,830.00; thence West 13,517.71 along the common block line of said Block 48 AND Block 49, Breton Sound Area, to its common corner, said corner also being the common corner between said Block 31 and Block 36, Main Pass Area, Revised, having Coordinates of X = 2,635,350.00 and Y = 292,830.00; thence North 4,089.76 feet common block line between said Block 31 and said Block 48 to the Southwest corner of State Lease No. 12002, as amended having Coordinates of X = 2,635,350.00and Y = 296,919.76; thence continue North 3,966.34 feet along the west boundary of said State Lease No. 12002 to its Northeast corner having Coordinates of X = 2,635,350.00 and Y = 300,886.10; thence East 13,517.71 feet to the Point of Beginning, containing 2,500 acres, all as more particularly outlined on a plat on file in the Office of Mineral Resources, Department of Natural Resources. All bearings, distances and coordinates are based on Louisiana Coordinate System of 1927, (North or South Zone), where applicable.

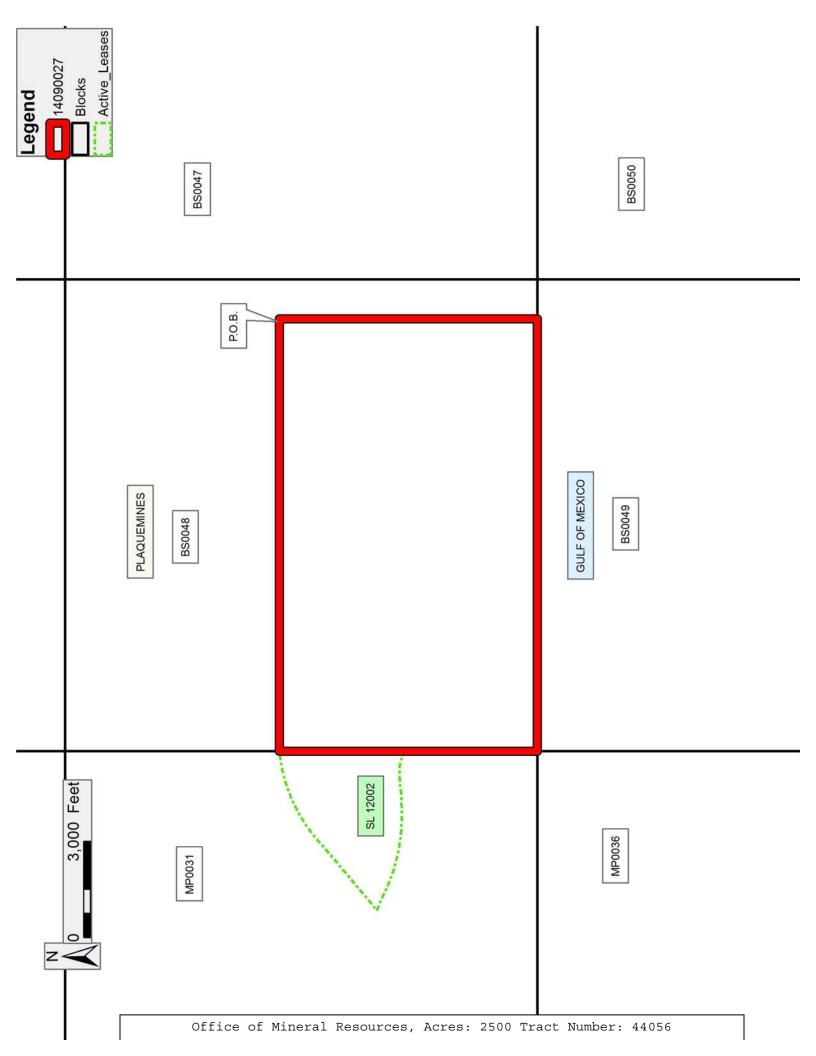
NOTE: The above description of the Tract nominated for lease has been provided and corrected, where required, exclusively by the nomination party. Any mineral lease selected from this Tract and awarded by the Louisiana State Mineral and Energy Board shall be without warranty of any kind, either express, implied, or statutory, including, but not limited to, the implied warranties of merchantability and fitness for a particular purpose. Should the mineral lease awarded by the Louisiana State Mineral and Energy Board be subsequently modified, cancelled or abrogated due to the existence of conflicting leases, operating agreements, private claims or other future obligations or conditions which may affect all or any portion of the leased Tract, it shall not relieve the Lessee of obligation to pay any bonus due thereon to the Louisiana State Mineral and Energy Board, nor shall the Louisiana State Mineral and Energy Board be obligated to refund any consideration paid by the Lessor prior to such modification, cancellation, or abrogation, including, but not limited to, bonuses, rentals and royalties.

NOTE: The State of Louisiana does hereby reserve, and this lease shall be subject to, the imprescriptible right of surface use in the nature of a servitude in favor of the Department of Natural Resources, including its Offices and Commissions, for the sole purpose of implementing,

constructing, servicing and maintaining approved coastal zone management and/or restoration projects. Utilization of any and all rights derived under this lease by the mineral lessee, its agents, successors or assigns, shall not interfere with nor hinder the reasonable surface use by the Department of Natural Resources, its Offices or Commissions, as herein above reserved.

NOTE: This tract is located in an area designated by the Louisiana Legislature or the Wildlife and Fisheries Commission as a Public Oyster Seed Ground, Reservation, or area of Calcasieu or Sabine Lake. Proposed projects occurring in these areas will be evaluated on a case by case basis by Louisiana Department of Wildlife & Fisheries. Modifications to proposed project features including, but not limited to, access routes, well sites, flowlines, and appurtenant structures maybe required by the Louisiana Department of Wildlife and Fisheries. In addition, compensatory mitigation will be required to offset unavoidable habitat impacts.

Bidder	Cash	Price/	Rental	Oil	Gas	Other
	Payment	Acre				



TRACT 44057 - Portion of Block 49, Breton Sound Area, Plaquemines Parish, Louisiana

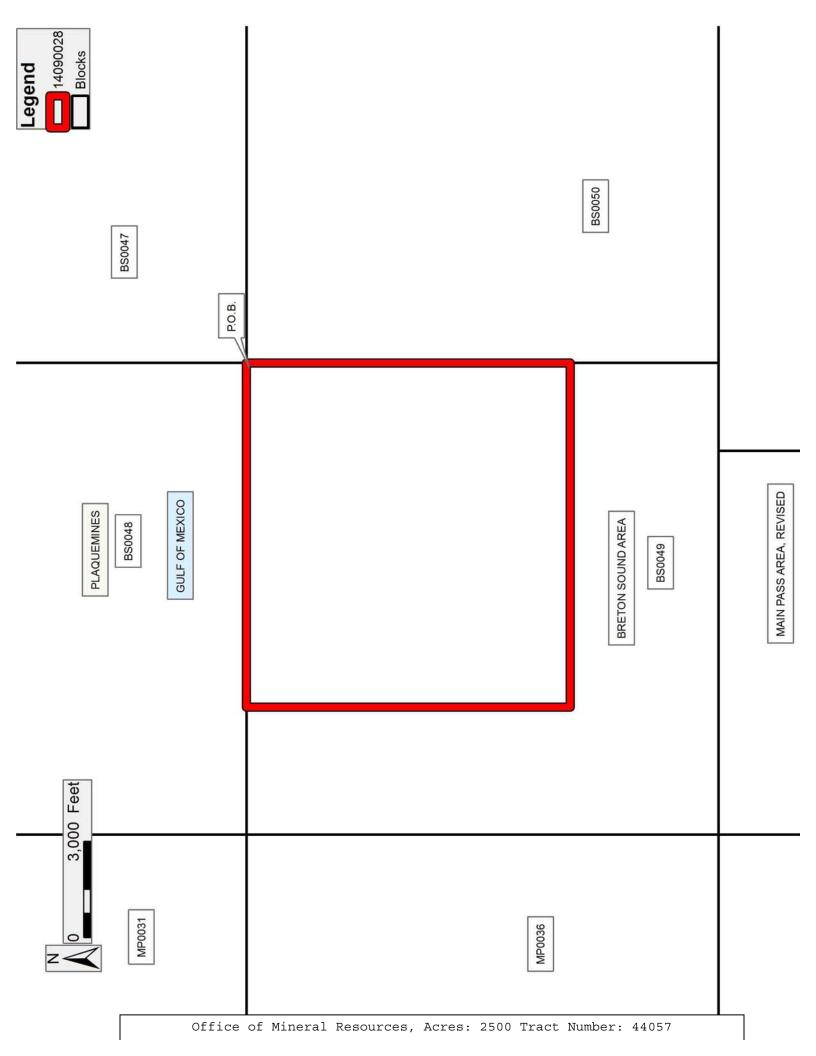
All of the lands now or formerly constituting the beds and bottoms of all water bodies of every nature and description as to which title is vested in the State of Louisiana, together with all islands arising therein and other lands formed by accretion or by reliction, where allowed by law, excepting tax adjudicated lands, and not presently under mineral lease on September 10, 2014, situated in Plaquemines Parish, Louisiana, and more particularly described as follows: Beginning at the Northeast corner of Block 49, Breton Sound Area, having Coordinates of X = 2,650,100.00 and Y = 292,830.00; thence South 10,126.00 feet along the East block line of said Block 49, to a point having Coordinates of X = 2,650,100.00 and Y =282,704.00; thence West 10,754.49 feet to a point having Coordinates of X = 2,639,345.51; and Y = 282,704.00; thence North 10,126.00 feet to a point on the North block line of said Block 49, having Coordinates of X = 2,639,345.51 and Y = 292,830.00; thence East 10,754.49 feet along the North block line of said Block 49, to the Point of Beginning, containing 2,500 acres, all as more particularly outlined on a plat on file in the Office of Mineral Resources, Department of Natural Resources. A11 bearings, distances and coordinates are based on Louisiana Coordinate System of 1927, (North or South Zone), where applicable.

NOTE: The above description of the Tract nominated for lease has been provided and corrected, where required, exclusively by the nomination party. Any mineral lease selected from this Tract and awarded by the Louisiana State Mineral and Energy Board shall be without warranty of any kind, either express, implied, or statutory, including, but not limited to, the implied warranties of merchantability and fitness for a particular purpose. Should the mineral lease awarded by the Louisiana State Mineral and Energy Board be subsequently modified, cancelled or abrogated due to the existence of conflicting leases, operating agreements, private claims or other future obligations or conditions which may affect all or any portion of the leased Tract, it shall not relieve the Lessee of obligation to pay any bonus due thereon to the Louisiana State Mineral and Energy Board, nor shall the Louisiana State Mineral and Energy Board be obligated to refund any consideration paid by the Lessor prior to such modification, cancellation, or abrogation, including, but not limited to, bonuses, rentals and royalties.

NOTE: The State of Louisiana does hereby reserve, and this lease shall be subject to, the imprescriptible right of surface use in the nature of a servitude in favor of the Department of Natural Resources, including its and Commissions, for the sole purpose of implementing, constructing, servicing and maintaining approved coastal zone management and/or restoration projects. Utilization of any and all rights derived under this lease by the mineral lessee, its agents, successors or assigns, shall not interfere with nor hinder the reasonable surface use by the Department of Natural Resources, its Offices or Commissions, as herein above reserved.

NOTE: This tract is located in an area designated by the Louisiana Legislature or the Wildlife and Fisheries Commission as a Public Oyster Seed Ground, Reservation, or area of Calcasieu or Sabine Lake. Proposed projects occurring in these areas will be evaluated on a case by case basis by Louisiana Department of Wildlife & Fisheries. Modifications to proposed project features including, but not limited to, access routes, well sites, flowlines, and appurtenant structures maybe required by the Louisiana Department of Wildlife and Fisheries. In addition, compensatory mitigation will be required to offset unavoidable habitat impacts.

Bidder	Cash	Price/	Rental	Oil	Gas	Other
	Payment	Acre				



TRACT 44058 - Plaquemines Parish, Louisiana

All of the lands now or formerly constituting the beds and bottoms of all water bodies of every nature and description as to which title is vested in the State of Louisiana, together with all islands arising therein and other lands formed by accretion or by reliction, where allowed by law, excepting tax adjudicated lands, and not presently under mineral lease on September 10, 2014, situated in Plaquemines Parish, Louisiana, and more particularly described as follows: Beginning at a Northwesterly most point of State Lease 20807 having Coordinates of X = 2,483,116.12 and Y =251,392.07 also being the Northwest; Thence South along the boundary of State Lease 20807 a distance of 1,131.90 feet to a point Coordinates of X = 2,483,116.12 and Y = 250,260.17; thence West along the Northern boundary of State Lease 20807 to the Northwest corner of State lease 21188 a distance of 4,247.25 feet to a point having Coordinates of X = 2,478,868.87 and Y = 250,260.17; thence North 00 degrees 48 minutes 48 seconds West to the Southeast corner of State Lease 21085 a distance of 10,210.39 feet having Coordinates of X = 2,478,723.93and Y = 260,469.53; thence North 89 degrees 15 minutes 00 seconds East along the East side of State Lease 21085 a distance of 1,276.18 feet to a point said to be on the South boundary of State Lease No. 2104 having Coordinates of X = 2,480,000.00 and Y = 260,486.23; thence Easterly approximately 2,105.24 feet along the Southern boundary of said State Lease No. 2104 to a point of intersection with the boundary of State Lease No. 212, as amended; thence Southeasterly along the meanders of boundary of said State Lease No. 212 to a point of intersection with the West boundary of that certain Agreement between Cockrell et al and the State of Louisiana, dated May 16, 1938, recorded in Book 88, Page 189, in Plaquemines Parish; thence Southerly approximately 6542.85 along the West boundary of said Agreement to a point of intersection with the boundary of the Southern portion of State Lease No. 17990, as amended; thence along the boundary of said State Lease No. 17990 the following courses: North 44 degrees 40 minutes 20 seconds West approximately 36 feet to a point having Coordinates of X = 2,484,981.75 and Y = 252,915.58; South 45 degrees 19 minutes 39 seconds West 1,484.00 feet to a point having Coordinates of X = 2,483,926.43 and Y = 251,872.25 and South 44 degrees 40 minutes 20 seconds East 669.99 feet to its Southernmost corner Coordinates of X = 2, 484, 397.46and Y = 251,395.79; thence South 45 degrees 15 minutes 30 seconds West 5.28 feet to a point having Coordinates of X = 2,484,393.71 and Y = 251,392.07; thence West 1,277.59 feet to the point of beginning, LESS AND EXCEPT that portion, if any, of State Lease No. 212, as amended, and State Lease No. 2104 that may lie within the above described tract and LESS AND EXCEPT any right, title, and interest in lands owned by and not under lease from the State of Louisiana, on behalf of the Plaguemines School Board, situated in Section 16, Plaquemines Parish, Louisiana, contained within the above described tract, containing approximately 461 acres, all as more particularly outlined on a plat on file in the Office of Mineral Resources, Department of Natural Resources. All bearings, distances and coordinates are based on Louisiana Coordinate System of 1927, (North or South Zone), where applicable.

NOTE: The above description of the Tract nominated for lease has been provided and corrected, where required, exclusively by the nomination party. Any mineral lease selected from this Tract and awarded by the Louisiana State Mineral and Energy Board shall be without warranty of any kind, either express, implied, or statutory, including, but not limited to, the implied warranties of merchantability and fitness for a particular purpose. Should the mineral lease awarded by the Louisiana State Mineral and Energy Board be subsequently modified, cancelled or abrogated due to the existence of conflicting leases, operating agreements, private claims or other future obligations or conditions which may affect all or any portion of the leased Tract, it shall not relieve the Lessee of the obligation to pay any bonus due thereon to the Louisiana State Mineral and Energy Board, nor shall the Louisiana State Mineral and Energy Board be obligated to refund any consideration paid by the Lessor prior to such modification, cancellation, or abrogation, including, but not limited to, bonuses, rentals and royalties.

NOTE: The State of Louisiana does hereby reserve, and this lease shall be subject to, the imprescriptible right of surface use in the nature of a servitude in favor of the Department of Natural Resources, including its Offices and Commissions, for the sole purpose of implementing, constructing, servicing and maintaining approved coastal zone management and/or restoration projects. Utilization of any and all rights derived under this lease by the mineral lessee, its agents, successors or assigns, shall not interfere with nor hinder the reasonable surface use by the Department of Natural Resources, its Offices or Commissions, as herein above reserved.

Applicant: SWIFT ENERGY OPERATING

Bidder	Cash		Rental	Oil	Gas	Other
	Payment	Acre				

