TRACT 45484 - Portion of Blocks 6, and 7, South Pass Area, Plaquemines Parish, Louisiana

The beds and bottoms of all water bodies belonging to the State of Louisiana located in Blocks 6, and 7, South Pass Area, together with any present lands formed by accretion to the shoreline or islands formed therein, located in Plaquemines Parish, Louisiana, owned by and not presently under mineral lease as of November 10, 2021, from the State of Louisiana, the geographical area of which is more fully described as follows: Beginning at a point having Coordinates of X = 2,741,481.24 and Y = 159,880.00; thence South 3,940.00 feet to a point having Coordinates of X = 2,741,481.24 and Y = 155,940.00; thence West 10,488.80 feet to a point on the Eastern boundary of Pass-A-Loutre Wildlife Management Area having Coordinates of X = 2,730,992.44 and Y = 155,940.00; thence North 27 degrees 15 minutes 54 seconds East 2,421.31 feet along the Eastern boundary of said Pass-A-Loutre Wildlife Management Area to the Southwest corner of State Lease No. 22013 having Coordinates X = 2,732,101.65 and Y = 158,092.30; thence along the boundaries of said State Lease No. 22013 the following courses: South 80 degrees 00 minutes 40 seconds East 1,725.50 feet to a point having Coordinates of X = 2,733,801.00 and Y= 157,793.00, North 67 degrees 36 minutes 10 seconds East 910.70 feet to a point having Coordinates of X = 2,734,643.00 and Y = 158,140.00 and North 05 degrees 23 minutes 04 seconds West 1,747.71 feet to its Northeast corner having Coordinates of X = 2,734,479.00 and Y = 159,880.00; thence East 7,002.24 feet to the point of beginning, containing approximately 766.50 acres, all as more particularly outlined on a plat on file in the Office of Mineral Resources, Department of Natural Resources. All bearings, distances and coordinates are based on Louisiana Coordinate System of 1927, (North or South Zone).

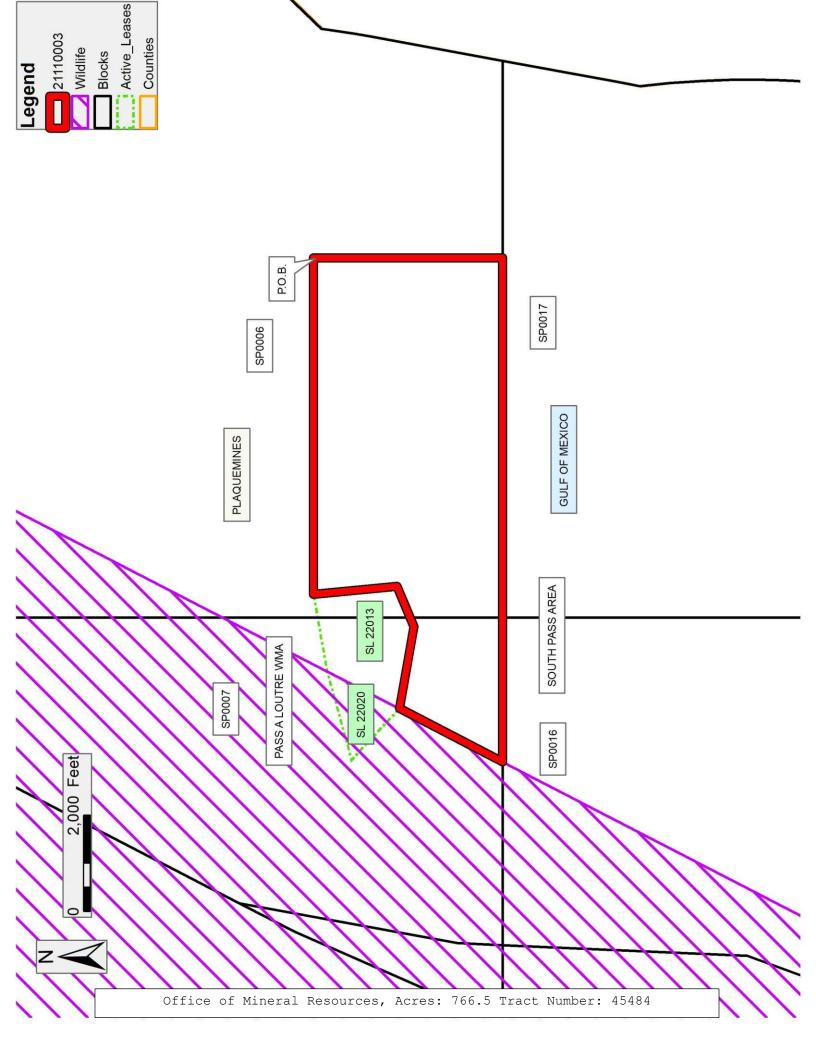
NOTE: The above description of the Tract nominated for lease has been provided and corrected, where required, exclusively by the nomination party. Any mineral lease selected from this Tract and awarded by the Louisiana State Mineral and Energy Board shall be without warranty of any kind, either express, implied, or statutory, including, but not limited to, the implied warranties of merchantability and fitness for a particular purpose. Should the mineral lease awarded by the Louisiana State Mineral and Energy Board be subsequently modified, cancelled or abrogated due to the existence of conflicting leases, operating agreements, private claims or other future obligations or conditions which may affect all or any portion of the leased Tract, it shall not relieve the Lessee of the obligation to pay any bonus due thereon to the Louisiana State Mineral and Energy Board, nor shall the Louisiana State Mineral and Energy Board, nor shall the Louisiana State Mineral and Energy Board be obligated to refund any consideration paid by the Lessor prior to such modification, cancellation, or abrogation, including, but not limited to, bonuses, rentals and royalties.

NOTE: The State of Louisiana does hereby reserve, and this lease shall be subject to, the imprescriptible right of surface use in the nature of a servitude in favor of the Department of Natural Resources, including its Offices and Commissions, for the sole purpose of implementing, constructing, servicing and maintaining approved coastal zone management and/or

restoration projects. Utilization of any and all rights derived under this lease by the mineral lessee, its agents, successors or assigns, shall not interfere with nor hinder the reasonable surface use by the Department of Natural Resources, its Offices or Commissions, as herein above reserved.

NOTE: It appears, according to our records, that a portion of this Tract is located within the restrictive safety fairway area as set out by the Corps of Engineers, U.S. Army and/or the restrictive anchorage area as set out by the U.S. Coast Guard.

Bidder	Cash Payment	Price/ Acre	Rental	Oil	Gas	Other



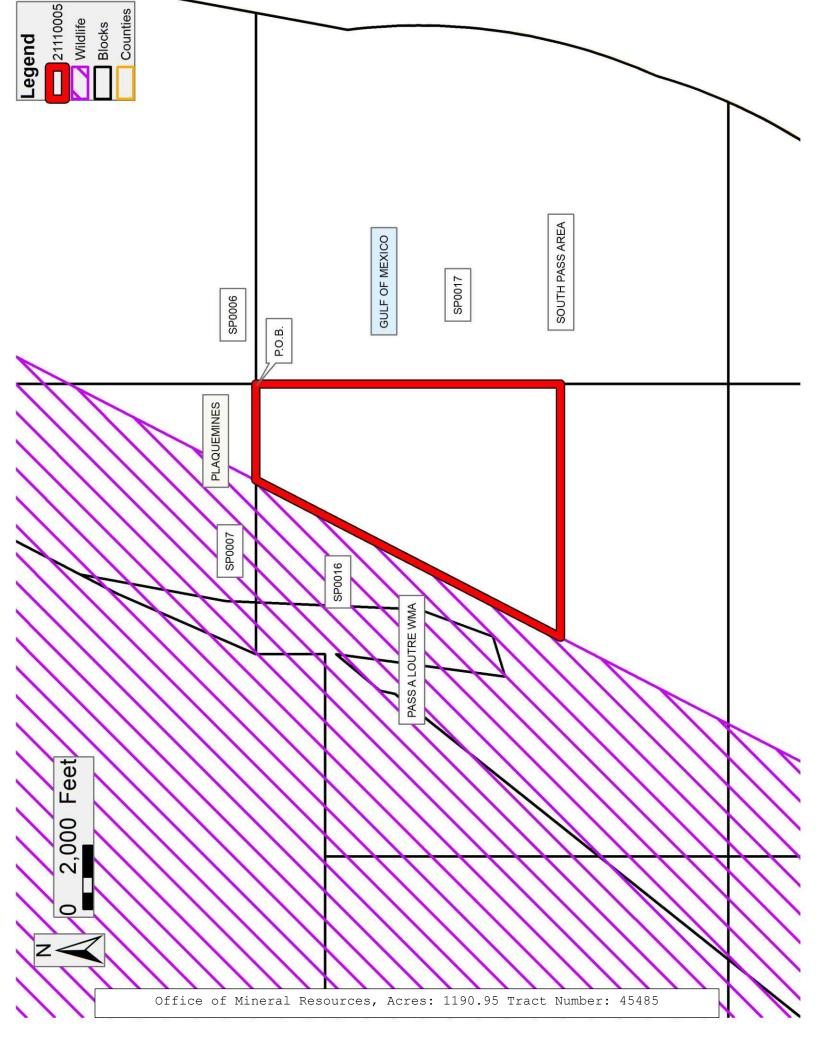
TRACT 45485 - Portion of Block 16, South Pass Area, Plaquemines Parish, Louisiana

The beds and bottoms of all water bodies belonging to the State of Louisiana located in Block 16, South Pass Area, together with any present lands formed by accretion to the shoreline or islands formed therein, Plaquemines Parish, Louisiana, owned by and not presently under mineral lease as of November 10, 2021, from the State of Louisiana, the geographical area of which is more fully described as follows: Beginning at a point having Coordinates of X = 2,733,992.00 and Y = 155,940.00; thence South 9,515.98 feet to a point having Coordinates of X = 2,733,992.00 and Y = 146,424.02; thence West 7,903.73 feet to a point on the Eastern boundary of Pass-A-Loutre Wildlife Management Area having Coordinates of X = 2,726,088.27 and Y = 146,424.02; thence North 27 degrees 15 minutes 54 seconds East 10,705.36 feet along the Eastern boundary of said Pass-A-Loutre Wildlife Management Area to a point having Coordinates X = 2,730,992.44 and Y = 155,940.00; thence East 2,999.56 feet to the point of beginning, containing approximately 1,190.95 acres, all as more particularly outlined on a plat on file in the Office of Mineral Resources, Department of Natural Resources. All bearings, distances and coordinates are based on Louisiana Coordinate System of 1927, (North or South Zone).

NOTE: The above description of the Tract nominated for lease has been provided and corrected, where required, exclusively by the nomination party. Any mineral lease selected from this Tract and awarded by the Louisiana State Mineral and Energy Board shall be without warranty of any kind, either express, implied, or statutory, including, but not limited to, the implied warranties of merchantability and fitness for a particular purpose. Should the mineral lease awarded by the Louisiana State Mineral and Energy Board be subsequently modified, cancelled or abrogated due to the existence of conflicting leases, operating agreements, private claims or other future obligations or conditions which may affect all or any portion of the leased Tract, it shall not relieve the Lessee of the obligation to pay any bonus due thereon to the Louisiana State Mineral and Energy Board, nor shall the Louisiana State Mineral and Energy Board, nor shall the Louisiana State Mineral and Energy Board be obligated to refund any consideration paid by the Lessor prior to such modification, cancellation, or abrogation, including, but not limited to, bonuses, rentals and royalties.

NOTE: It appears, according to our records, that a portion of this Tract is located within the restrictive safety fairway area as set out by the Corps of Engineers, U.S. Army and/or the restrictive anchorage area as set out by the U.S. Coast Guard.

Bidder	Cash	Price/	Rental	Oil	Gas	Other
	Payment	Acre				



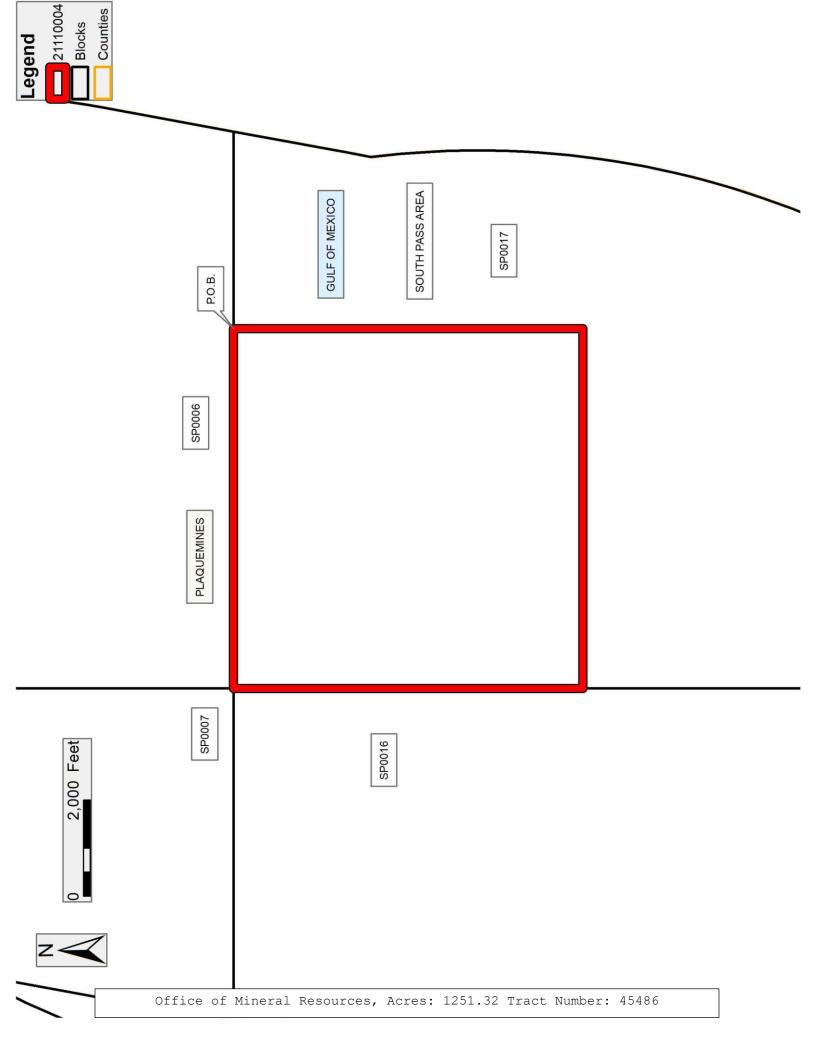
TRACT 45486 - Portion of Block 17, South Pass Area, Plaquemines Parish, Louisiana

The beds and bottoms of all water bodies belonging to the State of Louisiana located in Block 17, South Pass Area, together with any present lands formed by accretion to the shoreline or islands formed therein, Plaquemines Parish, Louisiana, owned by and not presently under mineral lease as of November 10, 2021, from the State of Louisiana, the geographical area of which is more fully described as follows: Beginning at a point having Coordinates of X = 2,741,481.24 and Y = 155,940.00; thence South 7,278.14 feet to a point having Coordinates of X = 2,741,481.24 and Y = 148,661.86; thence West 7,489.24 feet to a point having Coordinates of X = 2,733,992.00and Y = 148,661.86; thence North 7,278.14 feet to a point having Coordinates X = 2,733,992.00 and Y = 155,940.00; thence East 7,489.24 feet to the point of beginning, containing approximately 1,251.32 acres, all particularly outlined on a plat on file in the Office of Mineral Resources, Department of Natural Resources. All bearings, distances and coordinates are based on Louisiana Coordinate System of 1927, (North or South Zone).

NOTE: The above description of the Tract nominated for lease has been provided and corrected, where required, exclusively by the nomination party. Any mineral lease selected from this Tract and awarded by the Louisiana State Mineral and Energy Board shall be without warranty of any kind, either express, implied, or statutory, including, but not limited to, the implied warranties of merchantability and fitness for a particular purpose. Should the mineral lease awarded by the Louisiana State Mineral and Energy Board be subsequently modified, cancelled or abrogated due to the existence of conflicting leases, operating agreements, private claims or other future obligations or conditions which may affect all or any portion of the leased Tract, it shall not relieve the Lessee of the obligation to pay any bonus due thereon to the Louisiana State Mineral and Energy Board, nor shall the Louisiana State Mineral and Energy Board be obligated to refund any consideration paid by the Lessor prior to such modification, cancellation, or abrogation, including, but not limited to, bonuses, rentals and royalties.

NOTE: The State of Louisiana does hereby reserve, and this lease shall be subject to, the imprescriptible right of surface use in the nature of a servitude in favor of the Department of Natural Resources, including its Offices and Commissions, for the sole purpose of implementing, constructing, servicing and maintaining approved coastal zone management and/or restoration projects. Utilization of any and all rights derived under this lease by the mineral lessee, its agents, successors or assigns, shall not interfere with nor hinder the reasonable surface use by the Department of Natural Resources, its Offices or Commissions, as herein above reserved.

Bidder	Cash	Price/	Rental	Oil	Gas	Other
	Payment	Acre				



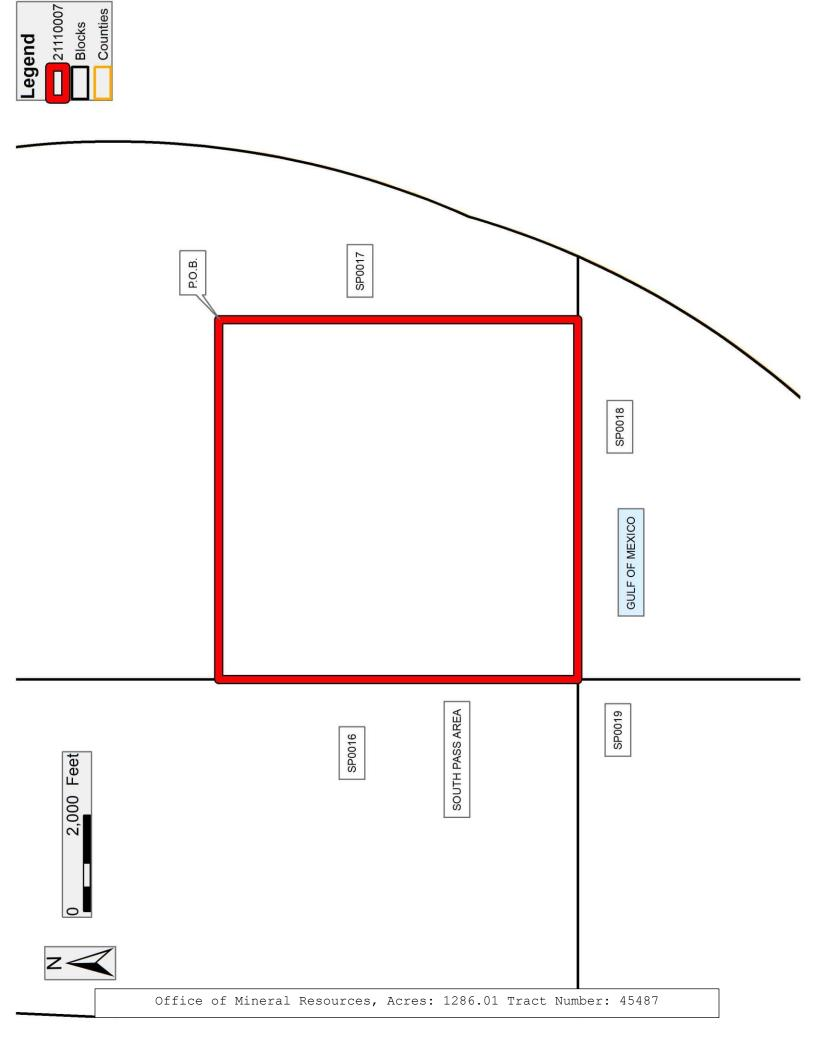
TRACT 45487 - Portion of Block 17, South Pass Area, Plaquemines Parish, Louisiana

The beds and bottoms of all water bodies belonging to the State of Louisiana located in Block 17, South Pass Area, together with any present lands formed by accretion to the shoreline or islands formed therein, Plaquemines Parish, Louisiana, owned by and not presently under mineral lease as of November 10, 2021, from the State of Louisiana, the geographical area of which is more fully described as follows: Beginning at a point having Coordinates of X = 2,741,481.24 and Y = 148,661.86; thence South 7,479.86 feet to a point having Coordinates of X = 2,741,481.24 and Y = 141,182.00; thence West 7,489.24 feet to a point having Coordinates of X = 2,733,992.00and Y = 141,182.00; thence North 7,479.86 feet to a point having Coordinates X = 2,733,992.00 and Y = 148,661.86; thence East 7,489.24 feet to the point of beginning, containing approximately 1,286.01 acres, all particularly outlined on a plat on file in the Office of Mineral Resources, Department of Natural Resources. All bearings, distances and coordinates are based on Louisiana Coordinate System of 1927, (North or South Zone).

NOTE: The above description of the Tract nominated for lease has been provided and corrected, where required, exclusively by the nomination party. Any mineral lease selected from this Tract and awarded by the Louisiana State Mineral and Energy Board shall be without warranty of any kind, either express, implied, or statutory, including, but not limited to, the implied warranties of merchantability and fitness for a particular purpose. Should the mineral lease awarded by the Louisiana State Mineral and Energy Board be subsequently modified, cancelled or abrogated due to the existence of conflicting leases, operating agreements, private claims or other future obligations or conditions which may affect all or any portion of the leased Tract, it shall not relieve the Lessee of the obligation to pay any bonus due thereon to the Louisiana State Mineral and Energy Board, nor shall the Louisiana State Mineral and Energy Board, nor shall the Louisiana State Mineral and Energy Board be obligated to refund any consideration paid by the Lessor prior to such modification, cancellation, or abrogation, including, but not limited to, bonuses, rentals and royalties.

NOTE: The State of Louisiana does hereby reserve, and this lease shall be subject to, the imprescriptible right of surface use in the nature of a servitude in favor of the Department of Natural Resources, including its Offices and Commissions, for the sole purpose of implementing, constructing, servicing and maintaining approved coastal zone management and/or restoration projects. Utilization of any and all rights derived under this lease by the mineral lessee, its agents, successors or assigns, shall not interfere with nor hinder the reasonable surface use by the Department of Natural Resources, its Offices or Commissions, as herein above reserved.

Bidder	Cash	Price/	Rental	Oil	Gas	Other
	Payment	Acre				



TRACT 45488 - Portion of Block 16, South Pass Area, Plaquemines Parish, Louisiana

The beds and bottoms of all water bodies belonging to the State of Louisiana located in Block 16, South Pass Area, together with any present lands formed by accretion to the shoreline or islands formed therein, Plaquemines Parish, Louisiana, owned by and not presently under mineral lease as of November 10, 2021, from the State of Louisiana, the geographical area of which is more fully described as follows: Beginning at a point having Coordinates of X = 2,733,992.00 and Y = 146,424.02; thence South 5,242.02 feet to a point having Coordinates of X = 2,733,992.00 and Y = 141,182.00; thence West 10,605.27 feet to a point on the Eastern boundary of Pass-A-Loutre Wildlife Management Area having Coordinates of X = 2,723,386.73 and Y = 141,182.00; thence North 27 degrees 15 minutes 54 seconds East 5,897.21 feet along the Eastern boundary of said Pass-A-Loutre Wildlife Management Area to a point having Coordinates X = 2,726,088.27 and Y = 146,424.02; thence East 7,903.73 feet to the point of beginning, containing approximately 1,113.69 acres, all as more particularly outlined on a plat on file in the Office of Mineral Resources, Department of Natural Resources. All bearings, distances and coordinates are based on Louisiana Coordinate System of 1927, (North or South Zone).

NOTE: The above description of the Tract nominated for lease has been provided and corrected, where required, exclusively by the nomination party. Any mineral lease selected from this Tract and awarded by the Louisiana State Mineral and Energy Board shall be without warranty of any kind, either express, implied, or statutory, including, but not limited to, the implied warranties of merchantability and fitness for a particular purpose. Should the mineral lease awarded by the Louisiana State Mineral and Energy Board be subsequently modified, cancelled or abrogated due to the existence of conflicting leases, operating agreements, private claims or other future obligations or conditions which may affect all or any portion of the leased Tract, it shall not relieve the Lessee of the obligation to pay any bonus due thereon to the Louisiana State Mineral and Energy Board, nor shall the Louisiana State Mineral and Energy Board be obligated to refund any consideration paid by the Lessor prior to such modification, cancellation, or abrogation, including, but not limited to, bonuses, rentals and royalties.

NOTE: The State of Louisiana does hereby reserve, and this lease shall be subject to, the imprescriptible right of surface use in the nature of a servitude in favor of the Department of Natural Resources, including its Offices and Commissions, for the sole purpose of implementing, constructing, servicing and maintaining approved coastal zone management and/or restoration projects. Utilization of any and all rights derived under this lease by the mineral lessee, its agents, successors or assigns, shall not interfere with nor hinder the reasonable surface use by the Department of Natural Resources, its Offices or Commissions, as herein above reserved.

NOTE: It appears, according to our records, that a portion of this Tract is located within the restrictive safety fairway area as set out by the Corps

of Engineers, U.S. Army and/or the restrictive anchorage area as set out by the U.S. Coast Guard.

Bidder	Cash Payment	Price/ Acre	Rental	Oil	Gas	Other

