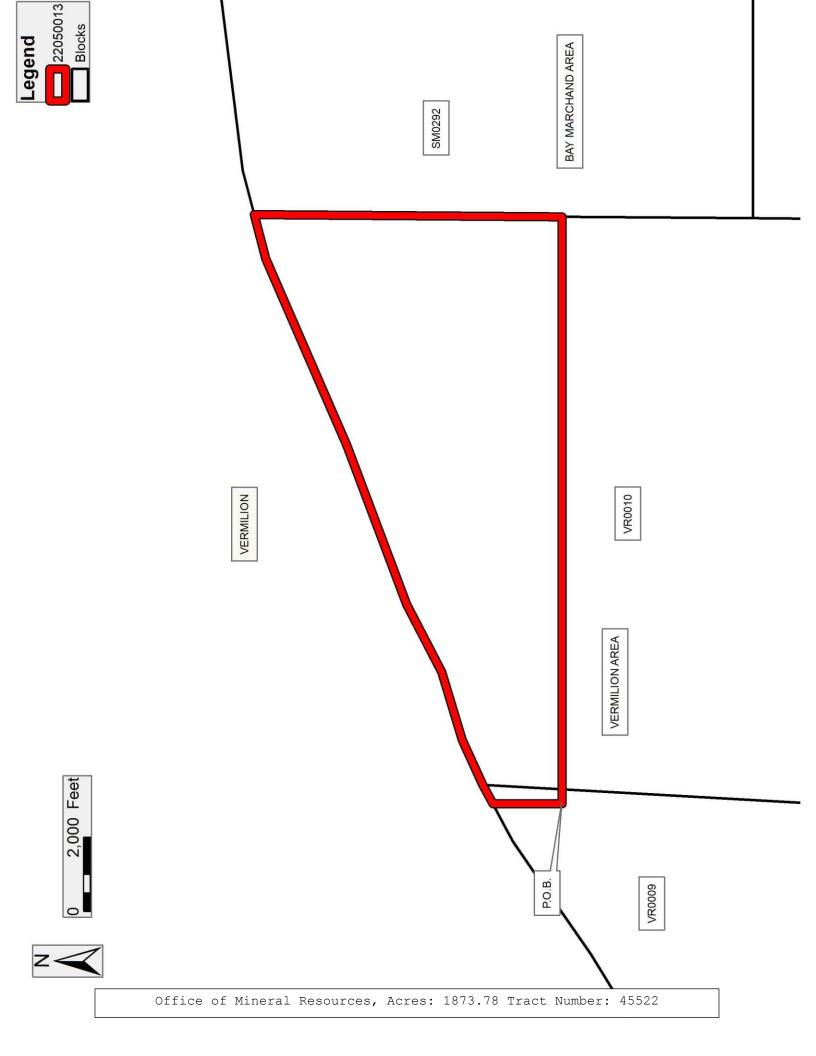
TRACT 45522 - Portion of Block 10, Vermilion Area, Revised, Vermilion Parish, Louisiana

The beds and bottoms of all water bodies belonging to the State of Louisiana located in Block 10, Vermilion Area, Revised, together with any present lands formed by accretion to the shoreline or islands formed therein, located in Vermilion Parish, Louisiana, owned by and not presently under mineral lease as of May 11, 2022, from the State of Louisiana, the geographical area of which is more fully described as follows: Beginning at a point on the West line of Block 10, Vermilion Area, Revised having Coordinates of X =1,721,172.41 and Y = 325,081.82; thence North 1,863.84 feet on the West line of said Block 10 to a point on the Louisiana Coastline, as decreed by the Supreme Court of the United States, as determined by a Special Master appointed therein, in litigation styled United States v. State of Louisiana et al No. 9 Original, in 1975, having Coordinates of X = 1,721,172.41 and Y = 326,945.66; thence along the boundary of said Coastline the following courses: Northeasterly on a straight line to a point having Coordinates of X = 1,721,682.00 and Y = 327,214.00, Northeasterly on a straight line to a point having Coordinates of X = 1,722,884.00 and Y = 327,774.00, Northeasterly on a straight line to a point having Coordinates of X =1,724,713.00 and Y = 328,326.00, Northeasterly on a straight line to a point having Coordinates of X = 1,726,542.00 and Y = 329,268.00, Northeasterly on a straight line to a point having Coordinates of X = 1,730,831.00 and Y =330,886.00, Northeasterly on a straight line to a point having Coordinates of X = 1,735,850.00 and Y = 333,066.00, and Northeasterly on a straight line to the Northeast corner of said Block 10 having Coordinates of X =1,737,042.09 and Y = 333,375.76; thence South 00 degrees 24 minutes 49 seconds West 8,294.16 feet on the East line of said Block 10 to a point having Coordinates of X = 1,736,982.21 and Y = 325,081.82; thence West 15,809.80 feet to the point of beginning, containing approximately 1,873.78 acres, all as more particularly outlined on a plat on file in the Office of Mineral Resources, Department of Natural Resources. All bearings, distances and coordinates are based on Louisiana Coordinate System of 1927, (North or South Zone).

NOTE: The above description of the Tract nominated for lease has been provided and corrected, where required, exclusively by the nomination party. Any mineral lease selected from this Tract and awarded by the Louisiana State Mineral and Energy Board shall be without warranty of any kind, either express, implied, or statutory, including, but not limited to, the implied warranties of merchantability and fitness for a particular purpose. Should the mineral lease awarded by the Louisiana State Mineral and Energy Board be subsequently modified, cancelled or abrogated due to the existence of conflicting leases, operating agreements, private claims or other future obligations or conditions which may affect all or any portion of the leased Tract, it shall not relieve the Lessee of the obligation to pay any bonus due thereon to the Louisiana State Mineral and Energy Board, nor shall the Louisiana State Mineral and Energy Board, nor shall the Louisiana State Mineral and Energy Board be obligated to refund any consideration paid by the Lessor prior to such modification, cancellation, or abrogation, including, but not limited to, bonuses, rentals and royalties.

Applicant: WOODLAND PETROLEUM CORPORATION

Bidder	Cash Payment	Price/ Acre	Rental	Oil	Gas	Other



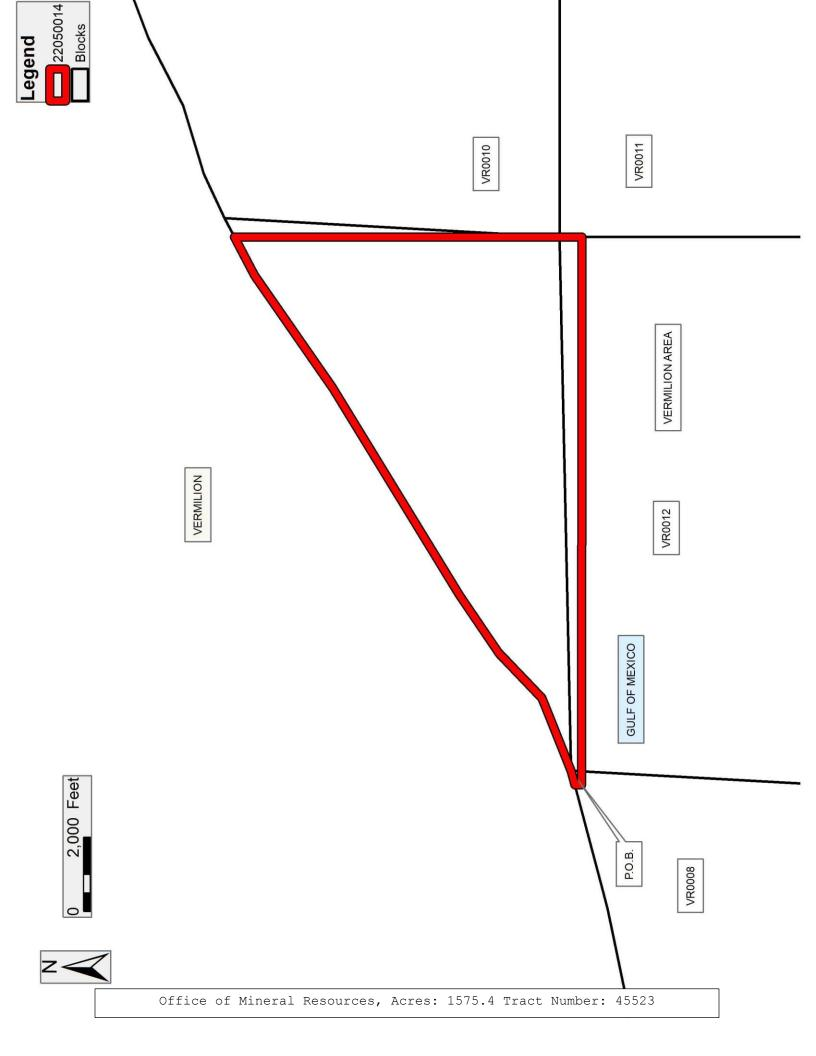
TRACT 45523 - Portion of Block 9, Vermilion Area, Revised, Vermilion Parish, Louisiana

The beds and bottoms of all water bodies belonging to the State of Louisiana located in Block 9, Vermilion Area, Revised, together with any present lands formed by accretion to the shoreline or islands formed therein, located in Vermilion Parish, Louisiana, owned by and not presently under mineral lease as of May 11, 2022, from the State of Louisiana, the geographical area of which is more fully described as follows: Beginning at the Southwest corner of Block 9, Vermilion Area, Revised having Coordinates of X = 1,706,414.36and Y = 317,582.82; thence North 187.45 feet on the West line of said Block 9 to a point on the Louisiana Coastline, as decreed by the Supreme Court of the United States, as determined by a Special Master appointed therein, in litigation styled United States v. State of Louisiana et al No. 9 Original, in 1975, having Coordinates of X = 1,706,414.36 and Y = 317,770.27; thence along the boundary of said Coastline the following courses: Northeasterly on a straight line to a point having Coordinates of X = 1,706,790 and Y =317,870, Northeasterly on a straight line to a point having Coordinates of X = 1,708,756 and Y = 318,661, Northeasterly on a straight line to a point having Coordinates of X = 1,709,968 and Y = 319,818, Northeasterly on a straight line to a point having Coordinates of X = 1,711,532 and Y = 320,881, Northeasterly on a straight line to a point having Coordinates of X =1,717,114 and Y = 324,303, Northeasterly on a straight line to a point having Coordinates of X = 1,720,140 and Y = 326,402, and Northeasterly on a straight line to the Northeast corner of said Block 9 having Coordinates of X = 1,721,172.41 and Y = 326,945.66; thence South 9,362.84 feet on the East line of said Block 9 to its Southeast corner having Coordinates of X = 1,721,172.41and Y = 317,582.82; thence West 14,758.05 feet on the South line of said Block 9 to the point of beginning, containing approximately 1,575.40 acres, all as more particularly outlined on a plat on file in the Office of Mineral Resources, Department of Natural Resources. All bearings, distances and coordinates are based on Louisiana Coordinate System of 1927, (North or South Zone).

NOTE: The above description of the Tract nominated for lease has been provided and corrected, where required, exclusively by the nomination party. Any mineral lease selected from this Tract and awarded by the Louisiana State Mineral and Energy Board shall be without warranty of any kind, either express, implied, or statutory, including, but not limited to, the implied warranties of merchantability and fitness for a particular purpose. Should the mineral lease awarded by the Louisiana State Mineral and Energy Board be subsequently modified, cancelled or abrogated due to the existence of conflicting leases, operating agreements, private claims or other future obligations or conditions which may affect all or any portion of the leased Tract, it shall not relieve the Lessee of the obligation to pay any bonus due thereon to the Louisiana State Mineral and Energy Board, nor shall the Louisiana State Mineral and Energy Board be obligated to refund any consideration paid by the Lessor prior to such modification, cancellation, or abrogation, including, but not limited to, bonuses, rentals and royalties.

Applicant: WOODLAND PETROLEUM CORPORATION

Bidder	Cash Payment	Price/ Acre	Rental	Oil	Gas	Other



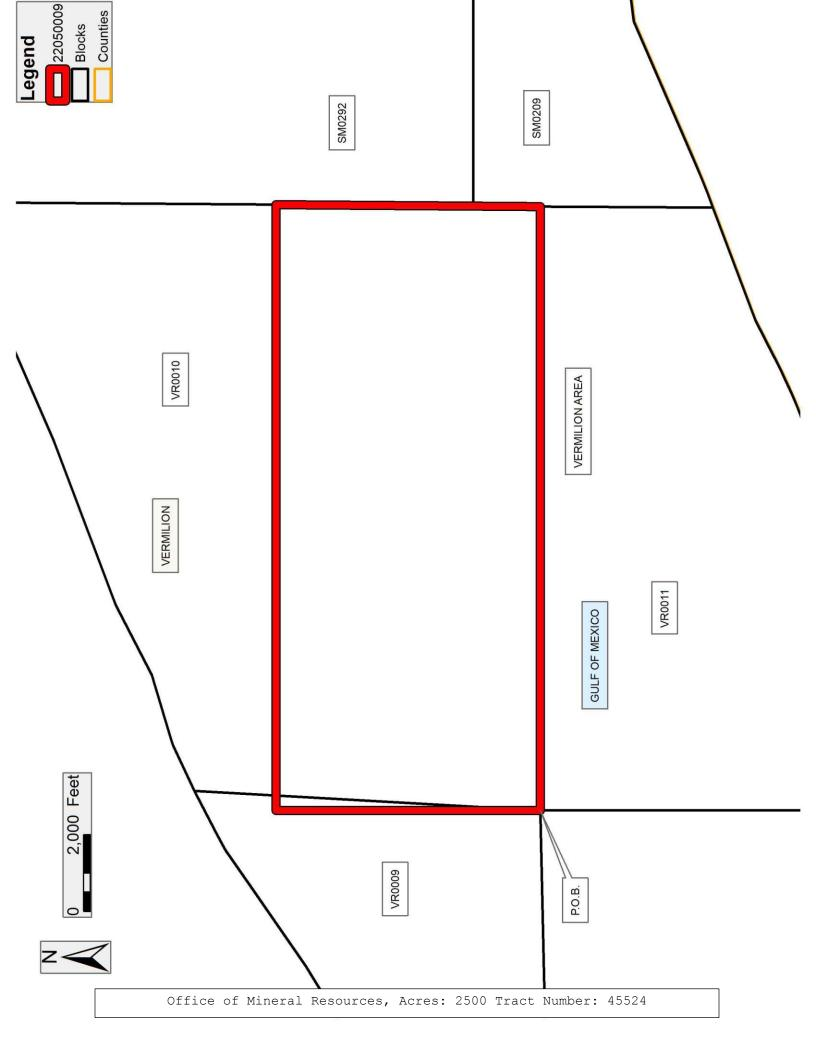
TRACT 45524 - Portion of Block 10, Vermilion Area, Revised, Vermilion Parish, Louisiana

The beds and bottoms of all water bodies belonging to the State of Louisiana located in Block 10, Vermilion Area, Revised, together with any present lands formed by accretion to the shoreline or islands formed therein, located in Vermilion Parish, Louisiana, owned by and not presently under mineral lease as of May 11, 2022, from the State of Louisiana, the geographical area of which is more fully described as follows: Beginning at the Southwest corner of Block 10, Vermilion Area, Revised having Coordinates of X = 1,721,172.41and Y = 318, 182.82; thence North 6,899.00 feet on the West line of said Block 10 to a point having Coordinates of X = 1,721,172.41 and Y = 325,081.82; thence East 15,809.80 feet to a point on the East line of said Block 10 having Coordinates of X = 1,736,982.21 and Y = 325,081.82; thence South 00 degrees 24 minutes 49 seconds West 6,899.18 feet on the East line of said Block 10 to its Southeast corner having Coordinates of X = 1,736,932.41 and Y = 318,182.82; thence West 15,760.00 feet on the South line of said Block 10 to the point of beginning, containing approximately 2,500.00 acres, all as more particularly outlined on a plat on file in the Office of Mineral Resources, Department of Natural Resources. All bearings, distances and coordinates are based on Louisiana Coordinate System of 1927, (North or South Zone).

NOTE: The above description of the Tract nominated for lease has been provided and corrected, where required, exclusively by the nomination party. Any mineral lease selected from this Tract and awarded by the Louisiana State Mineral and Energy Board shall be without warranty of any kind, either express, implied, or statutory, including, but not limited to, the implied warranties of merchantability and fitness for a particular purpose. Should the mineral lease awarded by the Louisiana State Mineral and Energy Board be subsequently modified, cancelled or abrogated due to the existence of conflicting leases, operating agreements, private claims or other future obligations or conditions which may affect all or any portion of the leased Tract, it shall not relieve the Lessee of the obligation to pay any bonus due thereon to the Louisiana State Mineral and Energy Board, nor shall the Louisiana State Mineral and Energy Board be obligated to refund any consideration paid by the Lessor prior to such modification, cancellation, or abrogation, including, but not limited to, bonuses, rentals and royalties.

Applicant: WOODLAND PETROLEUM CORPORATION

Bidder	Cash	Price/	Rental	Oil	Gas	Other
	Payment	Acre				



TRACT 45525 - Portion of Block 8, Vermilion Area, Revised, Vermilion Parish, Louisiana

The beds and bottoms of all water bodies belonging to the State of Louisiana located in Block 8, Vermilion Area, Revised, together with any present lands formed by accretion to the shoreline or islands formed therein, located in Vermilion Parish, Louisiana, owned by and not presently under mineral lease as of May 11, 2022, from the State of Louisiana, the geographical area of which is more fully described as follows: Beginning at the Southwest corner of Block 8 Vermilion Area, Revised having Coordinates of X = 1,691,656.32and Y = 311,024.77; thence North 5,028.64 feet on the West line of said Block 8 to a point on the Louisiana Coastline, as decreed by the Supreme Court of the United States, as determined by a Special Master appointed therein, in litigation styled United States v. State of Louisiana et al No. 9 Original, in 1975, having Coordinates of X = 1,691,656.32 and Y = 316,053.41; thence along the boundary of said Coastline the following courses: Southeasterly on a straight line to a point having Coordinates of X = 1,692,568 and Y =315,990, Southeasterly on a straight line to a point having Coordinates of X = 1,696,359 and Y = 315,965, Northeasterly on a straight line to a point having Coordinates of X = 1,700,680 and Y = 316,390, Northeasterly on a straight line to a point having Coordinates of X = 1,703,080 and Y = 316,885, and Northeasterly on a straight line to the Northeast corner of said Block 8 having Coordinates of X = 1,706,414.36 and Y = 317,770.27; thence South 6,745.50 feet on the East line of said Block 8 to its Southeast corner having Coordinates of X = 1,706,414.36 and Y = 311,024.77; thence West 14,758.04 feet on the South line of said Block 8 to the point of beginning, containing approximately 1,838.45 acres, all as more particularly outlined on a plat on file in the Office of Mineral Resources, Department of Natural Resources. All bearings, distances and coordinates are based on Louisiana Coordinate System of 1927, (North or South Zone).

NOTE: The above description of the Tract nominated for lease has been provided and corrected, where required, exclusively by the nomination party. Any mineral lease selected from this Tract and awarded by the Louisiana State Mineral and Energy Board shall be without warranty of any kind, either express, implied, or statutory, including, but not limited to, the implied warranties of merchantability and fitness for a particular purpose. Should the mineral lease awarded by the Louisiana State Mineral and Energy Board be subsequently modified, cancelled or abrogated due to the existence of conflicting leases, operating agreements, private claims or other future obligations or conditions which may affect all or any portion of the leased Tract, it shall not relieve the Lessee of the obligation to pay any bonus due thereon to the Louisiana State Mineral and Energy Board, nor shall the Louisiana State Mineral and Energy Board be obligated to refund any consideration paid by the Lessor prior to such modification, cancellation, or abrogation, including, but not limited to, bonuses, rentals and royalties.

NOTE: The State of Louisiana does hereby reserve, and this lease shall be subject to, the imprescriptible right of surface use in the nature of a servitude in favor of the Department of Natural Resources, including its

Offices and Commissions, for the sole purpose of implementing, constructing, servicing and maintaining approved coastal zone management and/or restoration projects. Utilization of any and all rights derived under this lease by the mineral lessee, its agents, successors or assigns, shall not interfere with nor hinder the reasonable surface use by the Department of Natural Resources, its Offices or Commissions, as herein above reserved.

Applicant: WOODLAND PETROLEUM CORPORATION

Bidder	Cash	Price/	Rental	Oil	Gas	Other
	Payment	Acre				



TRACT 45526 - Portion of Block 12, Vermilion Area, Revised, Vermilion Parish, Louisiana

The beds and bottoms of all water bodies belonging to the State of Louisiana located in Block 12, Vermilion Area, Revised, together with any present lands formed by accretion to the shoreline or islands formed therein, located in Vermilion Parish, Louisiana, owned by and not presently under mineral lease as of May 11, 2022, from the State of Louisiana, the geographical area of which is more fully described as follows: Beginning at a point on the West line of Block 12, Vermilion Area, Revised having Coordinates of X = 1,706,414.36 and Y = 311,024.77; thence North 6,558.05 feet on the West line of said Block 12 to its Northwest corner having Coordinates of X =1,706,414.36 and Y = 317,582.82; thence East 14,758.05 feet on the North line of said Block 12 to its Northeast corner having Coordinates of X = 1,721,172.41 and Y = 317,582.82; thence South 6,558.05 feet on the East line of said Block 12 to a point having Coordinates of X = 1,721,172.41 and Y =311,024.77; thence West 14,758.05 feet to the point of beginning, containing approximately 2,221.86 acres, all as more particularly outlined on a plat on file in the Office of Mineral Resources, Department of Natural Resources. All bearings, distances and coordinates are based on Louisiana Coordinate System of 1927, (North or South Zone).

NOTE: The above description of the Tract nominated for lease has been provided and corrected, where required, exclusively by the nomination party. Any mineral lease selected from this Tract and awarded by the Louisiana State Mineral and Energy Board shall be without warranty of any kind, either express, implied, or statutory, including, but not limited to, the implied warranties of merchantability and fitness for a particular purpose. Should the mineral lease awarded by the Louisiana State Mineral and Energy Board be subsequently modified, cancelled or abrogated due to the existence of conflicting leases, operating agreements, private claims or other future obligations or conditions which may affect all or any portion of the leased Tract, it shall not relieve the Lessee of the obligation to pay any bonus due thereon to the Louisiana State Mineral and Energy Board, nor shall the Louisiana State Mineral and Energy Board be obligated to refund any consideration paid by the Lessor prior to such modification, cancellation, or abrogation, including, but not limited to, bonuses, rentals and royalties.

Applicant: WOODLAND PETROLEUM CORPORATION

Bidder	Cash	Price/	Rental	Oil	Gas	Other
	Payment	Acre				

