TRACT 41578 - Jefferson and St. Charles Parishes, Louisiana


All of the lands now or formerly constituting the beds and bottoms of all water bodies of every nature and description the title of which vests in the State of Louisiana, together with all islands arising therein and other lands formed by accretion or by reliction, where allowed by law, excepting tax adjudicated lands, and not presently under mineral lease on situated in Jefferson and St. Charles August 11, 2010, Louisiana, and more particularly described as follows: Beginning at a point having Coordinates of X = 2,371,238.09 and Y = 414,000.00; thence South 84 degrees 57 minutes 13 seconds West 18,026.68 feet to a point having Coordinates of X = 2,353,281.28 and Y = 412,414.31; thence South 5,280.00 feet to a point having Coordinates of X = 2,353,281.28 and Y =407,134.31; thence North 84 degrees 52 minutes 13 seconds East 18,029.01 feet to a point having Coordinates of X = 2,371,238.09 and Y = 408,746.28; thence North 5,253.72 feet to the Point of Beginning, LESS AND EXCEPT any portion of the Timken Wildlife Management Area which lies within the above described tract containing approximately 2,134 acres, all particularly outlined on a plat on file in the Office of Mineral Resources, Department of Natural Resources. All bearings, distances and coordinates are based on Louisiana Coordinate System of 1927, (North or South Zone), where applicable.

NOTE: The above description of the Tract nominated for lease has been provided and corrected, where required, exclusively by the nomination party. Any mineral lease selected from this Tract and awarded by the Louisiana State Mineral Board shall be without warranty of any kind, either express, implied, or statutory, including, but not limited to, the implied warranties of merchantability and fitness for a particular purpose. Should the mineral lease awarded by the Louisiana State Mineral Board be subsequently modified, cancelled or abrogated due to existence of conflicting leases, operating agreements, private claims or other future obligations or conditions which may affect all or any portion of the leased Tract, it shall not relieve the Lessee of the obligation to pay any bonus due thereon to the Louisiana State Mineral Board, nor shall the Louisiana State Mineral Board be obligated to refund any consideration paid by the Lessor prior to such modification, cancellation, abrogation, including, but not limited to, bonuses, rentals and royalties.

NOTE: The State of Louisiana does hereby reserve, and this lease shall be subject to, the imprescriptible right of surface use in the nature of a servitude in favor of the Department of Natural Resources, including its Commissions, for purpose of implementing, and the sole constructing, servicing and maintaining approved coastal zone management and/or restoration projects. Utilization of any and all rights derived under this lease by the mineral lessee, its agents, successors or assigns, shall not interfere with nor hinder the reasonable surface use by the Department of Natural Resources, its Offices or Commissions, as herein above reserved.

Applicant: KENTWOOD OIL AND GAS COMPANY

	Bidder	Cash	Price/	Rental	Oil	Gas	Other
		Payment	Acre				
Ī							
Ţ							
ļ							
ł							
		1		1	I	1	



TRACT 41579 - Jefferson Parish, Louisiana

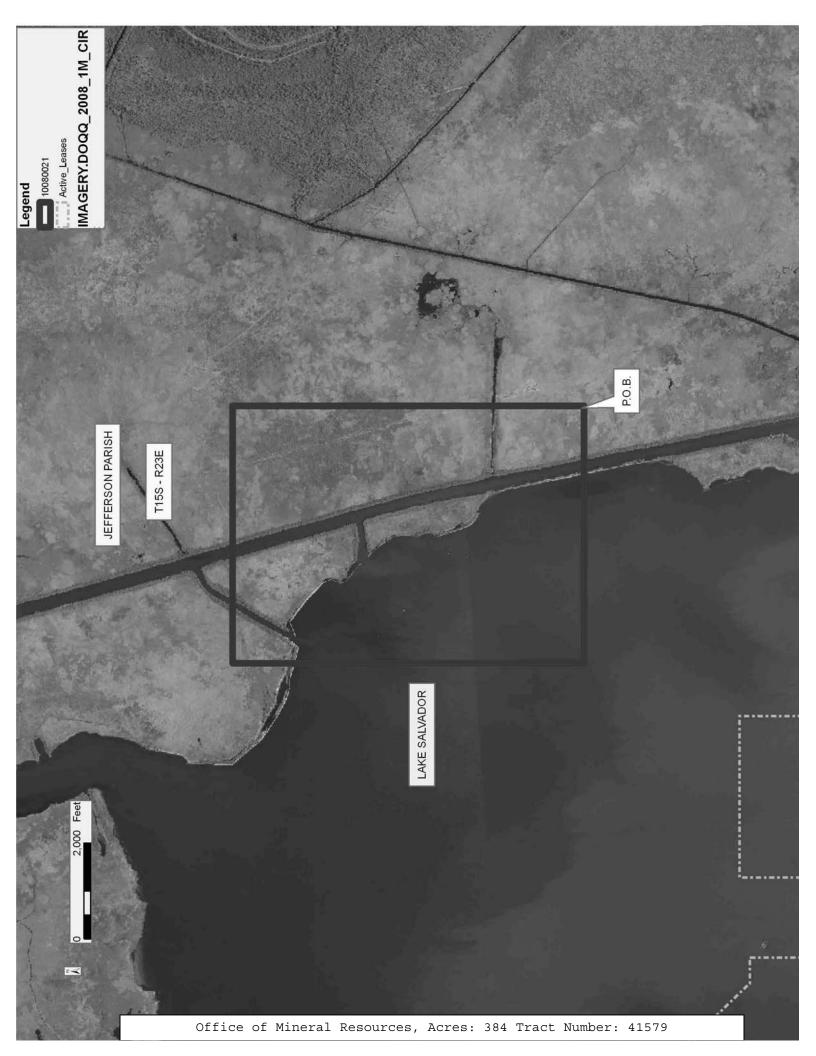
All of the lands now or formerly constituting the beds and bottoms of all water bodies of every nature and description the title of which vests in the State of Louisiana, together with all islands arising therein and other lands formed by accretion or by reliction, where allowed by law, excepting tax adjudicated lands, and not presently under mineral lease on August 11, 2010, situated in Jefferson Parish, Louisiana, and more particularly described as follows: Beginning at a point having Coordinates of X = 2,376,600.00 and Y = 406,680.00; thence West 5,361.91 feet to a point having Coordinates of X = 2,371,238.09 and Y = 406,680.00; thence North 7,320.00 feet to a point having Coordinates of X = 2,371,238.09 and Y = 414,000.00; thence East 5,361.91 feet to a point having Coordinates of X = 2,376,600.00 and Y = 414,000.00; thence South 7,320.00 feet to the Point of Beginning containing approximately 384 acres, all as more particularly outlined on a plat on file in the Office of Mineral Resources, Department of Natural Resources. All bearings, distances and coordinates are based on Louisiana Coordinate System of 1927, (North or South Zone), where applicable.

NOTE: The above description of the Tract nominated for lease has been provided and corrected, where required, exclusively by the nomination party. Any mineral lease selected from this Tract and awarded by the Louisiana State Mineral Board shall be without warranty of any kind, either express, implied, or statutory, including, but not limited to, the implied warranties of merchantability and fitness for a particular purpose. Should the mineral lease awarded by the Louisiana State Mineral Board be subsequently modified, cancelled or abrogated due to existence of conflicting leases, operating agreements, private claims or other future obligations or conditions which may affect all or any portion of the leased Tract, it shall not relieve the Lessee of the obligation to pay any bonus due thereon to the Louisiana State Mineral Board, nor shall the Louisiana State Mineral Board be obligated to refund any consideration paid by the Lessor prior to such modification, cancellation, abrogation, including, but not limited to, bonuses, rentals and royalties.

NOTE: The State of Louisiana does hereby reserve, and this lease shall be subject to, the imprescriptible right of surface use in the nature of a servitude in favor of the Department of Natural Resources, including its Offices and Commissions, for the sole purpose of implementing, constructing, servicing and maintaining approved coastal zone management and/or restoration projects. Utilization of any and all rights derived under this lease by the mineral lessee, its agents, successors or assigns, shall not interfere with nor hinder the reasonable surface use by the Department of Natural Resources, its Offices or Commissions, as herein above reserved.

Applicant: KENTWOOD OIL AND GAS COMPANY

Bidder	Cash	Price/	Rental	Oil	Gas	Other
	Payment	Acre				



TRACT 41580 - Jefferson Parish, Louisiana

All of the lands now or formerly constituting the beds and bottoms of all water bodies of every nature and description the title of which vests in the State of Louisiana, together with all islands arising therein and other lands formed by accretion or by reliction, where allowed by law, excepting tax adjudicated lands, and not presently under mineral lease on August 11, 2010, situated in Jefferson Parish, Louisiana, and more particularly described as follows: Beginning at a point having Coordinates of X = 2,376,600.00 and Y = 406,680.00; thence South 18,480.00 feet to a point having Coordinates of X = 2,376,600.00 and Y = 388,200.00; thence West 5,361.91 feet to a point having Coordinates of X = 2,371,238.09 and Y= 388,200.00; thence North 18,480.00 feet to a point having Coordinates of X = 2,371,238.09 and Y = 406,680.00; thence East 5,361.91 feet to the Point of Beginning containing approximately 1,607 acres, all as more particularly outlined on a plat on file in the Office of Mineral Resources, Department of Natural Resources. All bearings, distances and coordinates are based on Louisiana Coordinate System of 1927, (North or South Zone), where applicable.

NOTE: The above description of the Tract nominated for lease has been provided and corrected, where required, exclusively by the nomination party. Any mineral lease selected from this Tract and awarded by the Louisiana State Mineral Board shall be without warranty of any kind, either express, implied, or statutory, including, but not limited to, the implied warranties of merchantability and fitness for a particular purpose. Should the mineral lease awarded by the Louisiana State Mineral Board be subsequently modified, cancelled or abrogated due to existence of conflicting leases, operating agreements, private claims or other future obligations or conditions which may affect all or any portion of the leased Tract, it shall not relieve the Lessee of the obligation to pay any bonus due thereon to the Louisiana State Mineral Board, nor shall the Louisiana State Mineral Board be obligated to refund any consideration paid by the Lessor prior to such modification, cancellation, abrogation, including, but not limited to, bonuses, rentals and royalties.

NOTE: The State of Louisiana does hereby reserve, and this lease shall be subject to, the imprescriptible right of surface use in the nature of a servitude in favor of the Department of Natural Resources, including its and Commissions, for the sole purpose of implementing, constructing, servicing and maintaining approved coastal zone management and/or restoration projects. Utilization of any and all rights derived under this lease by the mineral lessee, its agents, successors or assigns, shall not interfere with nor hinder the reasonable surface use by the Department of Natural Resources, its Offices or Commissions, as herein above reserved.

Applicant: KENTWOOD OIL AND GAS COMPANY

	Bidder	Cash	Price/	Rental	Oil	Gas	Other
		Payment	Acre				
Ī							
Ţ							
ļ							
ł							
		1		1	I	1	



TRACT 41581 - Vermilion Parish, Louisiana

All of the lands now or formerly constituting the beds and bottoms of all water bodies of every nature and description the title of which vests in the State of Louisiana, together with all islands arising therein and other lands formed by accretion or by reliction, where allowed by law, excepting tax adjudicated lands, and not presently under mineral lease on 2010, situated in Vermilion Parish, Louisiana, and more particularly described as follows: Beginning at a point having Coordinates of X = 1,638,100.00 and Y = 328,625.70; thence South 1,859.29 feet to a point on the Louisiana Coastline, as decreed by the Supreme Court of the United States, as determined by a Special Master appointed therein, litigation styled United States v. State of Louisiana et al No. Original, in 1975, having Coordinates of X = 1,638,100.00 and Y thence along said Coastline following the Northwesterly on a straight line to a point having Coordinates of X = 1,629,147 and Y = 327,939, and Northwesterly approximately 769 feet on a straight line to a point on the Eastern boundary of the Rockefeller Wildlife Refuge and Game Preserve; thence Northerly approximately 1,898 feet along the boundary of said Rockefeller Wildlife Refuge and Game Preserve to the point of intersection with a line having a bearing of North 82 degrees 28 minutes 55 seconds West, commencing at a point having Coordinates of X = 1,638,100.00 and Y = 328,625.70; thence South 82 degrees 28 minutes 55 seconds East approximately 9,792 feet to the point of beginning, containing approximately 195 acres, all as more particularly outlined on a plat on file in the Office of Mineral Resources, Department of Natural Resources. All bearings, distances and coordinates are based on Louisiana Coordinate System of 1927, (North or South Zone), applicable.


NOTE: The above description of the Tract nominated for lease has been provided and corrected, where required, exclusively by the nomination party. Any mineral lease selected from this Tract and awarded by the Louisiana State Mineral Board shall be without warranty of any kind, either express, implied, or statutory, including, but not limited to, the implied warranties of merchantability and fitness for a particular purpose. Should the mineral lease awarded by the Louisiana State Mineral Board be subsequently modified, cancelled or abrogated due existence of conflicting leases, operating agreements, private claims or other future obligations or conditions which may affect all or any portion of the leased Tract, it shall not relieve the Lessee of the obligation to pay any bonus due thereon to the Louisiana State Mineral Board, nor shall the Louisiana State Mineral Board be obligated to refund any consideration such modification, cancellation, paid by the Lessor prior to abrogation, including, but not limited to, bonuses, rentals and royalties.

NOTE: The State of Louisiana does hereby reserve, and this lease shall be subject to, the imprescriptible right of surface use in the nature of a servitude in favor of the Department of Natural Resources, including its Offices and Commissions, for the sole purpose of implementing,

constructing, servicing and maintaining approved coastal zone management and/or restoration projects. Utilization of any and all rights derived under this lease by the mineral lessee, its agents, successors or assigns, shall not interfere with nor hinder the reasonable surface use by the Department of Natural Resources, its Offices or Commissions, as herein above reserved.

Applicant: PATRICK L. DONOHUE PETROLEUM PROPERTIES, INC.

Bidder	Cash	Price/	Rental	Oil	Gas	Other
	Payment	Acre				



TRACT 41582 - Vermilion Parish, Louisiana

All of the lands now or formerly constituting the beds and bottoms of all water bodies of every nature and description the title of which vests in the State of Louisiana, together with all islands arising therein and other lands formed by accretion or by reliction, where allowed by law, excepting tax adjudicated lands, and not presently under mineral lease on August 11, 2010, situated in Vermilion Parish, Louisiana, and more particularly described as follows: Beginning at a point having Coordinates X = 1,638,100.00 and Y = 328,625.70; thence South 82 degrees 28 minutes 08 seconds East 9,362.93 feet to a point having Coordinates X = 1,647,382.17and Y = 327,398.56; thence South 2,193.95 feet to a point on the Louisiana Coastline, as decreed by the Supreme Court of the United States, determined by a Special Master appointed therein, in litigation styled United States v. State of Louisiana et al No. 9 Original, in 1975, having Coordinates of X = 1,647,382.17 and Y = 325,204.61; thence Northwesterly on a straight line to a point having Coordinates X = 1,639,027 and Y = 1,639,027326,645; thence Northwesterly on a straight line to a point having Coordinates X = 1,638,100.00 and Y = 326,766.41; thence North 1,859.29 feet to the point of beginning, containing approximately 103 acres, all as more particularly outlined on a plat on file in the Office of Mineral Resources, Department of Natural Resources. All bearings, distances and coordinates are based on Louisiana Coordinate System of 1927, (North or South Zone), where applicable.


NOTE: The above description of the Tract nominated for lease has been provided and corrected, where required, exclusively by the nomination party. Any mineral lease selected from this Tract and awarded by the Louisiana State Mineral Board shall be without warranty of any kind, either express, implied, or statutory, including, but not limited to, the implied warranties of merchantability and fitness for a particular purpose. Should the mineral lease awarded by the Louisiana State Mineral Board be subsequently modified, cancelled or abrogated due to existence of conflicting leases, operating agreements, private claims or other future obligations or conditions which may affect all or any portion of the leased Tract, it shall not relieve the Lessee of the obligation to pay any bonus due thereon to the Louisiana State Mineral Board, nor shall the Louisiana State Mineral Board be obligated to refund any consideration such modification, cancellation, paid by the Lessor prior to abrogation, including, but not limited to, bonuses, rentals and royalties.

NOTE: The State of Louisiana does hereby reserve, and this lease shall be subject to, the imprescriptible right of surface use in the nature of a servitude in favor of the Department of Natural Resources, including its Offices and Commissions, for the sole purpose of implementing, constructing, servicing and maintaining approved coastal zone management and/or restoration projects. Utilization of any and all rights derived under this lease by the mineral lessee, its agents, successors or assigns, shall not interfere with nor hinder the reasonable surface use by the

Department of Natural Resources, its Offices or Commissions, as herein above reserved.

Applicant: PATRICK L. DONOHUE PETROLEUM PROPERTIES, INC.

Bidder	Cash	Price/	Rental	Oil	Gas	Other
	Payment	Acre				



TRACT 41583 - Vermilion Parish, Louisiana

All of the lands now or formerly constituting the beds and bottoms of all water bodies of every nature and description the title of which vests in the State of Louisiana, together with all islands arising therein and other lands formed by accretion or by reliction, where allowed by law, excepting tax adjudicated lands, and not presently under mineral lease on August 11, 2010, situated in Vermilion Parish, Louisiana, and more particularly described as follows: Beginning at a point having Coordinates of X = 1,647,382.17 and Y = 326,113.64; thence East 14,758.05 feet to a point having Coordinates of X = 1,662,140.22 and Y = 326,113.64; thence South 3,410.80 feet to a point on the Louisiana Coastline, as decreed by the Supreme Court of the United States, as determined by a Special Master appointed therein, in litigation styled United States v. State of Louisiana et al No. 9 Original, in 1975, having Coordinates of X = 1,662,140.22 and Y = 322,702.84; thence along said Coastline the following courses: Northwesterly on a straight line to a point having Coordinates of X = 1,659,960 and Y = 323,169, Southwesterly on a straight line to a point having Coordinates of X = 1,658,887 and Y = 323,134, Northwesterly on a straight line to a point having Coordinates of X = 1,657,050 and Y =323,540, Southwesterly on a straight line to a point having Coordinates of X = 1,655,896 and Y = 323,305, Northwesterly on a straight line to a point having Coordinates of X = 1,653,430 and Y = 323,751, Northwesterly on a straight line to a point having Coordinates of X = 1,651,294 and Y = 1,651,294324,333, Northwesterly on a straight line to a point having Coordinates of X = 1,650,220 and Y = 324,644, Northwesterly on a straight line to a point having Coordinates of X = 1,649,308 and Y = 324,684, Northwesterly on a straight line to a point having Coordinates of X = 1,648,656 and Y = 1,648,656324,985 and Northwesterly on a straight line to a point having Coordinates of X = 1,647,382.17 and Y = 325,204.61; thence North 909.03 feet to the point of beginning, containing approximately 109 acres, all as more particularly outlined on a plat on file in the Office of Mineral Resources, Department of Natural Resources. All bearings, distances and coordinates are based on Louisiana Coordinate System of 1927, (North or South Zone), where applicable.

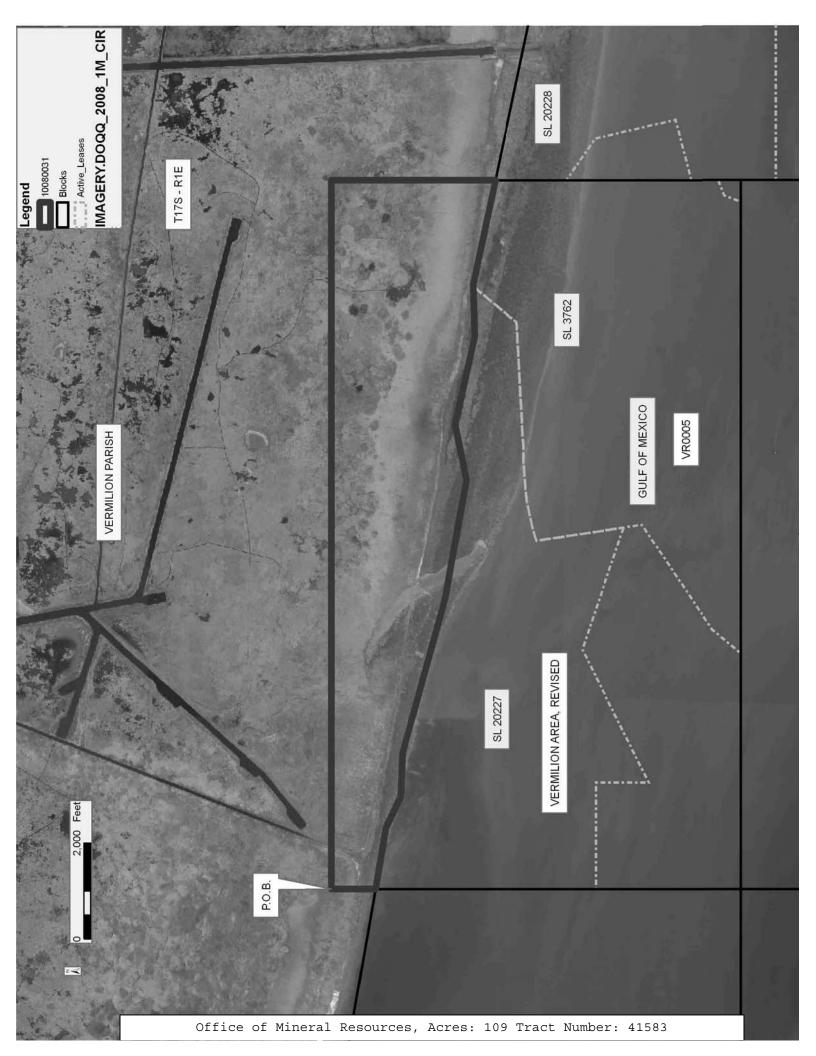
NOTE: The above description of the Tract nominated for lease has been provided and corrected, where required, exclusively by the nomination party. Any mineral lease selected from this Tract and awarded by the Louisiana State Mineral Board shall be without warranty of any kind, either express, implied, or statutory, including, but not limited to, the implied warranties of merchantability and fitness for a particular purpose. Should the mineral lease awarded by the Louisiana State Mineral Board be subsequently modified, cancelled or abrogated due to the existence of conflicting leases, operating agreements, private claims or other future obligations or conditions which may affect all or any portion of the leased Tract, it shall not relieve the Lessee of the obligation to pay any bonus due thereon to the Louisiana State Mineral Board, nor shall the Louisiana State Mineral Board be obligated to refund any consideration

paid by the Lessor prior to such modification, cancellation, or abrogation, including, but not limited to, bonuses, rentals and royalties.

NOTE: The State of Louisiana does hereby reserve, and this lease shall be subject to, the imprescriptible right of surface use in the nature of a servitude in favor of the Department of Natural Resources, including its Offices and Commissions, for the sole purpose of implementing, constructing, servicing and maintaining approved coastal zone management and/or restoration projects. Utilization of any and all rights derived under this lease by the mineral lessee, its agents, successors or assigns, shall not interfere with nor hinder the reasonable surface use by the Department of Natural Resources, its Offices or Commissions, as herein above reserved.

Applicant: THEOPHILUS OIL, GAS & LAND SERVICES, LLC

Bidder	Cash	Price/	Rental	Oil	Gas	Other
	Payment	Acre				



TRACT 41584 - Vermilion Parish, Louisiana

All of the lands now or formerly constituting the beds and bottoms of all water bodies of every nature and description the title of which vests in the State of Louisiana, together with all islands arising therein and other lands formed by accretion or by reliction, where allowed by law, excepting tax adjudicated lands, and not presently under mineral lease on 2010, situated in Vermilion Parish, Louisiana, and more August 11, particularly described as follows: Beginning at a point having Coordinates of X = 1,662,140.22 and Y = 326,113.64; thence East 14,758.05 feet to a point having Coordinates of X = 1,676,898.27 and Y = 326,113.64; thence South 7,300.00 feet to a point on the Louisiana Coastline, as decreed by the Supreme Court of the United States, as determined by a Special Master appointed therein, in litigation styled United States V. Louisiana et al No. 9 Original, in 1975, having Coordinates of X = 1,676,898.27 and Y = 318,813.64; thence along said Coastline the following courses: Northwesterly on a straight line to a point having Coordinates of X = 1,675,346 and Y = 319,196, Northwesterly on a straight line to a point having Coordinates of X = 1,671,018 and Y = 320,396, Northwesterly on a straight line to a point having Coordinates of X = 1,669,012 and Y = 1,669,012321,069, Northwesterly on a straight line to a point having Coordinates of X = 1,667,091 and Y = 321,595, Northwesterly on a straight line to a point having Coordinates of X = 1,665,833 and Y = 321,916, Northwesterly on a straight line to a point having Coordinates of X = 1,663,290 and Y = 1,663,290322,457 and Northwesterly on a straight line to a point having Coordinates of X = 1,662,140.22 and Y = 322,702.84; thence North 3,410.80 feet to the point of beginning, containing approximately 257 acres, all as more particularly outlined on a plat on file in the Office of Mineral Resources, Department of Natural Resources. All bearings, distances and coordinates are based on Louisiana Coordinate System of 1927, (North or South Zone), where applicable.


NOTE: The above description of the Tract nominated for lease has been provided and corrected, where required, exclusively by the nomination party. Any mineral lease selected from this Tract and awarded by the Louisiana State Mineral Board shall be without warranty of any kind, either express, implied, or statutory, including, but not limited to, the implied warranties of merchantability and fitness for a particular purpose. Should the mineral lease awarded by the Louisiana State Mineral Board be subsequently modified, cancelled or abrogated due existence of conflicting leases, operating agreements, private claims or other future obligations or conditions which may affect all or any portion of the leased Tract, it shall not relieve the Lessee of the obligation to pay any bonus due thereon to the Louisiana State Mineral Board, nor shall the Louisiana State Mineral Board be obligated to refund any consideration paid by the Lessor prior to such modification, cancellation, abrogation, including, but not limited to, bonuses, rentals and royalties.

NOTE: The State of Louisiana does hereby reserve, and this lease shall be subject to, the imprescriptible right of surface use in the nature of a

servitude in favor of the Department of Natural Resources, including its Offices and Commissions, for the sole purpose of implementing, constructing, servicing and maintaining approved coastal zone management and/or restoration projects. Utilization of any and all rights derived under this lease by the mineral lessee, its agents, successors or assigns, shall not interfere with nor hinder the reasonable surface use by the Department of Natural Resources, its Offices or Commissions, as herein above reserved.

Applicant: THEOPHILUS OIL, GAS & LAND SERVICES, LLC

Bidder	Cash	Price/	Rental	Oil	Gas	Other
	Payment	Acre				



TRACT 41585 - Plaquemines Parish, Louisiana

All of the lands now or formerly constituting the beds and bottoms of all water bodies of every nature and description the title of which vests in the State of Louisiana, together with all islands arising therein and other lands formed by accretion or by reliction, where allowed by law, excepting tax adjudicated lands, and not presently under mineral lease on August 11, 2010, situated in Plaguemines Parish, Louisiana, and more particularly described as follows: Beginning at a point on the Western boundary of State Lease No. 2485, as amended, having Coordinates of X = 2,652,240.00 and Y = 161,600.00; thence along the boundary of said State Lease No. 2485 the following courses: South 30 degrees 00 minutes 00 seconds West 10,882.79 feet to its Southwest corner having Coordinate of X = 2,646,798.60 and Y = 152,175.23 and North 88 degrees 59 minutes 23 seconds East approximately 1,912 feet to a point of intersection with the Western boundary of State Lease No. 1924; thence Southwesterly along the meanders of the Western boundary of said State Lease No. 1924 to a point intersection with an East-West line having a Coordinate of Y 149,119.30; thence West approximately 1,908 feet along said line to a point on the Eastern boundary of Operating Agreement No. 0001 having a Coordinate of Y = 149,119.30; thence along the boundary of said Operating Agreement No. 0001 the following: Northeasterly approximately 261 feet; Northerly approximately 2,770 feet; Westerly approximately 1,092 feet and Northerly approximately 177 feet to the Southeast corner of State Lease 451; thence Northerly approximately 10,293 feet along the boundary of said State Lease No. 451 to the Southwest corner of State Lease No. 2484; thence Easterly approximately 7,212 feet along the South boundary of said State Lease No. 2484 to a point of intersection with the Western boundary of said State Lease No. 2485; thence South 60 degrees 00 seconds East approximately 1,790 feet to the point beginning, LESS AND EXCEPT that portion, if any, of Operating Agreement No. 0001, State Lease No. 451, State Lease No. 1924, State No. No. 2484 and State Lease No. 2485, as amended, that may lie within the above described tract, containing approximately 1,550 acres, all particularly outlined on a plat on file in the Office of Mineral Resources, Department of Natural Resources. All bearings, distances and coordinates are based on Louisiana Coordinate System of 1927, (North or South Zone), where applicable.

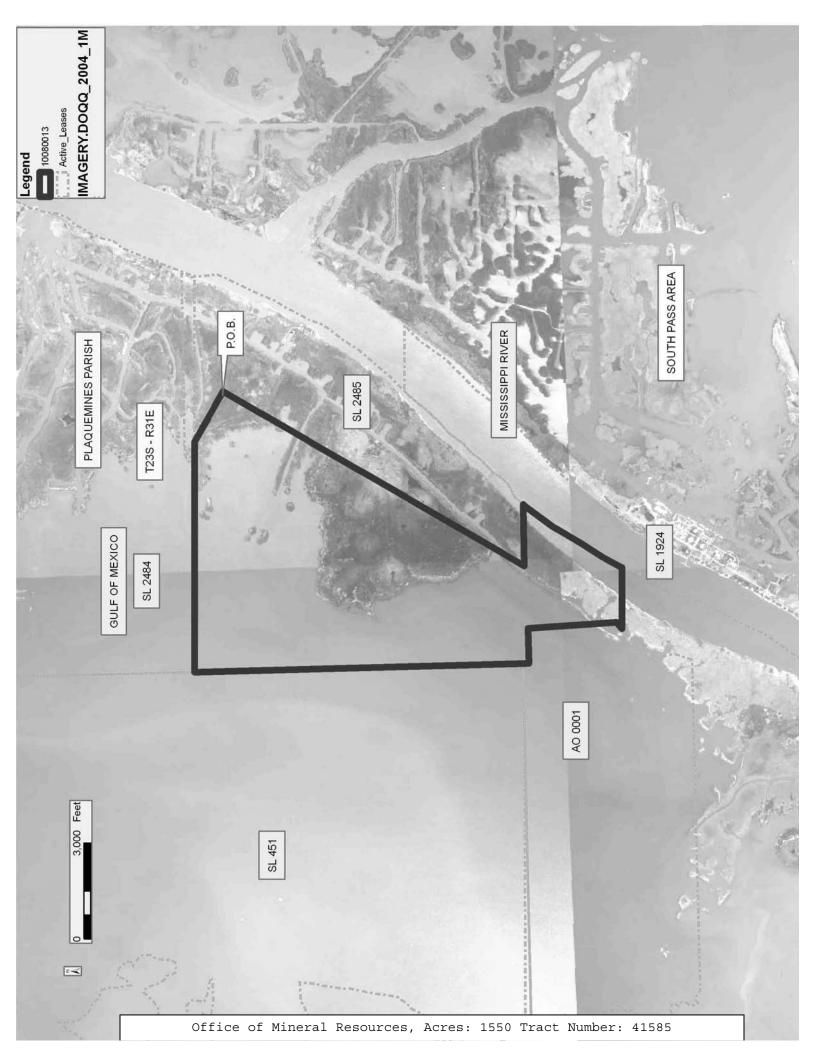
NOTE: The above description of the Tract nominated for lease has been provided and corrected, where required, exclusively by the nomination party. Any mineral lease selected from this Tract and awarded by the Louisiana State Mineral Board shall be without warranty of any kind, either express, implied, or statutory, including, but not limited to, the implied warranties of merchantability and fitness for a particular purpose. Should the mineral lease awarded by the Louisiana State Mineral Board be subsequently modified, cancelled or abrogated due to the existence of conflicting leases, operating agreements, private claims or other future obligations or conditions which may affect all or any portion of the leased Tract, it shall not relieve the Lessee of the obligation to

pay any bonus due thereon to the Louisiana State Mineral Board, nor shall the Louisiana State Mineral Board be obligated to refund any consideration paid by the Lessor prior to such modification, cancellation, or abrogation, including, but not limited to, bonuses, rentals and royalties.

NOTE: The State of Louisiana does hereby reserve, and this lease shall be subject to, the imprescriptible right of surface use in the nature of a servitude in favor of the Department of Natural Resources, including its Offices and Commissions, for the sole purpose of implementing, constructing, servicing and maintaining approved coastal zone management and/or restoration projects. Utilization of any and all rights derived under this lease by the mineral lessee, its agents, successors or assigns, shall not interfere with nor hinder the reasonable surface use by the Department of Natural Resources, its Offices or Commissions, as herein above reserved.

Applicant: MARK A O'NEAL & ASSOCIATES, INC.

Bidder	Cash	Price/	Rental	Oil	Gas	Other
	Payment	Acre				



TRACT 41586 - Plaquemines Parish, Louisiana

All of the lands now or formerly constituting the beds and bottoms of all water bodies of every nature and description the title of which vests in the State of Louisiana, together with all islands arising therein and other lands formed by accretion or by reliction, where allowed by law, excepting tax adjudicated lands, and not presently under mineral lease on August 11, 2010, situated in Plaguemines Parish, Louisiana, and more particularly described as follows: Beginning at a point said to be on the North boundary of State Lease No. 2227 having Coordinates of 2,639,421.65 and Y = 141,182.00; thence North approximately 5,654 feet to a point on the South boundary of Operating Agreement No. 0001 having a Coordinate of X = 2,639,421.65; thence along the boundary of Operating Agreement No. 0001 the following: Easterly approximately 4,448 feet; Northerly approximately 584 feet; Northwesterly approximately 802 feet and Northeasterly approximately 1,276 feet to a point of intersection with an East-West line having a Coordinate of Y = 149,119.30; thence East approximately 1,908 feet along said line to a point on the Western boundary of State Lease No. 1924 having a Coordinate of Y = 149,119.30; thence Southwesterly along the meanders of the Western boundary of said State Lease No. 1924 to its Southwest corner, also being the Northeast corner of said State Lease No. 2227 having a Coordinate of Y = 141,182.00; thence West approximately 2,831 feet along the North boundary of said State Lease No. 2227 to the point of beginning, LESS AND EXCEPT that portion, if any, of Operating Agreement No. 0001, State Lease No. 1924 and State Lease No. 2227 that may lie within the above described tract, containing approximately 344 acres, all as more particularly outlined on a plat on file in the Office of Mineral Resources, Department of Natural Resources. All bearings, distances and coordinates are based on Louisiana Coordinate System of 1927, (North or South Zone), where applicable.

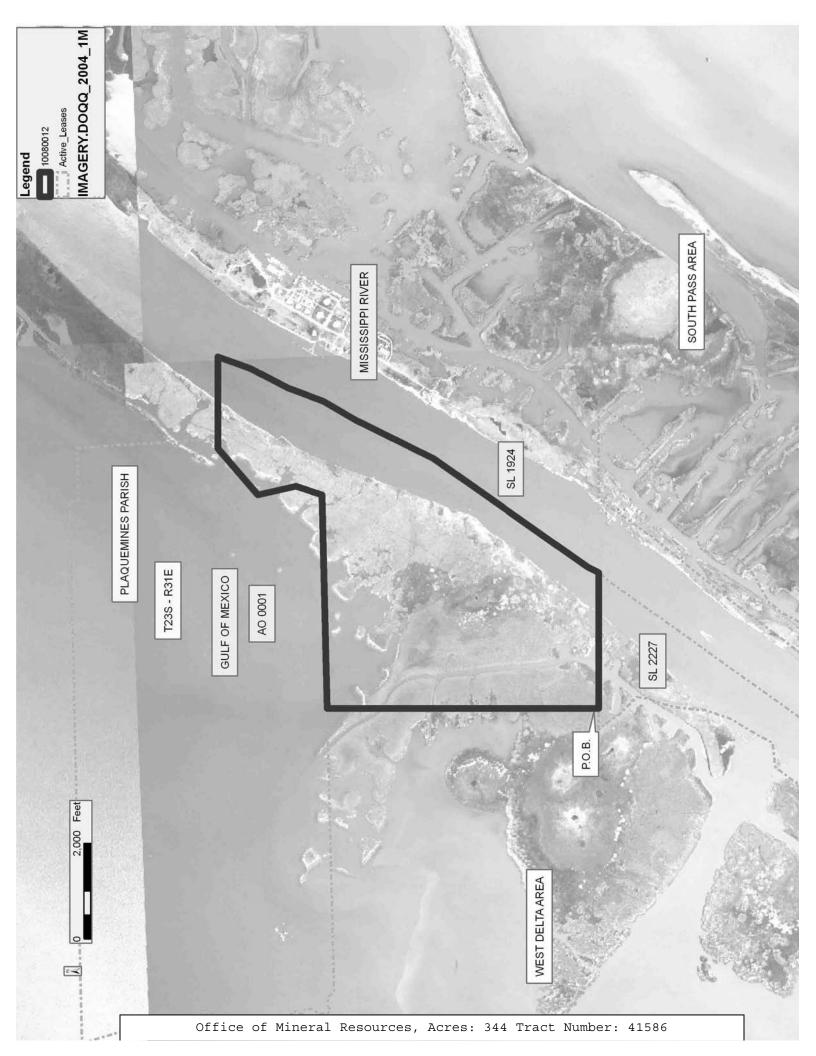
NOTE: The above description of the Tract nominated for lease has been provided and corrected, where required, exclusively by the nomination party. Any mineral lease selected from this Tract and awarded by the Louisiana State Mineral Board shall be without warranty of any kind, either express, implied, or statutory, including, but not limited to, the implied warranties of merchantability and fitness for purpose. Should the mineral lease awarded by the Louisiana State Mineral Board be subsequently modified, cancelled or abrogated due existence of conflicting leases, operating agreements, private claims or other future obligations or conditions which may affect all or any portion of the leased Tract, it shall not relieve the Lessee of the obligation to pay any bonus due thereon to the Louisiana State Mineral Board, nor shall the Louisiana State Mineral Board be obligated to refund any consideration by the Lessor prior to such modification, cancellation, abrogation, including, but not limited to, bonuses, rentals and royalties.

NOTE: The State of Louisiana does hereby reserve, and this lease shall be subject to, the imprescriptible right of surface use in the nature of a servitude in favor of the Department of Natural Resources, including its

Offices and Commissions, for the sole purpose of implementing, constructing, servicing and maintaining approved coastal zone management and/or restoration projects. Utilization of any and all rights derived under this lease by the mineral lessee, its agents, successors or assigns, shall not interfere with nor hinder the reasonable surface use by the Department of Natural Resources, its Offices or Commissions, as herein above reserved.

Applicant: MARK A O'NEAL & ASSOCIATES, INC.

Bidder	Cash	Price/	Rental	Oil	Gas	Other
	Payment	Acre				



TRACT 41587 - Portion of Blocks 54, and 55, West Delta Area, Plaquemines Parish, Louisiana

All of the lands now or formerly constituting the beds and bottoms of all water bodies of every nature and description the title of which vests in the State of Louisiana, together with all islands arising therein and other lands formed by accretion or by reliction, where allowed by law, excepting tax adjudicated lands, and not presently under mineral lease on August 11, 2010, situated in Plaguemines Parish, Louisiana, and more particularly described as follows: Beginning at the Southeast corner of Block 55, West Delta Area, having Coordinates of X = 2,615,927.93 and Y =123,834.20; thence West 458.59 feet along the South line of said Block 55 to a point on the Louisiana Coastline, as decreed by the Supreme Court of the United States, as determined by a Special Master appointed therein, in litigation styled United States v. State of Louisiana et al No. Original, in 1975, having Coordinates of X = 2,615,469.34 and Y123,834.20; thence Northerly along said Louisiana Coastline to a point having Coordinates of X = 2,615,464.59 and Y = 132,174.97; thence East 463.34 feet to a point on the East line of said Block 55, also being a point on the Western boundary of State Lease No. 979, as amended, having Coordinates of X = 2,615,927.93 and Y = 132,174.97; thence along the boundary of said State Lease No. 979 the following courses: South 5,379.72 feet to a point having Coordinates of X = 2,615,927.93 and Y = 126,795.25and East 1,672.07 feet to a point on the Western boundary of State Lease No. 17379, as amended, having Coordinates of X = 2,617,600.00 and Y =126,795.25; thence along the boundary of said State Lease No. 17379 the following courses: South 40 degrees 43 minutes 06 seconds West 1,132.99 feet to a point having Coordinates of X = 2,616,860.90 and Y = 125,936.52and South 48 degrees 44 minutes 04 seconds East 3,187.51 feet to its Southernmost Southwest corner, also being a point on the South line of Block 54, West Delta Area, having Coordinates of X = 2,619,256.83 and Y = 123,834.20; thence West 3,328.90 feet along the South line of said Block 54 to the point of beginning, containing 216.79 acres, all as more particularly outlined on a plat on file in the Office of Mineral Resources, Department of Natural Resources. All bearings, distances and coordinates are based on Louisiana Coordinate System of 1927, (North or South Zone), where applicable.

NOTE: The above description of the Tract nominated for lease has been provided and corrected, where required, exclusively by the nomination party. Any mineral lease selected from this Tract and awarded by the Louisiana State Mineral Board shall be without warranty of any kind, either express, implied, or statutory, including, but not limited to, the implied warranties of merchantability and fitness for a particular purpose. Should the mineral lease awarded by the Louisiana State Mineral Board be subsequently modified, cancelled or abrogated due to the existence of conflicting leases, operating agreements, private claims or other future obligations or conditions which may affect all or any portion of the leased Tract, it shall not relieve the Lessee of the obligation to pay any bonus due thereon to the Louisiana State Mineral Board, nor shall

the Louisiana State Mineral Board be obligated to refund any consideration paid by the Lessor prior to such modification, cancellation, or abrogation, including, but not limited to, bonuses, rentals and royalties.

NOTE: The State of Louisiana does hereby reserve, and this lease shall be subject to, the imprescriptible right of surface use in the nature of a servitude in favor of the Department of Natural Resources, including its and Commissions, for the purpose of sole implementing, constructing, servicing and maintaining approved coastal zone management and/or restoration projects. Utilization of any and all rights derived under this lease by the mineral lessee, its agents, successors or assigns, shall not interfere with nor hinder the reasonable surface use by the Department of Natural Resources, its Offices or Commissions, as herein above reserved.

Applicant: ROBERT A. SCHROEDER, INC.

Bidder	Cash	Price/	Rental	Oil	Gas	Other
	Payment	Acre				

