TRACT 41659 - Plaquemines Parish, Louisiana

All of the lands now or formerly constituting the beds and bottoms of all water bodies of every nature and description as to which title is vested in the State of Louisiana, together with all islands arising therein and other lands formed by accretion or by reliction, where allowed by law, excepting tax adjudicated lands, and not presently under mineral lease on October 13, 2010, situated in Plaquemines Parish, Louisiana, and more particularly described as follows: Beginning at a point having Coordinates of X = 2,527,081.22 and Y = 286,600.00; thence East 10,068.78 feet to a point having Coordinates of X = 2,537,150.00 and Y = 286,600.00; thence South 8,461.90 feet to a point having Coordinates of X = 2,537,150.00 and Y = 278,138.10; thence West 10,068.78 feet to the Northeast corner of State Lease No. 20008 having Coordinates of X = 2,527,081.22 and Y = 278,138.10; thence North 8,461.90 feet to the point of beginning, containing approximately 530 acres, all as more particularly outlined on a plat on file in the Office of Mineral Resources, Department of Natural Resources. All bearings, distances and coordinates are based on Louisiana Coordinate System of 1927, (North or South Zone), where applicable.

NOTE: The above description of the Tract nominated for lease has been provided and corrected, where required, exclusively by the nomination party. Any mineral lease selected from this Tract and awarded by the Louisiana State Mineral and Energy Board shall be without warranty of any kind, either express, implied, or statutory, including, but not limited to, the implied warranties of merchantability and fitness for a particular purpose. Should the mineral lease awarded by the Louisiana State Mineral and Energy Board be subsequently modified, cancelled or abrogated due to the existence of conflicting leases, operating agreements, private claims or other future obligations or conditions which may affect all or any portion of the leased Tract, it shall not relieve the Lessee of the obligation to pay any bonus due thereon to the Louisiana State Mineral and Energy Board, nor shall the Louisiana State Mineral and Energy Board be obligated to refund any consideration paid by the Lessor prior to such modification, cancellation, or abrogation, including, but not limited to, bonuses, rentals and royalties.

NOTE: The State of Louisiana does hereby reserve, and this lease shall be subject to, the imprescriptible right of surface use in the nature of a servitude in favor of the Department of Natural Resources, including its Offices and Commissions, for the sole purpose of implementing, constructing, servicing and maintaining approved coastal zone management and/or restoration projects. Utilization of any and all rights derived under this lease by the mineral lessee, its agents, successors or assigns, shall not interfere with nor hinder the reasonable surface use by the Department of Natural Resources, its Offices or Commissions, as herein above reserved.

Bidder	Cash	Price/	Rental	Oil	Gas	Other
	Payment	Acre				



Office of Mineral Resources, Tract Number: 41659 530 Acres:

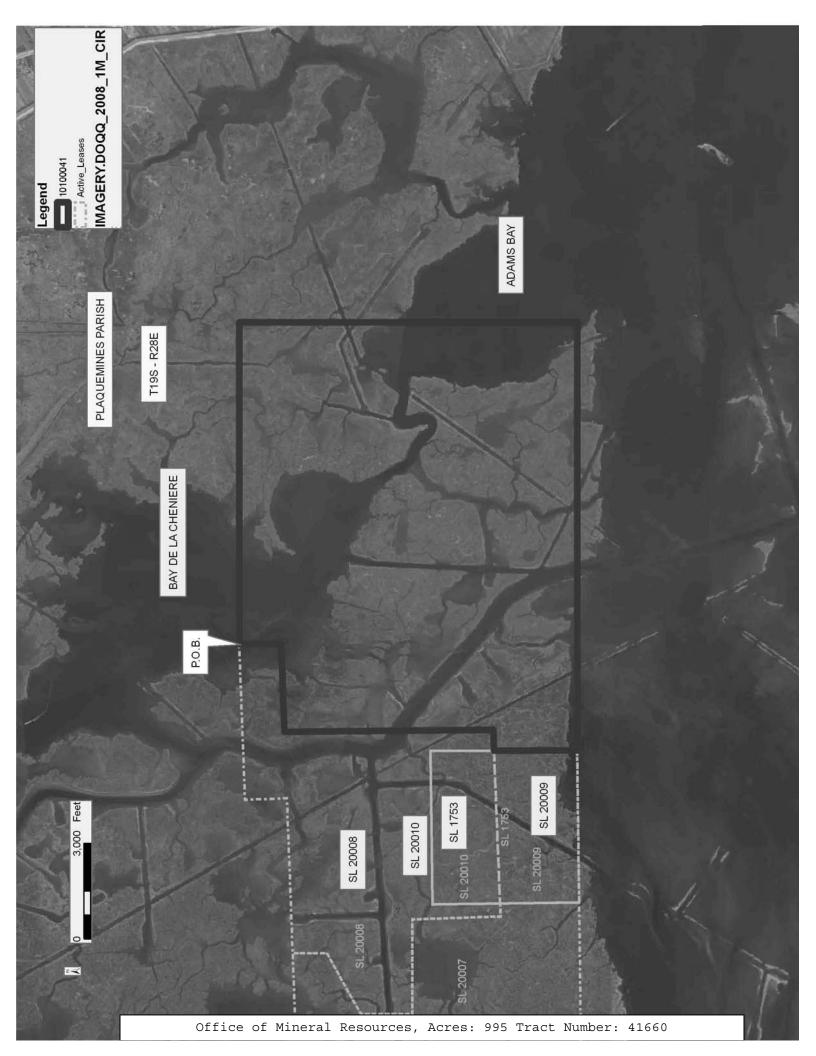
TRACT 41660 - Plaquemines Parish, Louisiana

All of the lands now or formerly constituting the beds and bottoms of all water bodies of every nature and description as to which title is vested in the State of Louisiana, together with all islands arising therein and other lands formed by accretion or by reliction, where allowed by law, excepting tax adjudicated lands, and not presently under mineral lease on October 13, 2010, situated in Plaquemines Parish, Louisiana, and more particularly described as follows: Beginning at the Northeast corner of State Lease No. 20008 having Coordinates of X = 2,527,081.22 and Y = 278,138.10; thence East 10,068.78 feet to a point having Coordinates of X = 2,537,150.00 and Y = 278,138.10; thence South 10,558.46 feet to a point having Coordinates of X = 2,537,150.00 and Y = 267,579.64; thence West 13,373.92 feet to the Southeast corners of State Lease No. 1753 and State Lease No. 20009 having Coordinates of X = 2,523,776.08 and Y = 267,579.64; thence North 00 degrees 08 minutes 10 seconds West 2,607.00 feet along the East boundary of said State Lease No. 1753 and said State Lease No. 20009 to the Northeast corner of said State Lease No. 20009, also being the Southeast corner of State Lease No. 20010 and a corner on the South boundary of said State Lease No. 20008 having Coordinates of X = 2,523,769.88 and Y = 270,186.63; thence along the East boundary of said State Lease No. 20008 the following courses and distances: North 87 degrees 42 minutes 39 seconds East 643.14 feet to a corner having Coordinates of X = 2,524,412.51 and Y = 270,212.32, North 00 degrees 31 minutes 40 seconds West 6,521.61 feet to a corner having Coordinates of X = 2,524,352.44 and Y = 276,733.65, North 87 degrees 52 minutes 22 seconds East 2,774.88 feet to a corner having Coordinates of X = 2,527,125.41 and Y = 276,836.65 and North 01 degrees 56 minutes 41 seconds West 1,302.20 feet to the point of beginning, containing approximately 995 acres, all as more particularly outlined on a plat on file in the Office of Mineral Resources, Department of Natural Resources. All bearings, distances and coordinates are based on Louisiana Coordinate System of 1927, (North or South Zone), where applicable.

NOTE: The above description of the Tract nominated for lease has been provided and corrected, where required, exclusively by the nomination party. Any mineral lease selected from this Tract and awarded by the Louisiana State Mineral and Energy Board shall be without warranty of any kind, either express, implied, or statutory, including, but not limited to, the implied warranties of merchantability and fitness for a particular purpose. Should the mineral lease awarded by the Louisiana State Mineral and Energy Board be subsequently modified, cancelled or abrogated due to the existence of conflicting leases, operating agreements, private claims or other future obligations or conditions which may affect all or any portion of the leased Tract, it shall not relieve the Lessee of the obligation to pay any bonus due thereon to the Louisiana State Mineral and Energy Board, nor shall the Louisiana State Mineral and Energy Board be obligated to refund any consideration paid by the Lessor prior to such modification, cancellation, or abrogation, including, but not limited to, bonuses, rentals and royalties.

NOTE: The State of Louisiana does hereby reserve, and this lease shall be subject to, the imprescriptible right of surface use in the nature of a servitude in favor of the Department of Natural Resources, including its Offices and Commissions, for the sole purpose of implementing, constructing, servicing and maintaining approved coastal zone management and/or restoration projects. Utilization of any and all rights derived under this lease by the mineral lessee, its agents, successors or assigns, shall not interfere with nor hinder the reasonable surface use by the Department of Natural Resources, its Offices or Commissions, as herein above reserved.

Bidder	Cash	Price/	Rental	Oil	Gas	Other
	Payment	Acre				



TRACT 41661 - Lafourche Parish, Louisiana


All of the lands now or formerly constituting the beds and bottoms of all water bodies of every nature and description as to which title is vested in the State of Louisiana, together with all islands arising therein and other lands formed by accretion or by reliction, where allowed by law, excepting tax adjudicated lands, and not presently under mineral lease on October 13, 2010, situated in Lafourche Parish, Louisiana, and more particularly described as follows: Beginning at the Northeast corner of State Lease No. 20067 having Coordinates of X = 2,302,039.34 and Y =273,300.00; thence North 01 degrees 25 minutes 11 seconds West approximately 6,730 feet to a point of intersection with the Southern boundary of the Pointe-aux-Chenes Wildlife Management Area, also being a point on the Southern boundary of State Lease No. 19715; thence Easterly, Northerly and Easterly along the boundary of said Pointe-aux-Chenes Wildlife Management Area and the boundary of said State Lease No. 19715 to its Easternmost Southeast corner, also being the Southernmost Southwest corner of State Lease No. 19713 and the Westernmost Northwest corner of State Lease No. 19701; thence along the boundary of said State Lease No. 19701 the following courses: Southerly approximately 1,367 feet to its Southwest corner having Coordinates of X = 2,307,804.60 and Y = 279,446.33and North 89 degrees 40 minutes 06 seconds East 1,089.78 feet to the Northwest corner of State Lease No. 19531 having Coordinates of X = 2,308,894.36 and Y = 279,452.64; thence along the boundary of said State Lease No. 19531 the following courses: South 3,049.93 feet to a point having Coordinates of X = 2,308,894.36 and Y = 276,402.71; South 73 degrees 56 minutes 13 seconds East 899.29 feet to a point having Coordinates of X = 2,309,758.54 and Y = 276,153.88 and South 35 degrees 30 minutes 54 seconds East 628.33 feet to a point having Coordinates of X = 2,310,123.55 and Y = 275,642.44; thence South 01 degrees 05 minutes 44 seconds East 5,325.37 feet to a point having Coordinates of X = 2,310,225.36 and Y = 270,318.04; thence South 88 degrees 34 minutes 10 seconds West 8,109.63 feet to a point on the East boundary of State Lease No. 20067 having Coordinates of X = 2,302,118.26 and Y = 270,115.59; thence North 01 degrees 25 minutes 11 seconds West 3,185.39 feet along the East boundary of said State Lease No. 20067 to the point of beginning, LESS AND EXCEPT that portion, if any, of State Lease No. 19701, State Lease No. 19713, and State Lease No. 19715 that may lie within the above described tract, ALSO LESS AND EXCEPT that portion, if any, of the Pointeaux-Chenes Wildlife Management Area that may lie within the above described tract, containing approximately 94 acres, all as more particularly outlined on a plat on file in the Office of Mineral Resources, Department of Natural Resources. All bearings, distances and coordinates are based on Louisiana Coordinate System of 1927, (North or South Zone), where applicable.

NOTE: The above description of the Tract nominated for lease has been provided and corrected, where required, exclusively by the nomination party. Any mineral lease selected from this Tract and awarded by the Louisiana State Mineral and Energy Board shall be without warranty of any kind, either express, implied, or statutory, including, but not limited to, the implied warranties of merchantability and fitness for a particular purpose. Should the mineral lease awarded by the Louisiana State Mineral and Energy Board be subsequently modified, cancelled or abrogated due to the existence of conflicting leases, operating agreements, private claims or other future obligations or conditions which may affect all or any portion of the leased Tract, it shall not relieve the Lessee of the obligation to pay any bonus due thereon to the Louisiana State Mineral and Energy Board, nor shall the Louisiana State Mineral and Energy Board be obligated to refund any consideration paid by the Lessor prior to such modification, cancellation, or abrogation, including, but not limited to, bonuses, rentals and royalties.

NOTE: The State of Louisiana does hereby reserve, and this lease shall be subject to, the imprescriptible right of surface use in the nature of a servitude in favor of the Department of Natural Resources, including its Offices and Commissions, for the sole purpose of implementing, constructing, servicing and maintaining approved coastal zone management and/or restoration projects. Utilization of any and all rights derived under this lease by the mineral lessee, its agents, successors or assigns, shall not interfere with nor hinder the reasonable surface use by the Department of Natural Resources, its Offices or Commissions, as herein above reserved.

Applicant: SPECTER EXPLORATION, INC.

Bidder	Cash	Price/	Rental	Oil	Gas	Other
	Payment	Acre				



TRACT 41662 - Plaquemines Parish, Louisiana

All of the lands now or formerly constituting the beds and bottoms of all water bodies of every nature and description as to which title is vested in the State of Louisiana, together with all islands arising therein and other lands formed by accretion or by reliction, where allowed by law, excepting tax adjudicated lands, and not presently under mineral lease on October 13, 2010, situated in Plaquemines Parish, Louisiana, and more particularly described as follows: Beginning at a point within State Lease No. 2104 having Coordinates of X = 2,484,119.99 and Y = 268,349.13; thence Westerly approximately 4,010 feet to a point on the Western boundary of said State Lease No. 2104, also being the Southernmost Southeast corner of State Lease No. 2028, as amended; thence Westerly approximately 4,348 feet along the Southern boundary of said State Lease No. 2028 to the Northernmost Northeast corner of State Lease No. 18907 having Coordinates of X = 2,475,769.50 and Y = 268,239.84; thence South 89 degrees 15 minutes 00 seconds West 945.88 feet along the Northern boundary of said State Lease No. 18907 to its Northernmost Northwest corner having Coordinates of X 2,474,823.70 and Y = 268,227.46; thence South 89 degrees 15 minutes 00 seconds West 1920.01 feet along the Southern boundary of said State Lease No. 2028 to its Southwest corner, also being the Southeast corner of State Lease No. 18148 having Coordinates of X = 2,472,903.86 and Y = 268,202.32;thence Northerly approximately 3,895 feet along the Eastern boundary of said State Lease No. 18148, also being the Western boundary of said State Lease No. 2028 to a point; thence Easterly approximately 7,216 feet to a point being at an internal Southeast corner of said State Lease No. 2028, also being a Northwest corner of said State Lease No. 2104; thence Easterly approximately 4,061 feet along the boundary of said State Lease No. 2028, and said State Lease No. 2104 to a point having a Coordinate of X = 2,484,119.99; thence South approximately 3,895 feet to the point of beginning, LESS AND EXCEPT any portion of the above described tract that may lie within State Lease No. 2104, State Lease No. 2028 and State Lease No. 212, as amended, containing approximately 45 acres, all as more particularly outlined on a plat on file in the Office of Mineral Resources, Department of Natural Resources. All bearings, distances and coordinates are based on Louisiana Coordinate System of 1927, (North or South Zone), where applicable.

NOTE: The above description of the Tract nominated for lease has been provided and corrected, where required, exclusively by the nomination party. Any mineral lease selected from this Tract and awarded by the Louisiana State Mineral and Energy Board shall be without warranty of any kind, either express, implied, or statutory, including, but not limited to, the implied warranties of merchantability and fitness for a particular purpose. Should the mineral lease awarded by the Louisiana State Mineral and Energy Board be subsequently modified, cancelled or abrogated due to the existence of conflicting leases, operating agreements, private claims or other future obligations or conditions which may affect all or any portion of the leased Tract, it shall not relieve the Lessee of the obligation to pay any bonus due thereon to the Louisiana State Mineral and Energy Board, nor shall the Louisiana State Mineral and Energy Board be obligated to refund any consideration paid by the Lessor prior to such modification, cancellation, or abrogation, including, but not limited to, bonuses, rentals and royalties.

NOTE: The State of Louisiana does hereby reserve, and this lease shall be subject to, the imprescriptible right of surface use in the nature of a servitude in favor of the Department of Natural Resources, including its Offices and Commissions, for the sole purpose of implementing, constructing, servicing and maintaining approved coastal zone management and/or restoration projects. Utilization of any and all rights derived under this lease by the mineral lessee, its agents, successors or assigns, shall not interfere with nor hinder the reasonable surface use by the Department of Natural Resources, its Offices or Commissions, as herein above reserved.

Applicant: OIL LAND SERVICES, INC.

Bidder	Cash	Price/	Rental	Oil	Gas	Other
	Payment	Acre				



TRACT 41663 - Plaquemines Parish, Louisiana

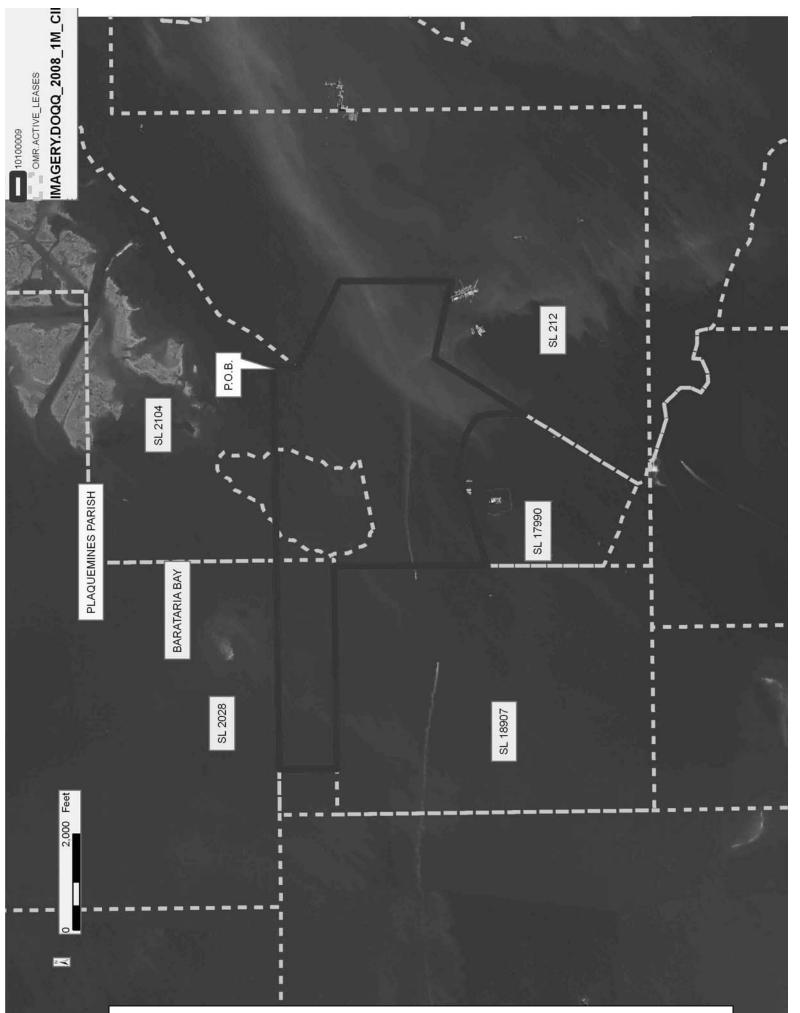
All of the lands now or formerly constituting the beds and bottoms of all water bodies of every nature and description as to which title is vested in the State of Louisiana, together with all islands arising therein and other lands formed by accretion or by reliction, where allowed by law, excepting tax adjudicated lands, and not presently under mineral lease on October 13, 2010, situated in Plaquemines Parish, Louisiana, and more particularly described as follows: Beginning at a point within State Lease No. 2104 having Coordinates of X = 2,484,119.99 and Y = 268,349.13; thence South 499.13 feet to a point being a corner on the Western boundary of State Lease No. 212, as amended; thence along the West line of said State Lease No. 212 the following courses: South 64 degrees 17 minutes 02 seconds East a distance of 2,014.29 feet, South a distance of 2,318.33 feet, North 78 degrees 01 minutes 47 seconds West a distance of 1650.68 feet, and South 31 degrees 34 minutes 53 seconds West a distance of 2,214.44 feet to a point having Coordinates of X = 2,483,160.28 and Y =263,113.52, said point also being on the East line of State Lease No. 17990; thence along the Eastern and Northern boundary of said State Lease No. 17990 the following courses: North 04 degrees 38 minutes 19 seconds East a distance of 176.83 feet, North 00 degrees 33 minutes 26 seconds East a distance of 195.41 feet, North 00 degrees 12 minutes 37 seconds 109.00 feet, North 02 degrees 04 West a distance of minutes 03 seconds West a distance of 110.87 feet, North 04 degrees 11 minutes 43 seconds West a distance of 107.99 feet, North 08 degrees 23 minutes 31 seconds West a distance of 102.09 feet, North 12 degrees 55 minutes 26 seconds West a distance of 91.21 feet, North 21 degrees 08 minutes 19 seconds West a distance of 113.97 feet, North 46 degrees 36 minutes 41 seconds West a distance of 82.98 feet, North 53 degrees 10 minutes 48 seconds West а 69.08 feet, North 57 degrees 12 minutes 50 distance of seconds West а distance of 87.90 feet, North 59 degrees 49 minutes 55 seconds West а 107.45 feet, North 65 degrees 55 minutes 09 seconds West distance of а distance of 103.18 feet, North 70 degrees 46 minutes 13 seconds West а distance of 116.29 feet, North 74 degrees 51 minutes 15 seconds West а 156.54 feet, North 78 degrees 26 minutes 42 seconds West distance of а 169.74 feet, North 81 degrees 35 minutes 53 distance of seconds West а distance of 184.78 feet, North 84 degrees 18 minutes 43 seconds West a distance of 201.79 feet and South 72 degrees 00 minutes 00 seconds West a distance of 1,996.72 feet to a point on the East line of said State Lease 18907 having Coordinates of X = 2,480,000.00 and Y = 263,898.48;No. thence along the East line of said State Lease No. 18907 the following courses: North a distance of 3,188.31 feet to a point having Coordinates of X = 2,480,000.00 and Y = 267,086.79, South 89 degrees 15 minutes 00 seconds West a distance of 4,230.86 feet to a point having Coordinates of X = 2,475,769.50 and Y = 267,031.42 and North a distance of 1,208.42 feet to a point being on the South line of State Lease No. 2028, as amended, also being at the most Northerly Northeast corner of State Lease No. 18907 having Coordinates of X = 2,475,769.50 and Y = 268,239.84; thence Easterly approximately 4,348 feet along the South line of said State Lease No. 2028 to its Southernmost Southeast corner, also being a point on the Western boundary of State Lease No. 2104; thence Easterly approximately 4,010 feet to the point of beginning, LESS AND EXCEPT any portion of the above described tract that may lie within State Lease No. 2104, State Lease No. 2028 and State Lease No. 212, as amended, containing approximately 528 acres, all as more particularly outlined on a plat on file in the Office of Mineral Resources, Department of Natural Resources. All bearings, distances and coordinates are based on Louisiana Coordinate System of 1927, (North or South Zone), where applicable.

NOTE: The above description of the Tract nominated for lease has been provided and corrected, where required, exclusively by the nomination party. Any mineral lease selected from this Tract and awarded by the Louisiana State Mineral and Energy Board shall be without warranty of any kind, either express, implied, or statutory, including, but not limited to, the implied warranties of merchantability and fitness for a particular purpose. Should the mineral lease awarded by the Louisiana State Mineral and Energy Board be subsequently modified, cancelled or abrogated due to the existence of conflicting leases, operating agreements, private claims or other future obligations or conditions which may affect all or any portion of the leased Tract, it shall not relieve the Lessee of the obligation to pay any bonus due thereon to the Louisiana State Mineral and Energy Board, nor shall the Louisiana State Mineral and Energy Board be obligated to refund any consideration paid by the Lessor prior to such modification, cancellation, or abrogation, including, but not limited to, bonuses, rentals and royalties.

NOTE: The State of Louisiana does hereby reserve, and this lease shall be subject to, the imprescriptible right of surface use in the nature of a servitude in favor of the Department of Natural Resources, including its Offices and Commissions, for the sole purpose of implementing, constructing, servicing and maintaining approved coastal zone management and/or restoration projects. Utilization of any and all rights derived under this lease by the mineral lessee, its agents, successors or assigns, shall not interfere with nor hinder the reasonable surface use by the Department of Natural Resources, its Offices or Commissions, as herein above reserved.

Bidder	Cash	Price/	Rental	Oil	Gas	Other
	Payment	Acre				

Applicant: OIL LAND SERVICES, INC.




TRACT 41664 - Plaquemines Parish, Louisiana

All of the lands now or formerly constituting the beds and bottoms of all water bodies of every nature and description as to which title is vested in the State of Louisiana, together with all islands arising therein and other lands formed by accretion or by reliction, where allowed by law, excepting tax adjudicated lands, and not presently under mineral lease on October 13, 2010, situated in Plaquemines Parish, Louisiana, and more particularly described as follows: Beginning at the Southeast corners of State Lease No. 1753 and State Lease No. 20009 having Coordinates of X = 2,523,776.08 and Y = 267,579.64; thence East 13,373.92 feet to a point having Coordinates of X = 2,537,150.00 and Y = 267,579.64; thence South 8,279.64 feet to a point having Coordinates of 2,537,150.00 and Y = 259,300.00; thence West 13,373.92 feet to a point having Coordinates of X = 2,523,776.08 and Y = 259,300.00; thence North 8,279.64 feet to the point containing approximately 2,230 of beginning, acres, all as more particularly outlined on a plat on file in the Office of Mineral Resources, Department of Natural Resources. All bearings, distances and coordinates are based on Louisiana Coordinate System of 1927, (North or South Zone), where applicable.

NOTE: The above description of the Tract nominated for lease has been provided and corrected, where required, exclusively by the nomination party. Any mineral lease selected from this Tract and awarded by the Louisiana State Mineral and Energy Board shall be without warranty of any kind, either express, implied, or statutory, including, but not limited to, the implied warranties of merchantability and fitness for a particular purpose. Should the mineral lease awarded by the Louisiana State Mineral and Energy Board be subsequently modified, cancelled or abrogated due to the existence of conflicting leases, operating agreements, private claims or other future obligations or conditions which may affect all or any portion of the leased Tract, it shall not relieve the Lessee of the obligation to pay any bonus due thereon to the Louisiana State Mineral and Energy Board, nor shall the Louisiana State Mineral and Energy Board be obligated to refund any consideration paid by the Lessor prior to such modification, cancellation, or abrogation, including, but not limited to, bonuses, rentals and royalties.

NOTE: The State of Louisiana does hereby reserve, and this lease shall be subject to, the imprescriptible right of surface use in the nature of a servitude in favor of the Department of Natural Resources, including its Offices and Commissions, for the sole purpose of implementing, constructing, servicing and maintaining approved coastal zone management and/or restoration projects. Utilization of any and all rights derived under this lease by the mineral lessee, its agents, successors or assigns, shall not interfere with nor hinder the reasonable surface use by the Department of Natural Resources, its Offices or Commissions, as herein above reserved.

Bidder	Cash	Price/	Rental	Oil	Gas	Other
	Payment	Acre				



TRACT 41665 - - Lasalle and Rapides Parishes, Louisiana

The State Mineral and Energy Board acting on behalf of the LaSalle and Rapides Parish School Boards, pursuant to Resolution(s) adopted by that (those) body(ies) and in accordance with Louisiana Revised Statutes 30:121-136 and 151-156, as amended, and Article XIV, Section 16(A)(9) and (B) of the Louisiana Constitution of 1974, as same may be continued and promulgated in proper statutory form and, further, amended from time to time, advertises the lands not under mineral lease on October 13, 2010, excluding the beds and bottoms of all navigable water bodies located within the following: All or a portion of Section 16, Township 5 North, Range 3 East in Lasalle and Rapides Parishes, Louisiana, containing approximately **627.37 acres**, all as more particularly outlined on a plat on file in the Office of Mineral Resources, Department of Natural Resources. All bearings, distances and coordinates are based on Louisiana Coordinate System of 1927, (North or South Zone).

NOTE: The above description of the Tract nominated for lease has been provided and corrected, where required, exclusively by the nomination party. Any mineral lease selected from this Tract and awarded by the Louisiana State Mineral and Energy Board shall be without warranty of any kind, either express, implied, or statutory, including, but not limited to, the implied warranties of merchantability and fitness for a particular purpose. Should the mineral lease awarded by the Louisiana State Mineral and Energy Board be subsequently modified, cancelled or abrogated due to the existence of conflicting leases, operating agreements, private claims or other future obligations or conditions which may affect all or any portion of the leased Tract, it shall not relieve the Lessee of the obligation to pay any bonus due thereon to the Louisiana State Mineral and Energy Board, nor shall the Louisiana State Mineral and Energy Board be obligated to refund any consideration paid by the Lessor prior to such modification, cancellation, or abrogation, including, but not limited to, bonuses, rentals and royalties.

NOTE: The mineral lease is located in the Dewey W. Wills WMA under the jurisdiction of the Louisiana Department of Wildlife and Fisheries which has promulgated rules and regulations for the protection of game and wildlife on the aforesaid Tract and, therefore, shall be subject to said rules and regulations, a copy of which shall be attached to the mineral lease. In addition to the specific rules and regulations applicable, the following shall apply regarding operations under this mineral lease:

NOTE: No activities will be allowed without written authorization from the Louisiana Department of Wildlife and Fisheries.

NOTE: Proposed projects will be evaluated on a case by case basis. Modifications to proposed project features including but not limited to access routes, spoil placement, well sites, flowlines and appurtenant structures may be required by the Department of Wildlife and Fisheries. NOTE: Compliance with the said WMA regulations will be required unless otherwise specified by the Department of Wildlife and Fisheries.

NOTE: Compensatory mitigation will be required to offset unavoidable wetland impacts.

NOTE: Removal of all structures, facilities and equipment will be required within 120 days of abandonment unless otherwise agreed to in writing by the Louisiana Department of Wildlife and Fisheries.

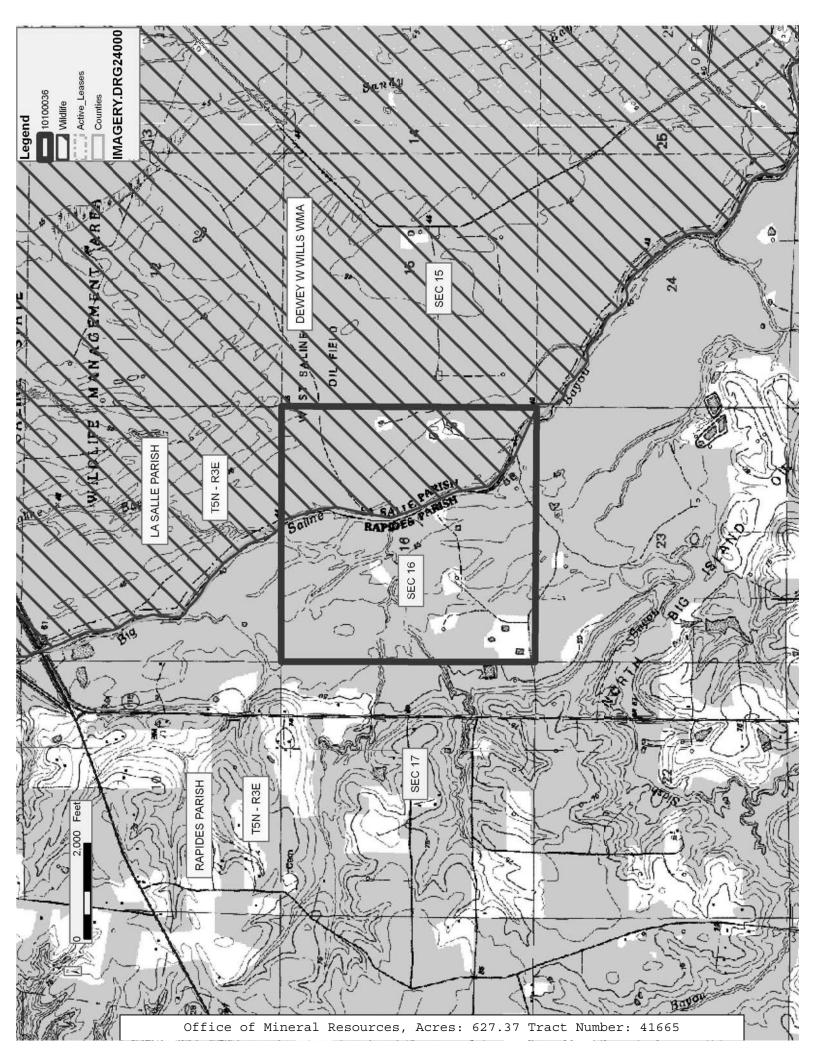
NOTE: No activities will be allowed during the hunting season unless approved by the Department.

NOTE: Prior to submitting applications for wetland permits to Federal and State permitting agencies the leaseholder shall coordinate project details with the Department of Wildlife and Fisheries. Contact person for the Department will be Mike Windham at (504) 284-5268.

NOTE: Lessors acknowledge that said Township 5 North, Range 3 East is located 27.50% in Lasalle Parish, and 72.50% in Rapides Parish, and Lessee is authorized and directed to pay any and all rentals and royalties which may accrue under the terms of this lease to Lessors separately and respectively in the following proportions: LaSalle Parish School Board -27.50% and Rapides Parish School Board - 72.50%, and further, prospective bidders are hereby placed on notice that execution by the State Mineral and Energy Board of oil, gas and mineral leases on behalf of the Lasalle Parish School Board and the Rapides Parish School Board as above set forth on the above described Section 16 shall not be construed as a waiver by the State Mineral and Energy Board of any rights that it may have to lease for and on behalf of the State of Louisiana any navigable water bottoms that might be included within said Section 16.

NOTE: No surface activity on this tract undertaken in conjunction with any operations under any mineral lease given on this tract will be allowed without prior approval of the surface owner and further, no such right of surface use shall be deemed to have been given as part of any mineral lease by the State of Louisiana on this tract.

Bidder	Cash	Price/	Rental	Oil	Gas	Other
	Payment	Acre				



TRACT 41666 - Plaquemines Parish, Louisiana

All of the lands now or formerly constituting the beds and bottoms of all water bodies of every nature and description as to which title is vested in the State of Louisiana, together with all islands arising therein and other lands formed by accretion or by reliction, where allowed by law, excepting tax adjudicated lands, and not presently under mineral lease on October 13, 2010, situated in Plaquemines Parish, Louisiana, and more particularly described as follows: Beginning at a point being at the Southwest corner of State Lease No. 18148 having Coordinates of X = 2,464,446.00 and Y = 268,202.33; thence East along the South line of said State Lease No. 18148 a distance of 8,457.86 feet to its Southeast corner, said point also being the Southwest corner of State Lease No. 2028, having Coordinates of X = 2,472,903.86 and Y = 268,202.32; thence North 89 degrees 15 minutes 00 seconds East along the South line of said State Lease No. 2028 a distance of 1,920.01 feet to the Northwest corner of State Lease No. 18907 having Coordinates of X = 2,474,823.70 and Y = 268,227.46; thence South 00 degrees 16 minutes 31 seconds East a distance of 1,208.37 feet to a point on the West line of said State Lease No. 18907 having Coordinates of X = 2,474,829.51 and Y = 267,019.11; thence South 00 degrees 45 minutes 00 seconds East along the West line of said State Lease No. 18907 a distance of 6,600.00 feet to a point having Coordinates of X = 2,474,915.90 and Y = 260,419.67; thence South 89 degrees 15 minutes 14 seconds West a distance of 10,470.80 feet to a point having Coordinates of X = 2,464,445.99 and Y = 260,283.29; thence North 7,919.04 feet to the point of beginning, **LESS AND EXCEPT** any portion of the above described tract that may lie within State Lease No. 2014 and State Lease No. 2028, containing approximately 1,878.58 acres, all as more particularly outlined on a plat on file in the Office of Mineral Resources, Department of Natural Resources. All bearings, distances and coordinates are based on Louisiana Coordinate System of 1927, (North or South Zone), where applicable.

NOTE: The above description of the Tract nominated for lease has been provided and corrected, where required, exclusively by the nomination party. Any mineral lease selected from this Tract and awarded by the Louisiana State Mineral and Energy Board shall be without warranty of any kind, either express, implied, or statutory, including, but not limited to, the implied warranties of merchantability and fitness for a particular purpose. Should the mineral lease awarded by the Louisiana State Mineral and Energy Board be subsequently modified, cancelled or abrogated due to the existence of conflicting leases, operating agreements, private claims or other future obligations or conditions which may affect all or any portion of the leased Tract, it shall not relieve the Lessee of the obligation to pay any bonus due thereon to the Louisiana State Mineral and Energy Board, nor shall the Louisiana State Mineral and Energy Board be obligated to refund any consideration paid by the Lessor prior to such modification, cancellation, or abrogation, including, but not limited to, bonuses, rentals and royalties.

NOTE: The State of Louisiana does hereby reserve, and this lease shall be subject to, the imprescriptible right of surface use in the nature of a servitude in favor of the Department of Natural Resources, including its Offices and Commissions, for the sole purpose of implementing, constructing, servicing and maintaining approved coastal zone management and/or restoration projects. Utilization of any and all rights derived under this lease by the mineral lessee, its agents, successors or assigns, shall not interfere with nor hinder the reasonable surface use by the Department of Natural Resources, its Offices or Commissions, as herein above reserved.

Applicant: OIL LAND SERVICES, INC.

Bidder	Cash	Price/	Rental	Oil	Gas	Other
	Payment	Acre				

