TRACT 41740 - Cameron Parish, Louisiana

All of the lands now or formerly constituting the beds and bottoms of all water bodies of every nature and description as to which title is vested in the State of Louisiana, together with all islands arising therein and other lands formed by accretion or by reliction, where allowed by law, excepting tax adjudicated lands, and not presently under mineral lease on December 8, 2010, situated in Cameron Parish, Louisiana, and particularly described as follows: Beginning at a point having Coordinates of X = 1,547,683.00 and Y = 455,628.00; thence East 10,639.14 feet to a point on the Western boundary of State Lease No. 18809, as amended having Coordinates of X = 1,558,322.14 and Y = 455,628.00; thence South 39 degrees 11 minutes 19 seconds East 104.24 feet along the boundary of said State Lease No. 18809 to its Southernmost corner, also being the Southwest corner of State Lease No. 19401, as amended having Coordinates of X = 1,558,388.00 and Y = 455,547.21; thence South 39 degrees 11 minutes 19 seconds East 2,218.14 feet along the boundary of said State Lease No. 19401 to a point having Coordinates of X = 1,559,789.59 and Y453,828.00; thence West 12,106.59 feet to a point having Coordinates of X = 1,547,683.00 and Y = 453,828.00; thence North 1,800.00 feet to the point of beginning, containing approximately 469.95 all acres, particularly outlined on a plat on file in the Office of Mineral Resources, Department of Natural Resources. All bearings, distances and coordinates are based on Louisiana Coordinate System of 1927, (North or South Zone), where applicable.

NOTE: The above description of the Tract nominated for lease has been provided and corrected, where required, exclusively by the nomination party. Any mineral lease selected from this Tract and awarded by the Louisiana State Mineral and Energy Board shall be without warranty of any kind, either express, implied, or statutory, including, but not limited to, the implied warranties of merchantability and fitness for a particular purpose. Should the mineral lease awarded by the Louisiana State Mineral and Energy Board be subsequently modified, cancelled or abrogated due to the existence of conflicting leases, operating agreements, private claims or other future obligations or conditions which may affect all or any portion of the leased Tract, it shall not relieve the Lessee of obligation to pay any bonus due thereon to the Louisiana State Mineral and Energy Board, nor shall the Louisiana State Mineral and Energy Board be obligated to refund any consideration paid by the Lessor prior to such modification, cancellation, or abrogation, including, but not limited to, bonuses, rentals and royalties.

NOTE: The State of Louisiana does hereby reserve, and this lease shall be subject to, the imprescriptible right of surface use in the nature of a servitude in favor of the Department of Natural Resources, including its Offices and Commissions, for the sole purpose of implementing, constructing, servicing and maintaining approved coastal zone management and/or restoration projects. Utilization of any and all rights derived under this lease by the mineral lessee, its agents, successors or assigns,

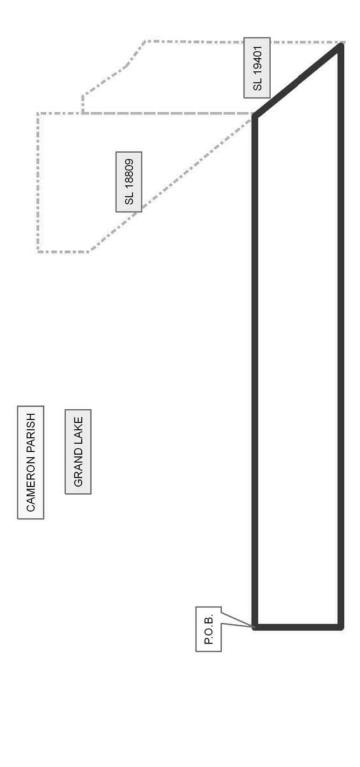
shall not interfere with nor hinder the reasonable surface use by the Department of Natural Resources, its Offices or Commissions, as herein above reserved.

Applicant: MINERAL SERVICES, INC.

Bidder	Cash	Price/	Rental	Oil	Gas	Other
	Payment	Acre				



z



TRACT 41741 - Cameron Parish, Louisiana

All lands, including lands added by accretion and reliction and lands now or formerly constituting the beds and bottoms of all water bodies of every nature and description, owned by and not presently under mineral lease as of December 8, 2010 from the State of Louisiana, situated in Cameron Parish, Louisiana, and being more fully described as follows: Beginning at a point having Coordinates of X = 1,247,871.23 and Y = 402,709.18; thence North 81 degrees 23 minutes 48 seconds East 10,880.48 feet to a point having Coordinates of X = 1,258,629.28 and Y = 404,336.80; thence South 3,500.00 feet to a point on the Louisiana Coastline, as decreed by the Supreme Court of the United States, as determined by a Special Master appointed therein, in litigation styled United States v. Louisiana et al No. 9 Original, in 1975, having Coordinates of X = 1,258,629.28 and Y = 400,836.80; thence along the said Louisiana Coastline following: Southwesterly on a straight line to a point having Coordinates of X = 1,254,211 and Y = 400,226; Southwesterly on a straight line to a point having Coordinates of X = 1,248,971 and Y = 399,421 and Southwesterly on a straight line to a point having Coordinates of X =1,247,871.23 and Y = 399,209.18; thence North 3,500.00 feet to the point of beginning, containing approximately 366 acres, all as more particularly outlined on a plat on file in the Office of Mineral Resources, Department of Natural Resources. All bearings, distances and coordinates are based on Louisiana Coordinate System of 1927, (North or South Zone), applicable.

NOTE: The above description of the Tract nominated for lease has been provided and corrected, where required, exclusively by the nomination party. Any mineral lease selected from this Tract and awarded by the Louisiana State Mineral and Energy Board shall be without warranty of any kind, either express, implied, or statutory, including, but not limited to, the implied warranties of merchantability and fitness for a particular purpose. Should the mineral lease awarded by the Louisiana State Mineral and Energy Board be subsequently modified, cancelled or abrogated due to the existence of conflicting leases, operating agreements, private claims or other future obligations or conditions which may affect all or any portion of the leased Tract, it shall not relieve the Lessee of obligation to pay any bonus due thereon to the Louisiana State Mineral and Energy Board, nor shall the Louisiana State Mineral and Energy Board be obligated to refund any consideration paid by the Lessor prior to such modification, cancellation, or abrogation, including, but not limited to, bonuses, rentals and royalties.

NOTE: The State of Louisiana does hereby reserve, and this lease shall be subject to, the imprescriptible right of surface use in the nature of a servitude in favor of the Department of Natural Resources, including its Offices and Commissions, for the sole purpose of implementing, constructing, servicing and maintaining approved coastal zone management and/or restoration projects. Utilization of any and all rights derived under this lease by the mineral lessee, its agents, successors or assigns,

shall not interfere with nor hinder the reasonable surface use by the Department of Natural Resources, its Offices or Commissions, as herein above reserved.

Applicant: THEOPHILUS OIL, GAS & LAND SERVICES, LLC

Bidder	Cash	Price/	Rental	Oil	Gas	Other
	Payment	Acre				



TRACT 41742 - Cameron Parish, Louisiana

All lands, including lands added by accretion and reliction and lands now or formerly constituting the beds and bottoms of all water bodies of every nature and description, owned by and not presently under mineral lease as of December 8, 2010 from the State of Louisiana, situated in Cameron Parish, Louisiana, and being more fully described as follows: Beginning at the Northeast corner of State Lease No. 19547 having Coordinates of X = 1,237,387.33 and Y = 400,474.62; thence North 77 degrees 58 minutes 04 seconds East 10,719.39 feet to a point having Coordinates of 1,247,871.23 and Y = 402,709.18; thence South 3,500.00 feet to a point on the Louisiana Coastline, as decreed by the Supreme Court of the United States, as determined by a Special Master appointed therein, in litigation styled United States v. State of Louisiana et al No. 9 Original, in 1975, having Coordinates of X = 1,247,871.23 and Y = 399,209.18; thence along the said Louisiana Coastline the following: Southwesterly on a straight line to a point having Coordinates of X = 1,243,670 and Y = 398,400; Southwesterly on a straight line to a point having Coordinates of X = 1,240,260 and Y = 397,840 and Southwesterly on a straight line to the Southeast corner of said State Lease No. 19547 having Coordinates of X = 1,237,387.33 and Y = 397,152.49; thence North 3,322.13 feet along the East boundary of said State Lease No. 19547 to the point of beginning, containing approximately 496 acres, all as more particularly outlined on a plat on file in the Office of Mineral Resources, Department of Natural Resources. All bearings, distances and coordinates are based on Louisiana Coordinate System of 1927, (North or South Zone), where applicable.


NOTE: The above description of the Tract nominated for lease has been provided and corrected, where required, exclusively by the nomination party. Any mineral lease selected from this Tract and awarded by the Louisiana State Mineral and Energy Board shall be without warranty of any kind, either express, implied, or statutory, including, but not limited to, the implied warranties of merchantability and fitness for a particular purpose. Should the mineral lease awarded by the Louisiana State Mineral and Energy Board be subsequently modified, cancelled or abrogated due to the existence of conflicting leases, operating agreements, private claims or other future obligations or conditions which may affect all or portion of the leased Tract, it shall not relieve the Lessee of obligation to pay any bonus due thereon to the Louisiana State Mineral and Energy Board, nor shall the Louisiana State Mineral and Energy Board be obligated to refund any consideration paid by the Lessor prior to such modification, cancellation, or abrogation, including, but not limited to, bonuses, rentals and royalties.

NOTE: The State of Louisiana does hereby reserve, and this lease shall be subject to, the imprescriptible right of surface use in the nature of a servitude in favor of the Department of Natural Resources, including its Offices and Commissions, for the sole purpose of implementing, constructing, servicing and maintaining approved coastal zone management and/or restoration projects. Utilization of any and all rights derived

under this lease by the mineral lessee, its agents, successors or assigns, shall not interfere with nor hinder the reasonable surface use by the Department of Natural Resources, its Offices or Commissions, as herein above reserved.

Applicant: THEOPHILUS OIL, GAS & LAND SERVICES, LLC

Cash	Price/	Rental	Oil	Gas	Other
Payment	Acre				
	Cash Payment				



TRACT 41743 - Vermilion Parish, Louisiana

All of the lands now or formerly constituting the beds and bottoms of all water bodies of every nature and description as to which title is vested in the State of Louisiana, together with all islands arising therein and other lands formed by accretion or by reliction, where allowed by law, excepting tax adjudicated lands, and not presently under mineral lease on December 8, 2010, situated in Vermilion Parish, Louisiana, particularly described as follows: Beginning at a point on the West boundary of State Lease No. 19639 having Coordinates of X = 1,738,858.00and Y = 395,136.28; thence along the boundary of said State Lease No. 19639 the following courses: South 1,776.28 feet to a point having Coordinates of X = 1,738,858.00 and Y = 393,360.00 and East 1,763.00 feet to a point having Coordinates of X = 1,740,621.00 and Y = 393,360.00; South 3,260.00 feet to a point having Coordinates of 1,740,621.00 and Y = 390,100.00; thence West 5,841.00 feet to Southernmost corner of State Lease No. 19640 having Coordinates of X = 1,734,780.00 and Y = 390,100.00; thence along the boundary of said State Lease No. 19640 the following courses: North 44 degrees 17 minutes 08 seconds East 2,835.72 feet to a point having Coordinates 1,736,760.00 and Y = 392,130.00 and North 637.93 feet to the Southwest corner of State Lease No. 20432 having Coordinates of X = 1,736,760.00 and Y = 392,767.93; thence along the boundary of said State Lease No. 20432 the following courses: East 250.00 feet to a point having Coordinates of X = 1,737,010.00 and Y = 392,767.93 and North 1,508.82 feet to its Northeast corner, also being a point on the Southern boundary of State Lease No. as amended, having Coordinates of X = 1,737,010.00 and Y =394,276.74; thence North 65 degrees 03 minutes 22 seconds East 1,688.87 feet along the Southern boundary of said State Lease No. 17226 to its Easternmost corner having Coordinates of X = 1,738,541.33 and Y =394,988.99; thence North 65 degrees 03 minutes 22 seconds East 349.25 feet to the point of beginning, LESS AND EXCEPT that acreage situated in the Little White Lake Unit No. II, the above described tract containing approximately 388.82 acres, all as more particularly outlined on a plat on file in the Office of Mineral Resources, Department of Natural Resources. All bearings, distances and coordinates are based on Louisiana Coordinate System of 1927, (North or South Zone), where applicable.

NOTE: The above description of the Tract nominated for lease has been provided and corrected, where required, exclusively by the nomination party. Any mineral lease selected from this Tract and awarded by the Louisiana State Mineral and Energy Board shall be without warranty of any kind, either express, implied, or statutory, including, but not limited to, the implied warranties of merchantability and fitness for a particular purpose. Should the mineral lease awarded by the Louisiana State Mineral and Energy Board be subsequently modified, cancelled or abrogated due to the existence of conflicting leases, operating agreements, private claims or other future obligations or conditions which may affect all or any portion of the leased Tract, it shall not relieve the Lessee of the obligation to pay any bonus due thereon to the Louisiana State Mineral and

Energy Board, nor shall the Louisiana State Mineral and Energy Board be obligated to refund any consideration paid by the Lessor prior to such modification, cancellation, or abrogation, including, but not limited to, bonuses, rentals and royalties.


NOTE: The Office of Mineral Resources will require a minimum bonus of \$450 per acre and a minimum royalty of 22.5%.

NOTE: The State of Louisiana does hereby reserve, and this lease shall be subject to, the imprescriptible right of surface use in the nature of a servitude in favor of the Department of Natural Resources, including its and Commissions, for the sole purpose of implementing, constructing, servicing and maintaining approved coastal zone management and/or restoration projects. Utilization of any and all rights derived under this lease by the mineral lessee, its agents, successors or assigns, shall not interfere with nor hinder the reasonable surface use by the Department of Natural Resources, its Offices or Commissions, as herein above reserved.

NOTE: This tract is located in an area designated by the Louisiana Legislature or the Wildlife and Fisheries Commission as a Public Oyster Seed Ground, Reservation, or area of Calcasieu or Sabine Lake. Proposed projects occurring in these areas will be evaluated on a case by case basis by Louisiana Department of Wildlife & Fisheries. Modifications to proposed project features including, but not limited to, access routes, well sites, flowlines, and appurtenant structures maybe required by the Louisiana Department of Wildlife and Fisheries. In addition, compensatory mitigation will be required to offset unavoidable habitat impacts.

Applicant: STAFF OFFICE OF MINERAL RESOURCES

Bidder	Cash	Price/	Rental	Oil	Gas	Other
	Payment	Acre				




TRACT 41744 - Lafourche and Terrebonne Parishes, Louisiana

All of the lands now or formerly constituting the beds and bottoms of all water bodies of every nature and description as to which title is vested in the State of Louisiana, together with all islands arising therein and other lands formed by accretion or by reliction, where allowed by law, excepting tax adjudicated lands, and not presently under mineral lease on 2010, situated in Lafourche and Terrebonne Louisiana, and more particularly described as follows: Beginning at a point having Coordinates of X = 2,207,482.00 and Y = 347,034.00; thence East 5,250.00 feet to the Northwest corner of State Lease No. 20362 having Coordinates of X = 2,212,732.00 and Y = 347,034.00; thence South 5,510.00 feet along the West boundary of said State Lease No. 20362 to its Southwest corner having Coordinates of X = 2,212,732.00 and 341,524.00; thence West 5,250.00 feet to a point having Coordinates of X = 2,207,482.00 and Y = 341,524.00; thence North 5,510.00 feet to the point of beginning, containing approximately 1 acre, all as more particularly outlined on a plat on file in the Office of Mineral Resources, Department of Natural Resources. All bearings, distances and coordinates are based on Louisiana Coordinate System of 1927, (North or South Zone), applicable.

NOTE: The above description of the Tract nominated for lease has been provided and corrected, where required, exclusively by the nomination party. Any mineral lease selected from this Tract and awarded by the Louisiana State Mineral and Energy Board shall be without warranty of any kind, either express, implied, or statutory, including, but not limited to, the implied warranties of merchantability and fitness for a particular purpose. Should the mineral lease awarded by the Louisiana State Mineral and Energy Board be subsequently modified, cancelled or abrogated due to the existence of conflicting leases, operating agreements, private claims or other future obligations or conditions which may affect all or any portion of the leased Tract, it shall not relieve the Lessee of the obligation to pay any bonus due thereon to the Louisiana State Mineral and Energy Board, nor shall the Louisiana State Mineral and Energy Board be obligated to refund any consideration paid by the Lessor prior to such modification, cancellation, or abrogation, including, but not limited to, bonuses, rentals and royalties.

Bidder	Cash	Price/	Rental	Oil	Gas	Other
	Payment	Acre				

Applicant: LARRY S. MINTER, INC.



TRACT 41745 - Jefferson and Plaquemines Parishes, Louisiana

All of the lands now or formerly constituting the beds and bottoms of all water bodies of every nature and description as to which title is vested in the State of Louisiana, together with all islands arising therein and other lands formed by accretion or by reliction, where allowed by law, excepting tax adjudicated lands, and not presently under mineral lease on 2010, situated in Jefferson and Plaguemines Louisiana, and more particularly described as follows: Beginning at a point having Coordinates of X = 2,415,400.00 and Y = 301,254.25; thence North 7,800.00 feet to a point having Coordinates of X = 2,415,400.00 and Y = 309,054.25; thence North 75 degrees 08 minutes 14 seconds East 11,484.23 feet to a point having Coordinates of X = 2,426,500.00 and Y =312,000.00; thence East 5,500.00 feet to a point having Coordinates of X = 2,432,000.00 and Y = 312,000.00; thence South 10,699.70 feet to a point having Coordinates of X = 2,432,000.00 and Y = 301,300.30; thence West 4,923.30 feet to a point being the Southeast corner of State Lease No. 19282, as amended, and having Coordinates of X = 2,427,076.70 and Y =301,300.30; thence North 01 degrees 02 minutes 04 seconds West along the East line of said State Lease No. 19282, as amended 2,770.15 feet to a point being the Southwest corner of State Lease No. 19949, and having Coordinates of X = 2,427,026.69 and Y = 304,070.00; thence along the boundaries of said State Lease No. 19949 the following courses: East 1,263.31 feet to a point having Coordinates of X = 2,428,290.00 and Y =304,070.00, North 2,830.00 feet to a point having Coordinates of X = 2,428,290.00 and Y = 306,900.00, West 1,308.60 feet to a point having Coordinates of X = 2,426,981.40 and Y = 306,900.00, South 00 degrees 52 minutes 25 seconds East 2,070.78 feet to a point being the Northeast corner of said State Lease No. 19282, as amended, and having Coordinates of X = 2,427,012.97 and Y = 304,829.46; thence along the boundaries of said State Lease No. 19282, as amended, the following courses: North 60 degrees 33 minutes 40 seconds West 2,497.41 feet to a point having Coordinates of X = 2,424,838.03 and Y = 306,056.92, North 60 degrees 33 minutes 40 seconds West 197.52 feet to a point having Coordinates of X =2,424,666.01 and Y = 306,154.00, North 76 degrees 55 minutes 33 seconds West 325.64 feet to a point having Coordinates of X = 2,424,348.81 and Y =306,227.67, South 88 degrees 59 minutes 30 seconds West 1,319.24 feet to a point having Coordinates of X = 2,423,029.78 and Y = 306,204.45, South 01 degrees 00 minutes 30 seconds East 3,564.37 feet to a point having Coordinates of X = 2,423,092.50 and Y = 302,640.63, North 88 degrees 59 minutes 30 seconds East 1,319.79 feet to a point having Coordinates of X = 2,424,412.09 and Y = 302,663.86, South 01 degrees 01 minutes 01 seconds East 1,409.83 feet to a point being the Southwest corner of said State Lease No. 19282, as amended, and having Coordinates of X = 2,424,437.11and Y = 301,254.25; thence West 9,037.11 feet to the point of beginning, containing approximately 1,495 acres, all as more particularly outlined on a plat on file in the Office of Mineral Resources, Department of Natural Resources. All bearings, distances and coordinates are based on Louisiana Coordinate System of 1927, (North or South Zone), where applicable.


NOTE: The above description of the Tract nominated for lease has been provided and corrected, where required, exclusively by the nomination party. Any mineral lease selected from this Tract and awarded by the Louisiana State Mineral and Energy Board shall be without warranty of any kind, either express, implied, or statutory, including, but not limited to, the implied warranties of merchantability and fitness for a particular purpose. Should the mineral lease awarded by the Louisiana State Mineral and Energy Board be subsequently modified, cancelled or abrogated due to the existence of conflicting leases, operating agreements, private claims or other future obligations or conditions which may affect all or any portion of the leased Tract, it shall not relieve the Lessee of the obligation to pay any bonus due thereon to the Louisiana State Mineral and Energy Board, nor shall the Louisiana State Mineral and Energy Board be obligated to refund any consideration paid by the Lessor prior to such modification, cancellation, or abrogation, including, but not limited to, bonuses, rentals and royalties.

NOTE: The State of Louisiana does hereby reserve, and this lease shall be subject to, the imprescriptible right of surface use in the nature of a servitude in favor of the Department of Natural Resources, including its Offices and Commissions, for the sole purpose of implementing, constructing, servicing and maintaining approved coastal zone management and/or restoration projects. Utilization of any and all rights derived under this lease by the mineral lessee, its agents, successors or assigns, shall not interfere with nor hinder the reasonable surface use by the Department of Natural Resources, its Offices or Commissions, as herein above reserved.

NOTE: This tract is located in an area designated by the Louisiana Legislature or the Wildlife and Fisheries Commission as a Public Oyster Seed Ground, Reservation, or area of Calcasieu or Sabine Lake. Proposed projects occurring in these areas will be evaluated on a case by case basis by Louisiana Department of Wildlife & Fisheries. Modifications to proposed project features including, but not limited to, access routes, well sites, flowlines, and appurtenant structures maybe required by the Louisiana Department of Wildlife and Fisheries. In addition, compensatory mitigation will be required to offset unavoidable habitat impacts.

Bidder	Cash	Price/	Rental	Oil	Gas	Other
	Payment	Acre				

Applicant: HAROLD J. ANDERSON, INC.



TRACT 41746 - Jefferson and Plaquemines Parishes, Louisiana

All of the lands now or formerly constituting the beds and bottoms of all water bodies of every nature and description as to which title is vested in the State of Louisiana, together with all islands arising therein and other lands formed by accretion or by reliction, where allowed by law, excepting tax adjudicated lands, and not presently under mineral lease on 2010, situated in Jefferson and Plaquemines Louisiana, and more particularly described as follows: Beginning at a point having Coordinates of X = 2,415,400.00 and Y = 301,254.25; thence East 9,037.11 feet to a point being the Southwest corner of State Lease No. 19282, as amended, and having Coordinates of X = 2,424,437.11 and Y =301,254.25; thence North 89 degrees 00 minutes 02 seconds East along the South line of said State Lease No. 19282, as amended, 2,639.99 feet to its Southeast corner, having Coordinates of X = 2,427,076.70301,300.30; thence East 4,923.30 feet to a point having Coordinates of X = 2,432,000.00 and Y = 301,300.30; thence South 5,074.05 feet to a point having Coordinates of X = 2,432,000.00 and Y = 296,226.25; thence South 48 degrees 11 minutes 55 seconds West 17,841.31 feet to a point on the East line of State Lease No. 20063, having Coordinates of X = 2,418,700.00 and Y = 284,334.14; thence North along the East line of said State Lease No. 20063 4,865.85 feet to its Northwest corner, said point also being on the South line of State Lease No. 20059, having Coordinates 2,418,700.00 and Y = 289,200.00; thence along the boundaries of said State Lease No. 20059 the following courses: East 800.00 feet to a point having Coordinates of X = 2,419,500.00 and Y = 289,200.00, North 8,308.07 feet to a point having Coordinates of X = 2,419,500.00 and Y = 297,508.07, West 4,100.00 feet to the Northwest corner of said State Lease No. 20059, said point also being on the East line of State Lease No. 20060, and having Coordinates of X = 2,415,400.00 and Y = 297,508.07; thence North along the East line of said State Lease No. 20060 2,066.64 feet to its Northeast corner having Coordinates of X = 2,415,400.00 and Y = 299,574.71; thence North 1,679.54 feet to the point of beginning, (This tract includes only waterbottoms claimed and owned by the state and specifically excludes any land which the state may claim or own and to which the mineral rights are vested in the state), containing approximately 2,495 acres, all as more particularly outlined on a plat on file in the Office of Mineral Resources, Department of Natural Resources. All bearings, distances and coordinates are based on Louisiana Coordinate System of 1927, (North or South Zone), where applicable.

NOTE: The above description of the Tract nominated for lease has been provided and corrected, where required, exclusively by the nomination party. Any mineral lease selected from this Tract and awarded by the Louisiana State Mineral and Energy Board shall be without warranty of any kind, either express, implied, or statutory, including, but not limited to, the implied warranties of merchantability and fitness for a particular purpose. Should the mineral lease awarded by the Louisiana State Mineral and Energy Board be subsequently modified, cancelled or abrogated due to the existence of conflicting leases, operating agreements, private claims

or other future obligations or conditions which may affect all or any portion of the leased Tract, it shall not relieve the Lessee of the obligation to pay any bonus due thereon to the Louisiana State Mineral and Energy Board, nor shall the Louisiana State Mineral and Energy Board be obligated to refund any consideration paid by the Lessor prior to such modification, cancellation, or abrogation, including, but not limited to, bonuses, rentals and royalties.

NOTE: The State of Louisiana does hereby reserve, and this lease shall be subject to, the imprescriptible right of surface use in the nature of a servitude in favor of the Department of Natural Resources, including its Offices and Commissions, for the sole purpose of implementing, constructing, servicing and maintaining approved coastal zone management and/or restoration projects. Utilization of any and all rights derived under this lease by the mineral lessee, its agents, successors or assigns, shall not interfere with nor hinder the reasonable surface use by the Department of Natural Resources, its Offices or Commissions, as herein above reserved.

NOTE: This tract is located in an area designated by the Louisiana Legislature or the Wildlife and Fisheries Commission as a Public Oyster Seed Ground, Reservation, or area of Calcasieu or Sabine Lake. Proposed projects occurring in these areas will be evaluated on a case by case basis by Louisiana Department of Wildlife & Fisheries. Modifications to proposed project features including, but not limited to, access routes, well sites, flowlines, and appurtenant structures maybe required by the Louisiana Department of Wildlife and Fisheries. In addition, compensatory mitigation will be required to offset unavoidable habitat impacts.

Applicant: HAROLD J. ANDERSON

Bidder	Cash	Price/	Rental	Oil	Gas	Other
	Payment	Acre				



TRACT 41747 - Portion of Block 119, South Timbalier Area, Revised, Terrebonne Parish, Louisiana

All of the lands now or formerly constituting the beds and bottoms of all water bodies of every nature and description as to which title is vested in the State of Louisiana, together with all islands arising therein and other lands formed by accretion or by reliction, where allowed by law, excepting tax adjudicated lands, and not presently under mineral lease on December 8, 2010, situated in Terrebonne Parish, Louisiana, and more particularly described as follows: Beginning at a Point having Coordinates of X = 2,219,301.35 and Y = 159,961.92; thence North 89 degrees 39 minutes 55 seconds East 3,800.00 feet to a point having Coordinates of X =2,223,101.29 and Y = 159,984.12; thence North 89 degrees 39 minutes 53 East 1,686.97 feet to a point having Coordinates of 2,224,788.23 and Y = 159,993.99, said point being on the Western boundary of State of Louisiana State Lease No. 2620 as amended. thence on and along said Western boundary of State of Louisiana State Lease No. 2620 as amended, the following courses and distances; South 02 degrees 14 minutes 50 seconds East 229.27 feet; South 38 degrees 50 minutes 00 seconds West 740.00 feet; South 16 degrees 55 minutes 00 seconds West 735.00 feet; South 12 degrees 07 minutes 59 seconds East 655.00 feet; South 34 degrees 55 minutes 03 seconds West 399.99 feet; South 24 degrees 20 minutes 00 seconds West 880.01 feet; South 05 degrees 24 minutes 00 seconds East 2,015.59 feet; thence South 89 degrees 39 minutes 56 seconds West 723.00 feet to a point having Coordinates of X = 2,223,132.14 and Y = 154,704.21; thence South 89 degrees 39 minutes 55 seconds West 3,800.00 feet to a point having Coordinates of X = 2,219,332.20 and Y = 154,682.01; thence North 00 degrees 20 minutes 05 seconds West 5,280.00 feet to the point of beginning, containing approximately 572.91 acres, all as more particularly outlined on a plat on file in the Office of Mineral Resources, Department of Natural Resources. All bearings, distances and coordinates are based on Louisiana Coordinate System of 1927, (North or South Zone), applicable.

NOTE: The above description of the Tract nominated for lease has been provided and corrected, where required, exclusively by the nomination party. Any mineral lease selected from this Tract and awarded by the Louisiana State Mineral and Energy Board shall be without warranty of any kind, either express, implied, or statutory, including, but not limited to, the implied warranties of merchantability and fitness for a particular purpose. Should the mineral lease awarded by the Louisiana State Mineral and Energy Board be subsequently modified, cancelled or abrogated due to the existence of conflicting leases, operating agreements, private claims or other future obligations or conditions which may affect all or any portion of the leased Tract, it shall not relieve the Lessee of obligation to pay any bonus due thereon to the Louisiana State Mineral and Energy Board, nor shall the Louisiana State Mineral and Energy Board be obligated to refund any consideration paid by the Lessor prior to such modification, cancellation, or abrogation, including, but not limited to, bonuses, rentals and royalties.

NOTE: The State of Louisiana does hereby reserve, and this lease shall be subject to, the imprescriptible right of surface use in the nature of a servitude in favor of the Department of Natural Resources, including its Offices and Commissions, for the sole purpose of implementing, constructing, servicing and maintaining approved coastal zone management and/or restoration projects. Utilization of any and all rights derived under this lease by the mineral lessee, its agents, successors or assigns, shall not interfere with nor hinder the reasonable surface use by the Department of Natural Resources, its Offices or Commissions, as herein above reserved.

Applicant: SOUTH COAST PRODUCTION COMPANY, LTD.

Bidder	Cash	Price/	Rental	Oil	Gas	Other
	Payment	Acre				

