WHAT DO I DO FIRST?

Office of Coastal Management Coastal Use Permit Tracking System

OCM PermitTRAK Database

DNR Home

Search Search Coastal Use Permit Database Search Search Consistency Database Search Search Enforcement Database Search Search Local Coastal Program Database



Search Search Oil Spill Database

Department of Energy and Natural Resources | State of Louisiana

CUP Num:	P20240007
----------	-----------

GIS REPORT

Live Map

Live Map	
Legend	
On feature buffer results	s (Oyster Leases, Oyster Seed Ground, Master Plan Features, WMA and WDP only)
Less than 500 feet buffe	er results. No dredging & PL's <= 6" (Oyster Lease Layer Only)
Between 500 feet and 15	500 feet buffer results. Bucket dredge & PL's > 6" (Oyster Lease Layer Only)
Within 1/4 mile buffer r	
Within 1/2 mile buffer re	esults. Prop washing and wheel washing (Oyster Lease Layer Only)
Within 1 mile buffer res	sults
Coastal Zone	
TRUE	
IKOL	
Company tion Diam	
Conservation Plan FALSE	
FALSE	
Parishes	52
ST TAMMANY	52
USGS Quads	
158-C	LACOMBE
Hydrologic Basins	
PO	Pontchartrain

Fastlands		
FALSE		

Chitimacha Aboriginal Grounds		
FALSE		
State Lands		
FALSE		

State Water Bottoms	
TRUE	

GIS REPORT KEY

CUP Num P20240007

Created on: 01/04/2024

Live Map

Legend

On feature buffer results (Oyster Leases, Oyster Seed Ground, Master Plan Features, WMA and WDP only)

Less than 500 feet buffer results. No dredging & PL's <= 6" (Oyster Lease Layer Only)

Between 500 feet and 1500 feet buffer results. Bucket dredge & PL's > 6" (Oyster Lease Layer Only)

Within 1/4 mile buffer results

Within 1/2 mile buffer results. Prop washing and wheel washing (Oyster Lease Layer Only)

Within 1 mile buffer results

IMPORTANT THINGS TO LOOK FOR

Coastal Zone TRUE	
Conservation Plan FALSE	
Parishes ST TAMMANY	52
USGS Quads 158-C	LACOMBE
Hydrologic Basins PO	Pontchartrain
Fastlands FALSE	

CONTINUED

Chitimacha Aboriginal Grounds FALSE
State Lands FALSE
State Water Bottoms TRUE
LA 1 Sand Mining FALSE
Bayou Lafourche Fresh Water District FALSE
Mississippi River Corridor FALSE
WDP Data
WDP2019 0099

CONTINUED

Scenic Rivers Bayou LaCombe
National Wildlife Refuges BIG BRANCH MARSH NAT
National Parks FALSE
Permit Points P20240007
P20011808 P20040415
P20111082 P20200880 P19821451
P20230704 P20230653 P20150500
P20110354 P20100906
P20041246 P19830063 P19840639
P19940100 P19991392 P20000115
P20001652 P20040001

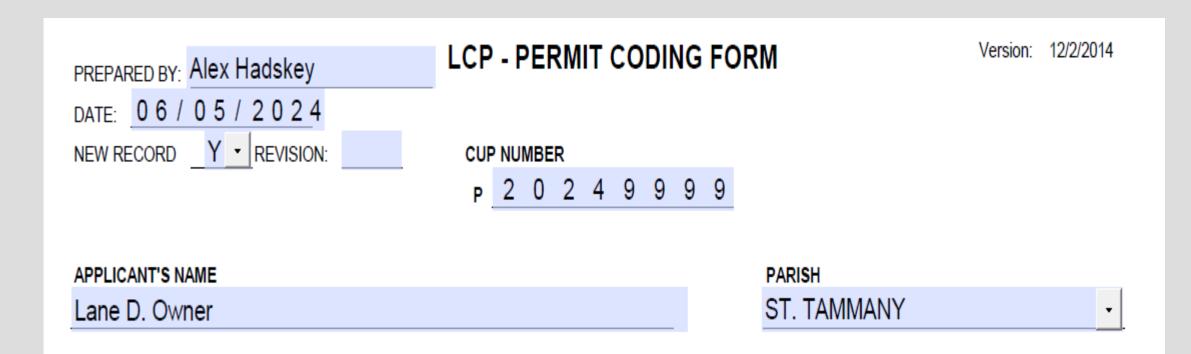
GIS REPORT

- Fields to look for
 - Fastland Determinations
 - WDP
 - Scenic rivers
 - In or out coastal zone
 - Levee
 - Coordination

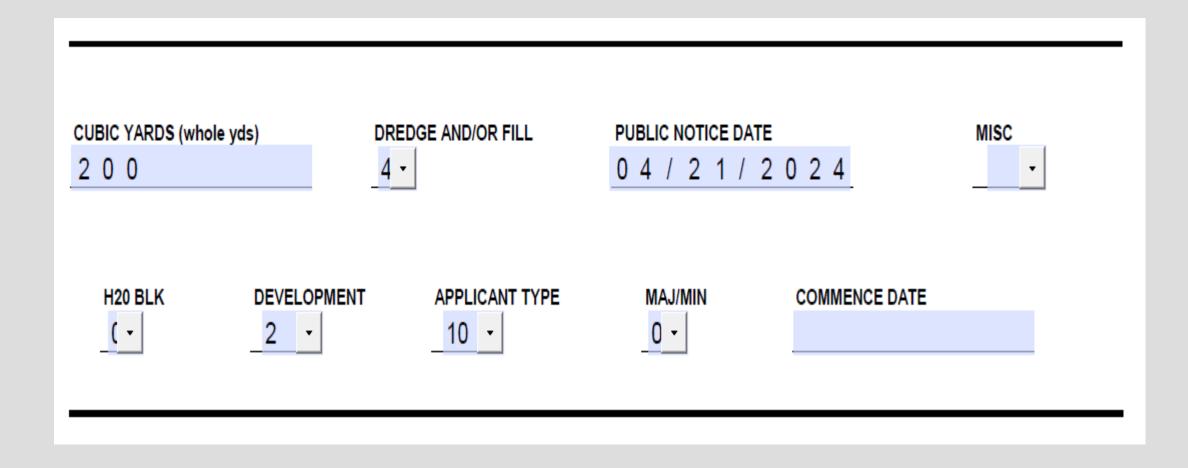
CODE SHEET CRASH COURSE

		CODING FORM	Version: 12	/2/2014
PREPARED BY: Alex Hadskey				
DATE: 06/05/2024				
NEW RECORD Y REVISION:	CUP NUMBER			
	P 2 0 2 4	9999		
APPLICANT'S NAME		PARIS	н	
Lane D. Owner		ST. 1	FAMMANY	-
CUBIC YARDS (whole yds) DREDGE	E AND/OR FILL	PUBLIC NOTICE DATE	MISC	
2 0 0 4		04/21/20		
	APPLICANT TYPE		OMMENCE DATE	
(- 2 -	10 -	0 -		
	PGP STATUS	PARISH STATUS	PARISH ISSUE DATE	
0 0 2 2 5	(-	11 -		
DETERMINATION	EXEMPT	CONSERVATION PLAN		
-	-	IN		
		V OUT		
PARISH WITHDRAWN DATE			ENFORCEMENT NUMBER	
			E	
	COMMENTS			
Construction of residence with pool and	patio (a) 123 lider l	Drive Deltatown, LA		

GENERAL PERMIT INFO

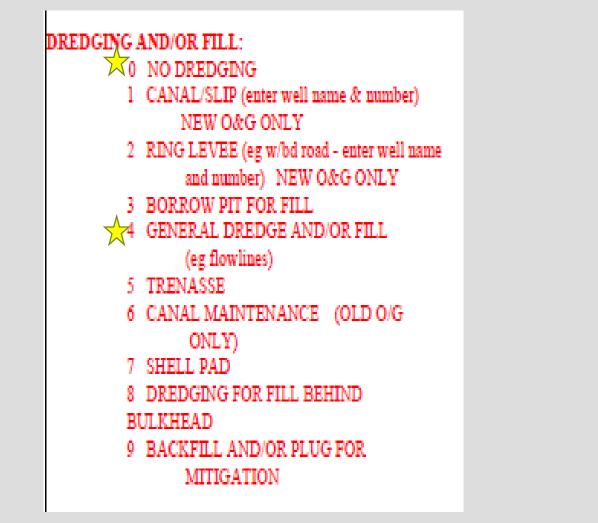


PROJECT SPECIFICS



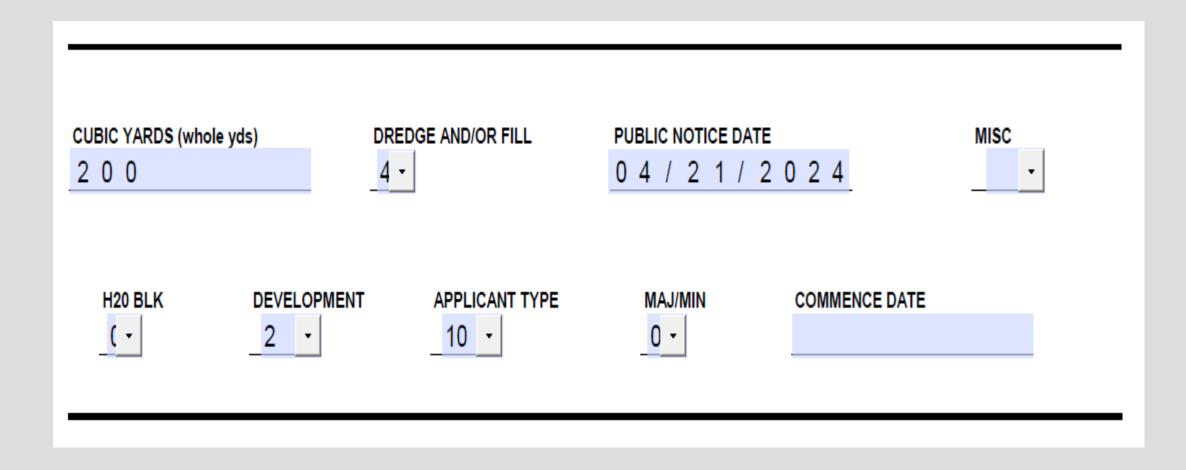
DREDGING AND/OR FILL

MISCELLANEOUS



MISC:
0 NOT APPLICABLE (MEANS NOTHING ELSE)
1 BOARD ROAD
2 NAVIGATIONAL AID
3 CATTLEWALK
4 MOSQUITO CONTROL
5 PUMPING STATION
6 PRODUCTION/HEATER PLATFORM
7 BOATHOUSE
S BOAT RAMP
N 9 BOATSLIP
10 BARGE FLEETING
11 BULK LOADING DOCK
12 SEISMIC
13 AGRIC/CRAYFISH POND
14 SPOIL DISPOSAL AREA
15 MARSH MANAGEMENT PLAN
16 BUTTERFLY NET PLATFORM
17 OIL SPILLS
18 PIT CLOSURES
19 CHRISTMAS TREES
20 EROSION CONTROL/ACCRETION PROJECT USING TIRES
21 PLUG & ABANDONING OF O/G WELLS
22 AREA PIPELINE MAINTENANCE
23 CONCRETE MATS - SHORE PROTECTION
24 CONCRETE MATS - SUBMERGED OBJECTS
25 OYSTER AQUA-CULTURE FACILITY/AREA
99 OTHER (Some other activity not listed: please note on code sheet)

PROJECT SPECIFICS



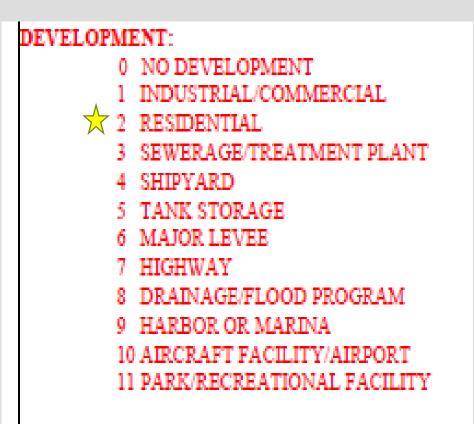
H20 BLOCK

DEVELOPMENT


H20 BLOCK:

- 0 NO STRUCTURE
- 1 DAM
- 2 WEIR
- 3 LOCK/CULVERT FLAPGATE
- 4 BREAKWATER (Parellel to beach)
- 5 JETTY OR GROIN (Perpendicular to beach)
- 6 BULKHEAD AND/OR WHARF
- 7 LEVEE
- 8 EROSION CONTROL/RIPRAP
- 9 PILINGS OR DOLPHINS

(eg walkway)

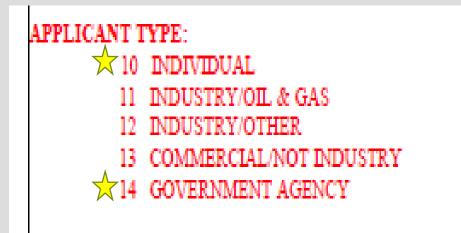


PROJECT SPECIFICS



APPLICANT TYPE

MAJ/MIN

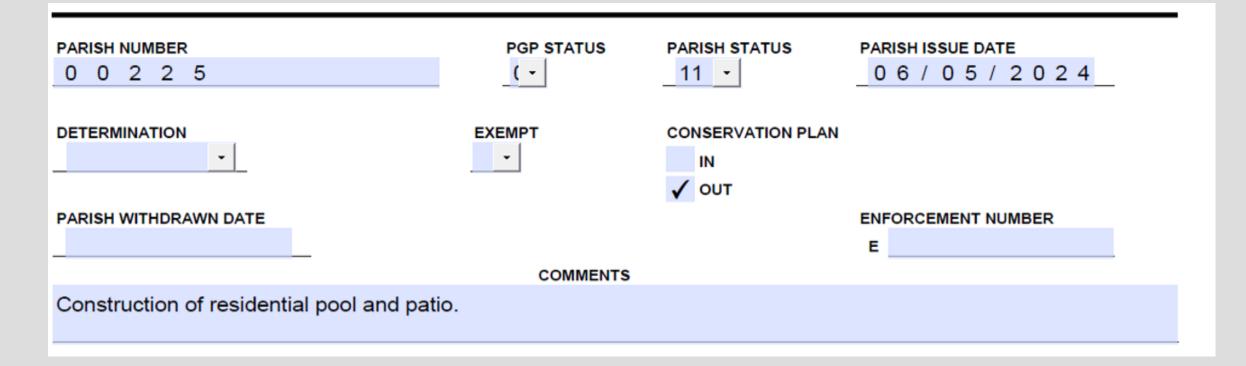


MAJOR/MINOR: 0 MINOR 1 MAJOR

Tips to Remember

- Individuals will list their names
- Commercial will likely list LLC or INC
- Major/Min only CUPs are major, Exempt, NDSI and GP are all minor

PARISH INFORMATION AND COMMENTS



PARISH STATUS

STATUS:

- 09 Received Pending Initial Review
- 10 Received Incomplete
- 11 Received Under Review
- 12 Received On Hold
- 13 Awaiting Signature
- 14 Awaiting Payment of Fees
- 15 Transferred to Enforcement
- 16 Application Withdrawn
- 17 Pending Internal Spoil Plan or Master Plan Review
- 18 Beneficial Use
- 20 Permit Number Cancelled
- 30 Authorization Granted Permit Withdrawn
- 31 Authorization Granted No Conditions
- 32 Authorization Granted Special Conditions
- 33 Authorization Granted Under Appeal
- 34 Authorization Granted Appealed Confirmed
- 35 Authorization Granted Appealed Modified
- 36 Authorization Granted Appealed Overruled
- 37 Authorization Granted Conditions Modified By Secretary
- 38 Authorization Granted Recommendation of Denial Overruled by Secretary
- 39 Authorization Granted EATF Granted
- 40 Authorization Granted VATF Granted

- 50 Permit Denied
- 51 Permit Denied Under Appeal
- 52 Permit Denied Appealed Confirmed
- 53 Permit Denied Appealed Modified
- 54 Permit Denied Appealed Overruled
- 55 Permit Denied Without Prejudice
- 56 Permit Revoked


60 Review Complete - Transferred to Local Program for Authorization

61 Transferred to Consistency

- 70 Determination Review Complete CUP Required (No Authorization Granted)
- 71 Determination Review Complete No Permit Required (No Authorization Granted)
- 80 SOV Review Complete CUP Required (No Authorization Granted)
- 81 SOV Review Complete No Permit Required OCP (No Authorization Granted)
- 82 SOV Review Complete No Permit Required ICP (No Authorization Granted)



PARISH INFORMATION AND COMMENTS



		CODING FORM	Version: 12	/2/2014
PREPARED BY: Alex Hadskey				
DATE: 06/05/2024				
NEW RECORD Y REVISION:	CUP NUMBER			
	P 2 0 2 4	9999		
APPLICANT'S NAME		PARIS	н	
Lane D. Owner		ST. 1	FAMMANY	-
CUBIC YARDS (whole yds) DREDGE	E AND/OR FILL	PUBLIC NOTICE DATE	MISC	
2 0 0 4		04/21/20		
	APPLICANT TYPE		OMMENCE DATE	
(- 2 -	10 -	0 -		
	PGP STATUS	PARISH STATUS	PARISH ISSUE DATE	
0 0 2 2 5	(-	11 -		
DETERMINATION	EXEMPT	CONSERVATION PLAN		
-	-	IN		
		V OUT		
PARISH WITHDRAWN DATE			ENFORCEMENT NUMBER	
			E	
	COMMENTS			
Construction of residence with pool and	patio (a) 123 lider l	Drive Deltatown, LA		

DETERMINATION

EXEMPT STATUS

CUP NDSI SOV RFD EXEMPT OCZ

EAEM	PI:
0	NOT EXEMPT
1	II-B GREATER THAN 5' AND/OR
	FASTLANDS
2	II-D NORMAL MAINTENANCE
AND R	EPAIR (including
	emergency repair)
$\overline{3}$	II-E RESIDENCE OR CAMP
4	II-F NAVIGATIONAL AID
- 5	II-G AGRICULTURAL, FORESTRY,
	AQUACULTURE ACTIVITIES
6	II-H NDSI
7	OUTSIDE COASTAL ZONE
8	CHANGED TO CONSISTENCY
	STATUS (Change cup reviewer
	to consistency section mgr.)
9	GRANDFATHERED/PER
DISCH	ARGE NOTIFICATION
10	SUBDIVISION OF TITLE

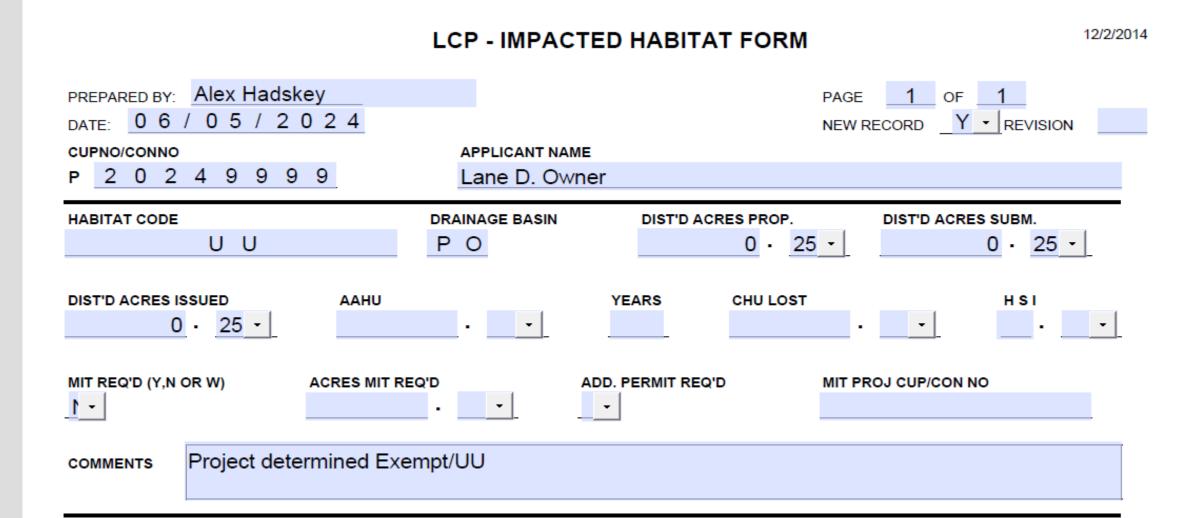
PREPARED BY: Alex Hadskey DATE: 06/05/2024	LCP - PERMIT	CODING FORM	Version: 12/2/2014
NEW RECORD Y REVISION:	CUP NUMBER		
	P 2 0 2 4	9999	
APPLICANT'S NAME		PARIS	н
Lane D. Owner		ST. 1	
CUBIC YARDS (whole yds) DREDG	E AND/OR FILL	PUBLIC NOTICE DATE	MISC
200 4-		04/21/20	2 4 99 -
H20 BLK DEVELOPMENT	APPLICANT TYPE	MAJ/MIN C	OMMENCE DATE
PARISH NUMBER	PGP STATUS	PARISH STATUS	PARISH ISSUE DATE
BR225	(-	71 -	06/05/2024
EXEMPT -	3 -	CONSERVATION PLAN	
PARISH WITHDRAWN DATE			ENFORCEMENT NUMBER
			E
COMMENTS			
	COMMENT	S	

CODE SHEET REMINDERS

- Dredge and/or Fill codes
 - Easy reminder is if there is any cubic yards listed, then you'll have a fill code
- Updated Parish status
 - Make sure it properly reflects where the permit is at

HABITAT FORM CRASH COURSE

THE BREAK DOWN



LCP - IMPACTED HABITAT FORM

PREPARED BY: Alex Hadskey 1 OF 1 PAGE 06/05/2024 Y - REVISION DATE NEW RECORD CUPNO/CONNO APPLICANT NAME 20249999 Lane D. Owner Р DRAINAGE BASIN HABITAT CODE DIST'D ACRES PROP. DIST'D ACRES SUBM. υU PO 0 - 25 -0 - 25 -AAHU DIST'D ACRES ISSUED YEARS CHU LOST HSI 0 - 25 ----. . . . MIT REQ'D (Y,N OR W) ACRES MIT REQ'D ADD. PERMIT REQ'D MIT PROJ CUP/CON NO - 1 --. Project determined Exempt/UU COMMENTS HABITAT CODE DRAINAGE BASIN DIST'D ACRES PROP. DIST'D ACRES SUBM. DIST'D ACRES ISSUED AAHU CHU LOST HSI YEARS 00 --. . . . MIT REQ'D (Y,N OR W) ACRES MIT REQ'D ADD, PERMIT REQ'D MIT PROJ CUP/CON NO -- 1 -COMMENTS