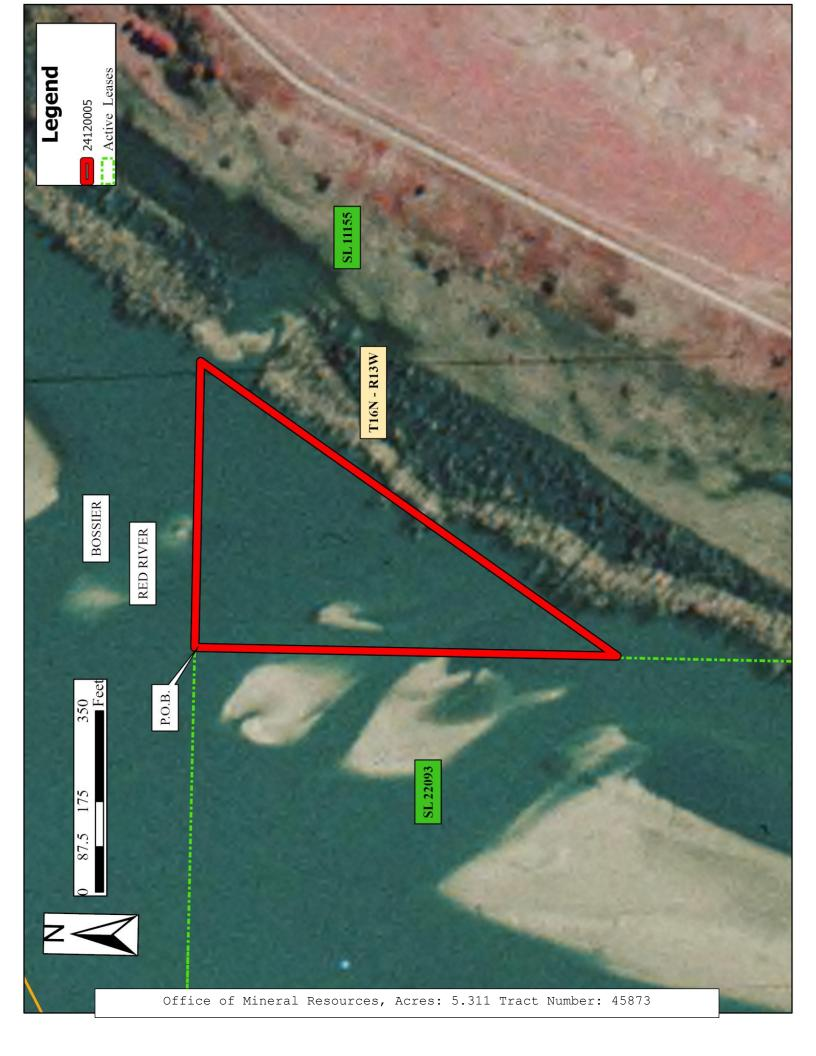
TRACT 45873 - Bossier Parish, Louisiana

All of the lands now or formerly constituting the beds and bottoms of all water bodies of every nature and description as to which title is vested in the State of Louisiana, together with all islands arising therein and other lands formed by accretion or by reliction, where allowed by law, excepting tax adjudicated lands, and not presently under mineral lease on December 11, 2024, situated in Bossier Parish, Louisiana, and more particularly described as follows: Beginning at a point being the Northeast corner of State Lease No. 22093 having Coordinates of X = 1,635,952.33 and Y = 636,235.02, said point also being a point on the boundary of State Lease No. 11155, as amended; thence along the boundary of said State Lease No. 11155, as amended, the following: South 89 degrees 22 minutes 53 seconds East 552.97 feet to a point having Coordinates of X = 1,636,505.27 and Y = 636,229.05, South 34 degrees 31 minutes 22 seconds West 317.37 feet to a point having Coordinates of X =1,636,325.41 and Y = 635,967.57, South 30 degrees 43 minutes 02 seconds West 217.92 feet to a point having Coordinates of X = 1,636,214.09 and Y =635,780.22, South 32 degrees 15 minutes 38 seconds West 47.14 feet to a point having Coordinates of X = 1,636,188.93 and Y = 635,740.36, and South 37 degrees 30 minutes 37 seconds West 403.12 feet to a point on the Eastern boundary of State Lease No. 22093 having Coordinates of X = 1,635,943.47 and Y = 635,420.59, thence North 00 degrees 37 minutes 24 seconds East 814.48 feet to the point of beginning, containing approximately 5.311 acres, all as more particularly outlined on a plat on file in the Office of Mineral Resources, Department of Natural Resources. All bearings, distances and coordinates are based on Louisiana Coordinate System of 1927, (North or South Zone), where applicable.

Applicant: PETROLEUM PARTNERS, L.L.C.

Bidder	Cash	Price/	Rental	Oil	Gas	Other
	Payment	Acre				

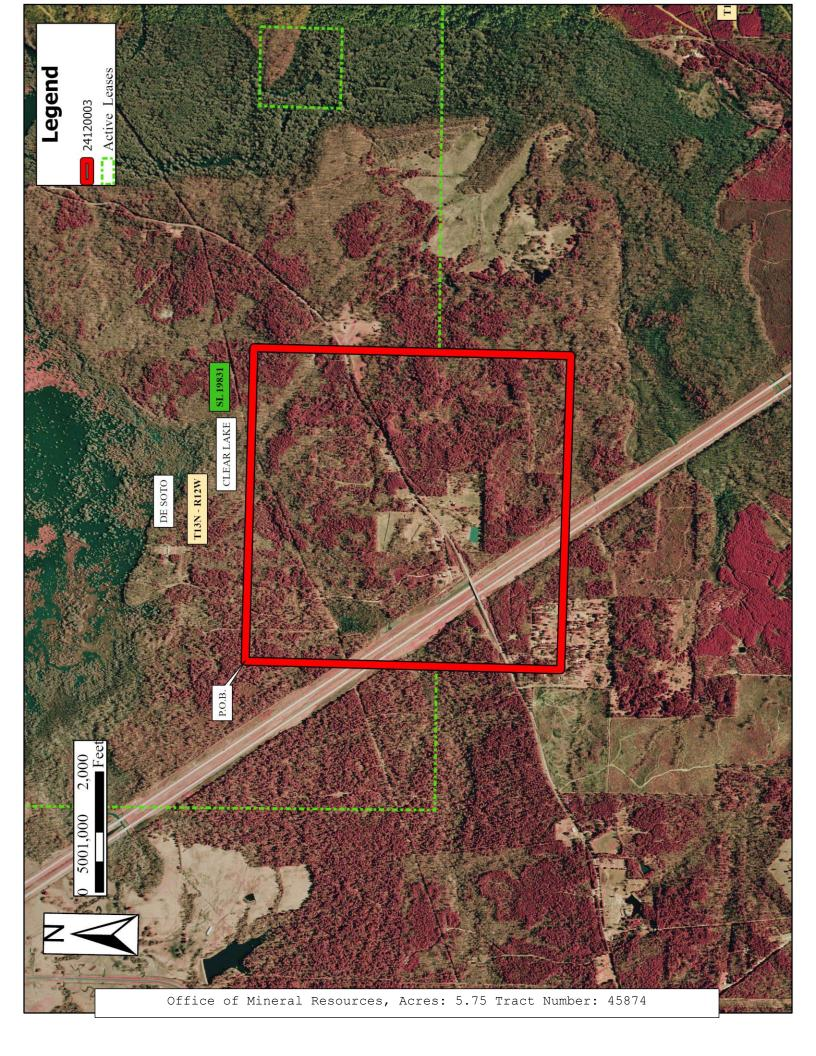


TRACT 45874 - De Soto Parish, Louisiana

All of the lands now or formerly constituting the beds and bottoms of all water bodies of every nature and description as to which title is vested in the State of Louisiana, together with all islands arising therein and other lands formed by accretion or by reliction, where allowed by law, excepting tax adjudicated lands, and not presently under mineral lease on December 11, 2024, situated in De Soto Parish, Louisiana, and more particularly described as follows: Beginning at a point on the southern boundary of State Lease No. 19831, as amended having Coordinates of X = 1,661,483.00 and Y = 525,546.00; thence along the boundaries of said State Lease No. 19831 the following courses: South 88 degrees 57 minutes 27 seconds East 5,220.86 feet to a point having Coordinates of X = 1,666,703.00 and Y = 525,451.00 and South 00 degrees 52 minutes 06 seconds West 3,089.36 feet to a point having Coordinates of X = 1,666,656.19 and Y = 522,362.00; thence continue South 00 degrees 52 minutes 04 seconds West 2,191.25 feet to a point having Coordinates of X = 1,666,623.00 and Y = 520,171.00; thence North 88 degrees 41 minutes 52 seconds West 5,232.00 feet to a point having Coordinates of X = 1,661,392.35 and Y = 520,289.91; thence North 00 degrees 58 minutes 57 seconds East 2,072.40 feet to a point on the South boundary of said State Lease No. 19831 having Coordinates of X = 1,661,427.88 and Y = 522,362.00; thence along the southern boundary of said State Lease No. 19831 North 00 degrees 59 minutes 30 seconds East 3,184.48 feet to the point of beginning, containing approximately 5.75 acres, all as more particularly outlined on a plat on file in the Office of Mineral Resources, Department of Natural Resources. All bearings, distances and coordinates are based on Louisiana Coordinate System of 1927, (North or South Zone), where applicable.

Applicant: CUMMINGS LAND SERVICES

Bidder	Cash	Price/	Rental	Oil	Gas	Other
	Payment	Acre				

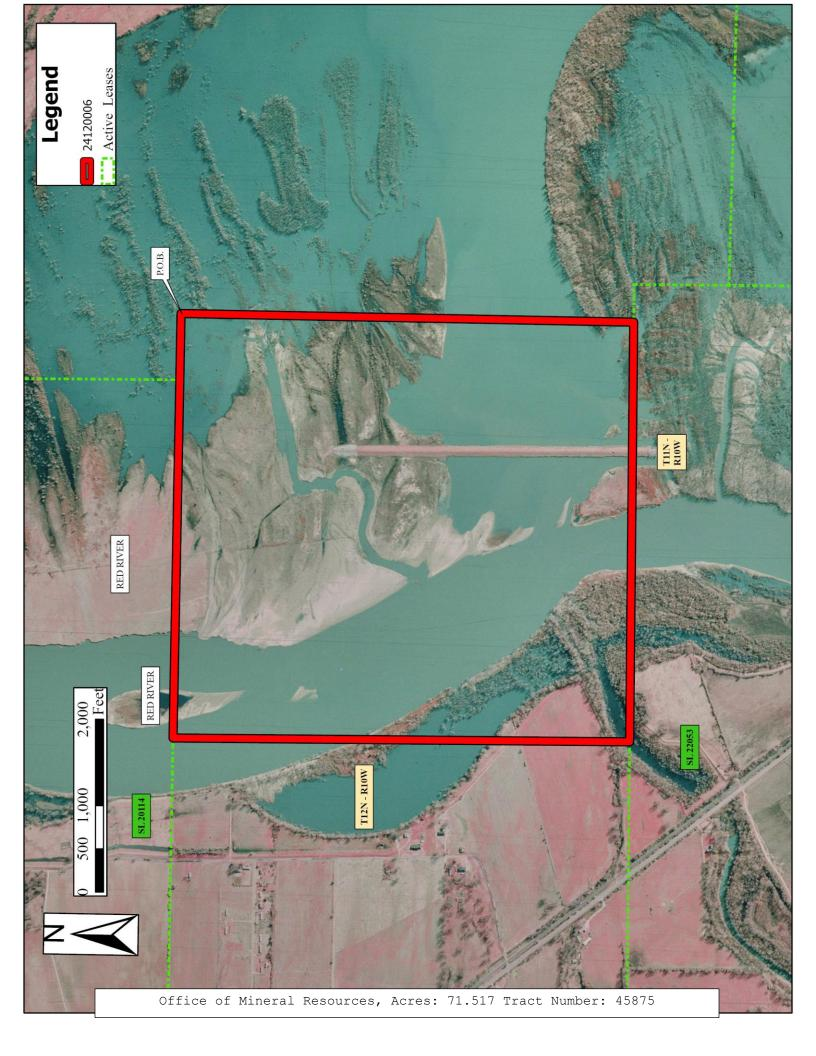


TRACT 45875 - Red River Parish, Louisiana

All of the lands now or formerly constituting the beds and bottoms of all water bodies of every nature and description as to which title is vested in the State of Louisiana, together with all islands arising therein and other lands formed by accretion or by reliction, where allowed by law, excepting tax adjudicated lands, and not presently under mineral lease on December 11, 2024, situated in Red River Parish, Louisiana, and more particularly described as follows: Beginning at a point having Coordinates of X = 1,739,780.96 and Y = 482,605.25; thence South 00 degrees 32 minutes 24 seconds West 5,240.48 feet to a point on the North boundary of State Lease No. 22053 having Coordinates of X = 1,739,731.57 and Y = 477,365.00; thence West 4,855.61 feet along the northern boundary of said State Lease No. 22053 to a point having Coordinates of X = 1,734,875.96 and Y = 477,365.00; thence North 5,285.35 feet to a point on the Southern boundary of State Lease No. 20114, as amended, having Coordinates of X = 1,734,869.17 and Y = 482,650.35; thence South 89 degrees 28 minutes 08 seconds East 4,144.55 feet along the South boundary of said State Lease No. 20114 having Coordinates of X =1,739,013.55 and Y = 482,611.93; thence South 89 degrees 30 minutes 05 seconds East 767.44 feet to the point of beginning, containing approximately 71.517 acres, all as more particularly outlined on a plat on file in the Office of Mineral Resources, Department of Natural Resources. All bearings, distances and coordinates are based on Louisiana Coordinate System of 1927, (North or South Zone), where applicable.

Applicant: MARK A. O'NEAL & ASSOCIATES, INC.

Bidder	Cash	Price/	Rental	Oil	Gas	Other
	Payment	Acre				



TRACT 45876 - De Soto Parish, Louisiana

All of the lands now or formerly constituting the beds and bottoms of all water bodies of every nature and description as to which title is vested in the State of Louisiana, together with all islands arising therein and other lands formed by accretion or by reliction, where allowed by law, excepting tax adjudicated lands, and not presently under mineral lease on December 11, 2024, situated in De Soto Parish, Louisiana, and more particularly described as follows: Beginning at the Southwest corner of State Lease No. 21923 having Coordinates of X = 1,713,686.19 and Y = 472,178.68; thence along the South boundary of said State Lease No. 21923 South 89 degrees 38 minutes 02 seconds East 5,270.46 feet to its Southeast corner and the Southwest corner of State Lease No. 22169 having Coordinates of X = 1,718,956.55 and Y = 472,145.00; thence along the South boundary of said State Lease No. 22169 South 87 degrees 28 minutes 41 seconds East 24.80 feet to a point having Coordinates of X = 1,718,981.32 and Y = 472,143.91; thence South 00 degrees 50 minutes 04 seconds West 5,331.48 feet to a point on the North boundary of State Lease No. 22171 having Coordinates of X = 1,718,903.68 and Y = 466,813.00; thence along the North boundary of said State Lease No. 22171 North 89 degrees 21 minutes 47 seconds West 5,329.63 feet to its Northwest corner, the Northeast corner of State Lease No. 20721, as amended and the Southeast corner of State Lease No. 21780 having Coordinates of X = 1,713,574.37 and Y = 466,872.23; thence along the boundaries of said State Lease No. 21780 the following courses: North 01 degrees 18 minutes 14 seconds East 5,300.17 feet to a point having Coordinates of X = 1,713,694.97 and Y = 472,171.03 and North 89 degrees 23 minutes 27 seconds West 8.94 feet to a point having Coordinates of X = 1,713,686.03 and Y = 472,171.12; thence North 01 degrees 12 minutes 26 seconds East 7.56 feet to the point of beginning, containing approximately 3 acres, all as more particularly outlined on a plat on file in the Office of Mineral Resources, Department of Natural Resources. All bearings, distances and coordinates are based on Louisiana Coordinate System of 1927, (North or South Zone), where applicable.

Applicant: CUMMINGS LAND SERVICES

Bidder	Cash	Price/	Rental	Oil	Gas	Other
	Payment	Acre				

