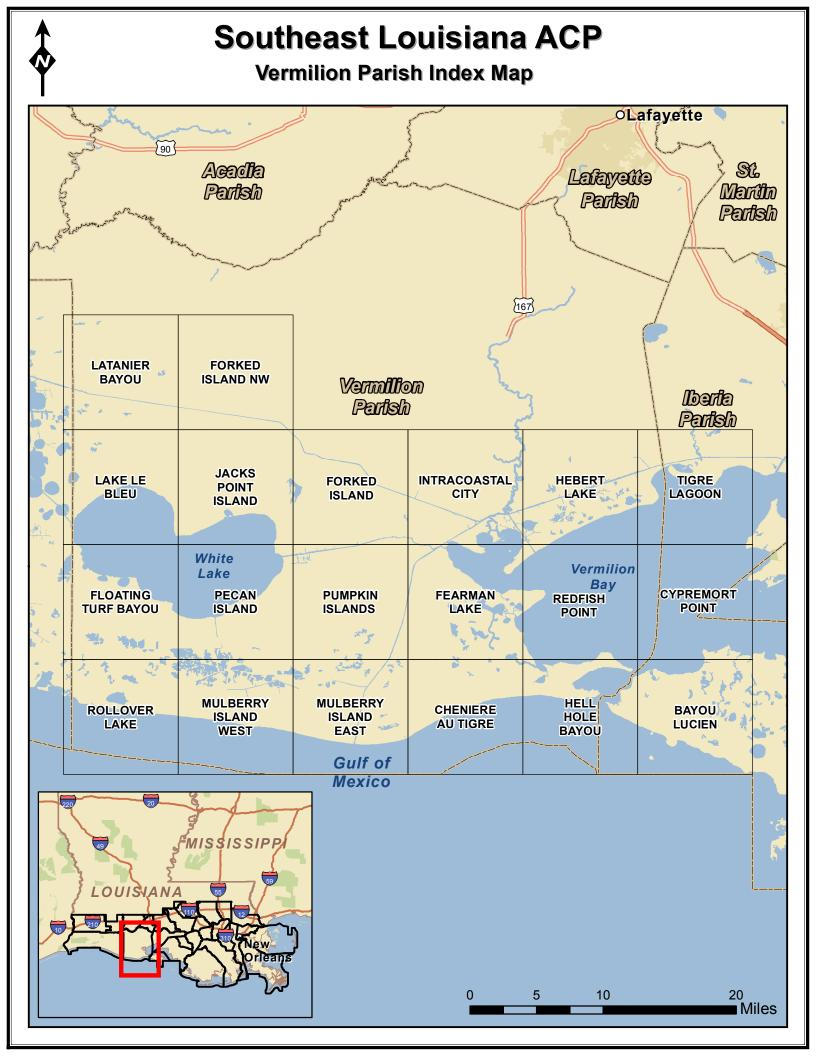
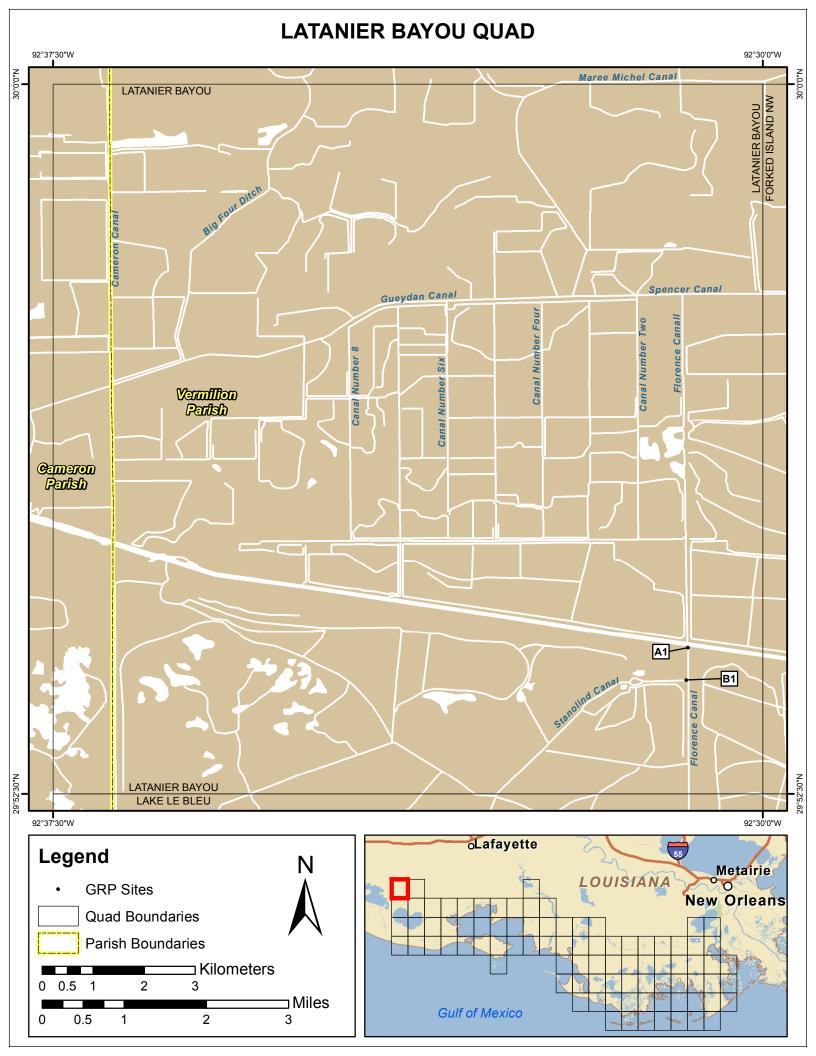
## Southeast Louisiana Area Contingency Plan Sensitive Site Index

The following compilation of sensitive sites is a result of the hard work of Morgan City Area Stakeholders. The sites contained within this report will play a significant role in the development of the Geographic Response Plans, a geographic based response plan to oil and hazardous material releases.

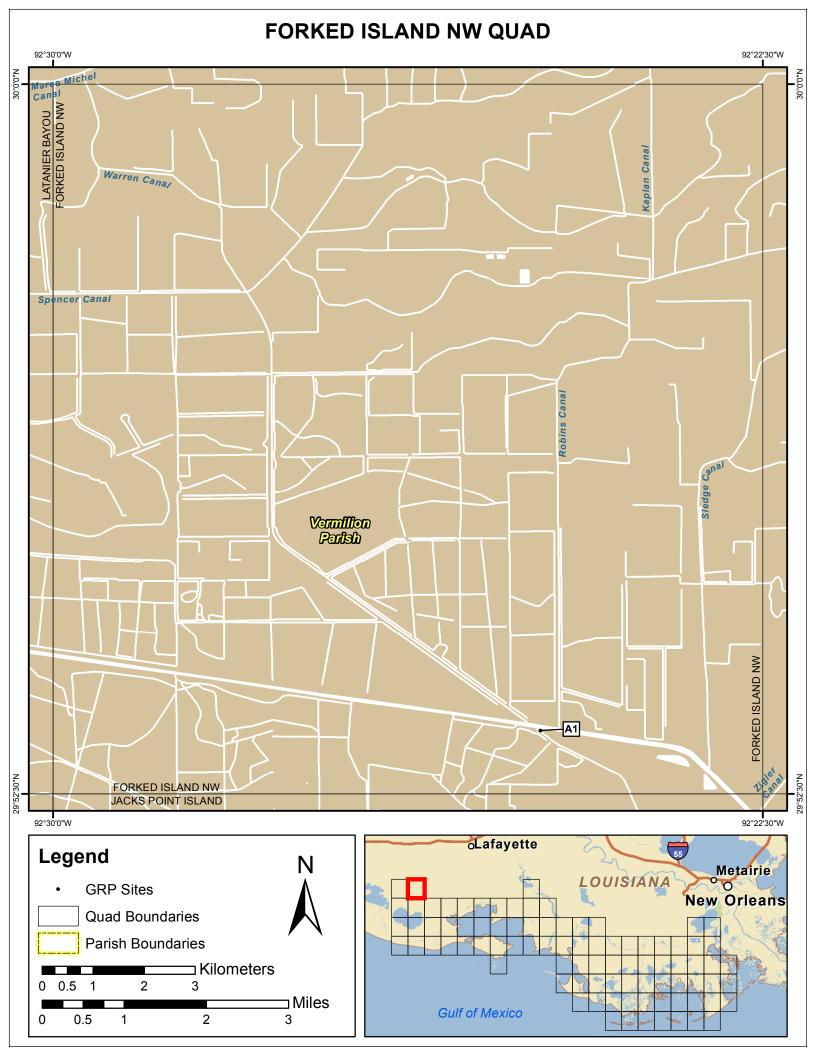
Any modifications or additions to this set of data is welcomed and encouraged. Please contact the USCG MSU Morgan City Contingency Planning Specialist to make any submissions.



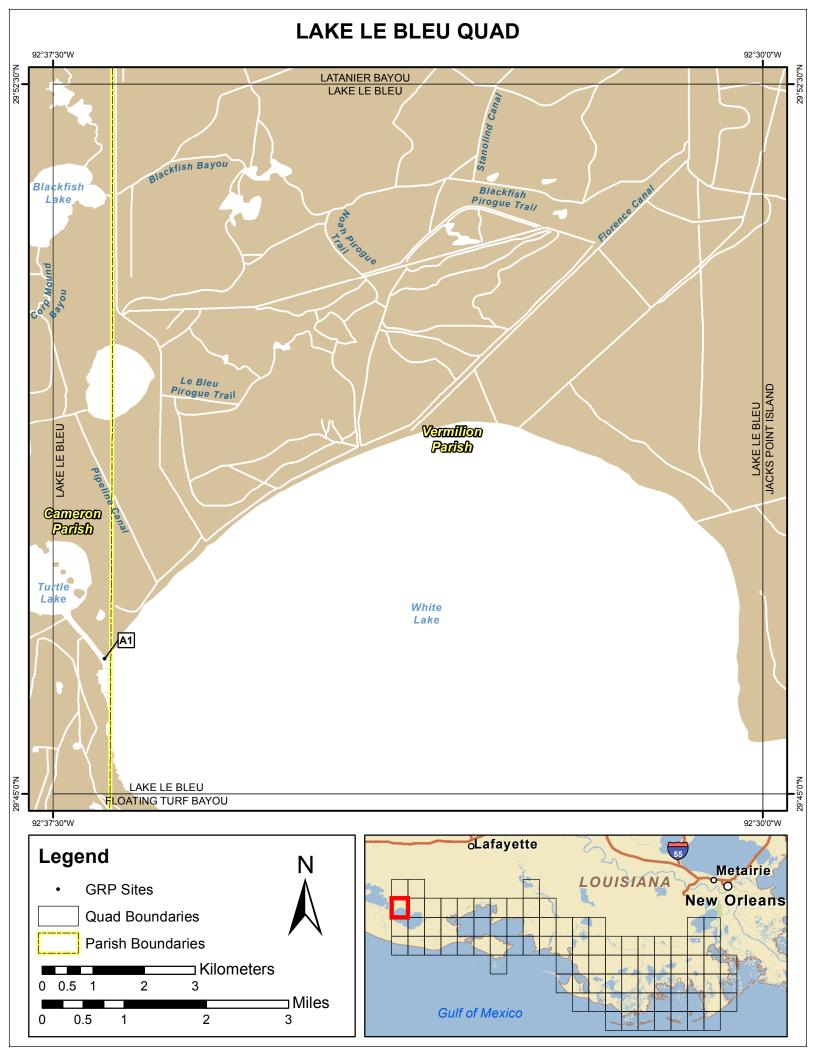


Site Information: A1	Location Information	
Name: Canal at Intracoastal Waterway	Parish: Vermilion	
	Quad Name: Latanier Bayou	
Priority: A	Quad Number: 2909204	
Site Alias: N/A	Mile Marker: 184.4	
Site Description: State Property part of White Lake	Managed (Y/N)?: Y - Wildlife Area	
Wetlands Conservation Area	Latitude: 29° 54' 02.623" N	
	Longitude: 92° 30' 47.487" W	
Response Cor	nsiderations	
Site Strategy: Exclusion Booming	Site Strategy Comments:	
Site Waterbody Type: Narrow Channel		
Current Wave Action: Currents <1 kt		
Waterbody Opening: < 500 ft		
Resources	s At Risk	
ESI Code: 10C	Resources At Risk Comments:	
ESI Description 10C: Freshwater swamps	Sensitive habitat and reintroduction site for whooping cranes	
Contact Information		
Contact: LDWF	Special Contact:	
Site Statistics		
Submitted By DEQ-Shane Miller and Steve Lorio	State Submitter: DEQ-Shane Miller and Steve Lorio	
Submit Date: 2013.04.16	State Comments: Sensitive Habitat	

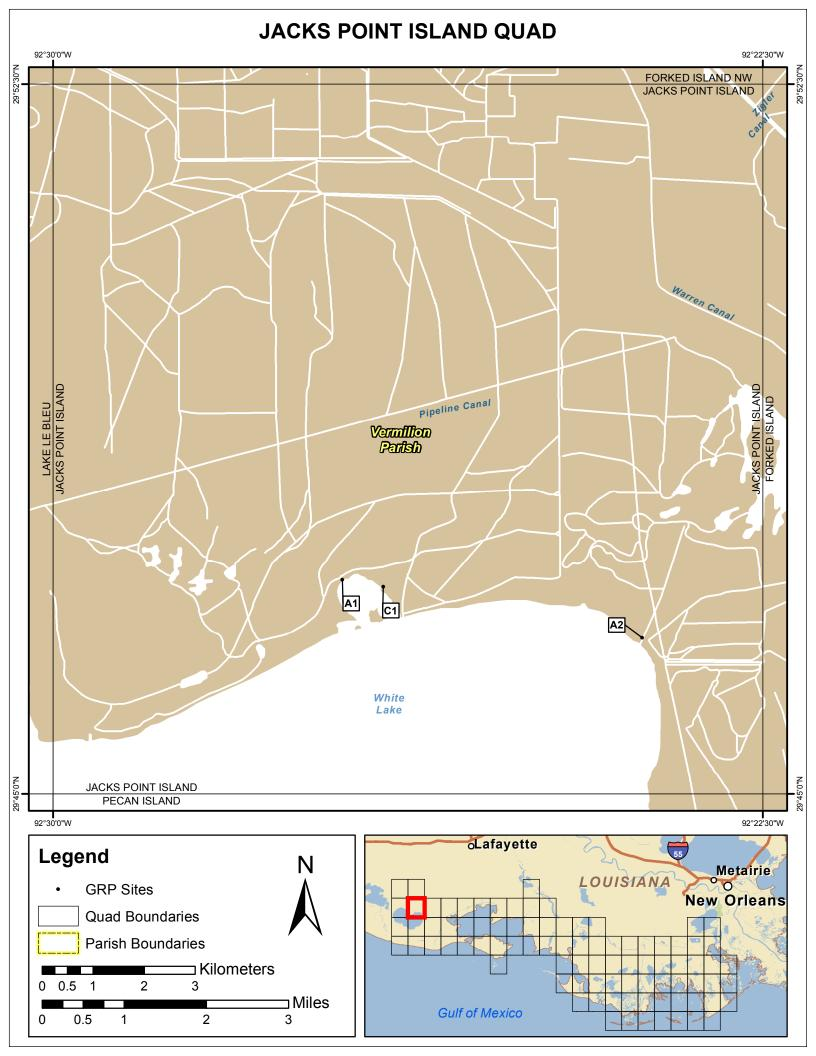
Site Information: B1	Location Information	
Name: White Lake Wetlands Conservation	Parish: Vermilion	
	Quad Name: Latanier Bayou	
Priority: B	Quad Number: 2909204	
Site Alias: N/A	Mile Marker:	
Site Description: State Property part of White Lake	Managed (Y/N)?: Y - Wildlife Area	
Wetlands Conservation Area	Latitude: 29° 53' 42.086" N	
	Longitude: 92° 30' 48.395" W	
Response Cor	nsiderations	
Site Strategy: Exclusion Booming	Site Strategy Comments:	
Site Waterbody Type: Narrow Channel		
Current Wave Action: Currents <1 kt		
Waterbody Opening: < 500 ft		
Resources	At Risk	
ESI Code: 10C	Resources At Risk Comments:	
ESI Description 10C: Freshwater swamps	Sensitive habitat and reintroduction site for whooping cranes	
Contact Inf	ormation	
Contact: LDWF	Special Contact:	
Site Statistics		
Submitted By LDWF-DJ Garland and Cassidy Lejeune	State Submitter: LDWF/Lafourche Parish	
Submit Date: 2013.04.16	State Comments:	



Site Information: A1	Location Information	
Name: Canal at Intracoastal Waterway	Parish: Vermilion	
	Quad Name: Forked Island NW	
Priority: A	Quad Number: 2909205	
Site Alias: N/A	Mile Marker: 178.6	
Site Description: Sensitive Habitat	Managed (Y/N)?: N	
	Latitude: 29° 53' 10.145" N	
	Longitude: 92° 24' 50.923" W	
Response Cor	nsiderations	
Site Strategy: Exclusion Booming	Site Strategy Comments:	
Site Waterbody Type: Narrow Channel		
Current Wave Action: Currents <1 kt		
Waterbody Opening: < 500 ft		
Resources	s At Risk	
ESI Code: 10B	Resources At Risk Comments:	
ESI Description 10B: Freshwater marshes	Sensitive Habitat	
Contact Inf	ormation	
Contact: N/A	Special Contact:	
Site Statistics		
Submitted By DEQ-Shane Miller and Steve Lorio	State Submitter: DEQ-Shane Miller and Steve Lorio	
Submit Date: 2013.04.16	State Comments: Sensitive Habitat	



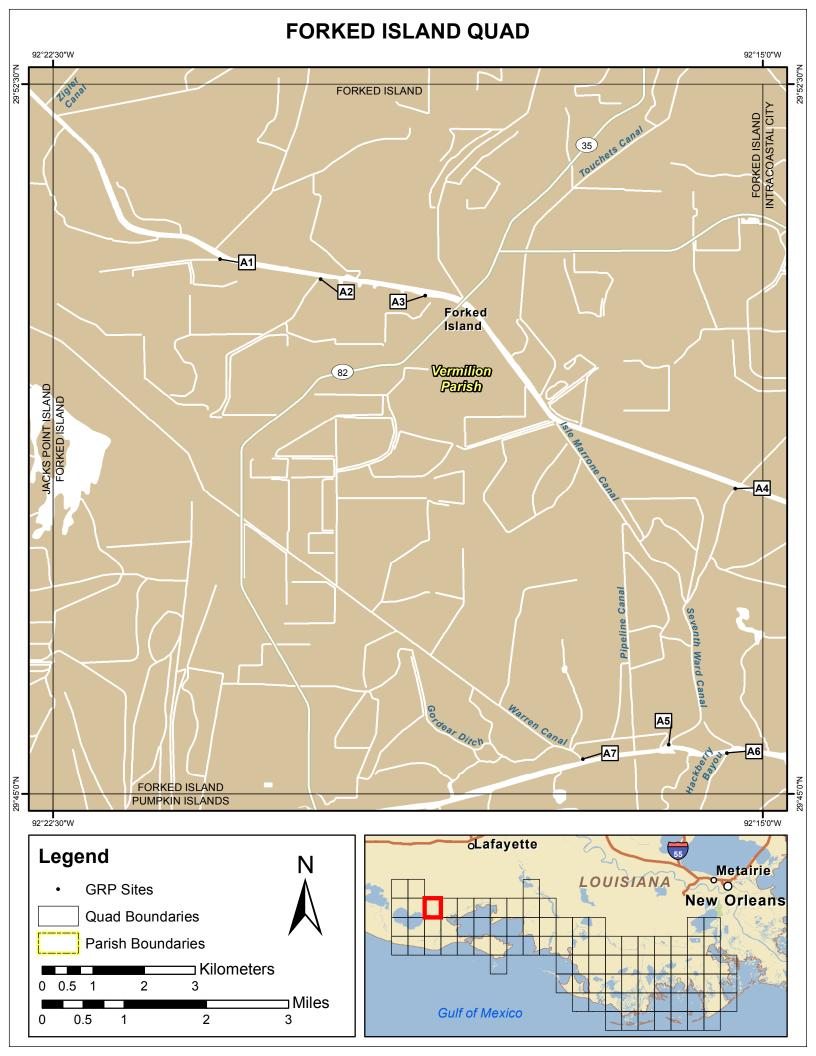
Site Information: A1	Location Information	
Name: Mouth of Turtle Lake / White Lake Inlet	Parish: Vermilion	
	Quad Name: Lake Le Bleu	
Priority: A	Quad Number: 2909212	
Site Alias: N/A	Mile Marker:	
Site Description: Sensitive Habitat	Managed (Y/N)?: N	
	Latitude: 29° 46' 25.552" N	
	Longitude: 92° 36' 57.455" W	
Response Cor	nsiderations	
Site Strategy: Exclusion Booming	Site Strategy Comments:	
Site Waterbody Type: Narrow Tidal Channel		
Current Wave Action: Currents <1 kt		
Waterbody Opening: < 500 ft		
Resources	s At Risk	
ESI Code: 10D	Resources At Risk Comments:	
ESI Description 10D: Scrub-shrub wetlands	Sensitive Habitat	
Contact Information		
Contact: N/A	Special Contact:	
Site Stat	tistics	
Submitted By DEQ-Shane Miller and Steve Lorio	State Submitter: DEQ-Shane Miller and Steve Lorio	
Submit Date: 2013.04.16	State Comments: Sensitive Habitat	



Site Information: A1	Location Information		
Name: Canal (north)	Parish: Vermilion		
	Quad Name: Jacks Point Island		
Priority: A	Quad Number: 2909213		
Site Alias: N/A	Mile Marker:		
Site Description: State Property part of White Lake	Managed (Y/N)?: Y - Wildlife Area		
Wetlands Conservation Area	Latitude: 29° 47' 15.948" N		
	Longitude: 92° 26' 56.627" W		
Response Cor	nsiderations		
Site Strategy: Exclusion Booming	Site Strategy Comments:		
Site Waterbody Type: Narrow Tidal Channel			
Current Wave Action: Currents <1 kt			
Waterbody Opening: < 500 ft			
Resources	s At Risk		
ESI Code: 10B	Resources At Risk Comments:		
ESI Description 10B: Freshwater marshes	Sensitive habitat and reintroduction site for whooping cranes		
Contact Information			
Contact: LDWF	Special Contact:		
Site Stat	Site Statistics		
Submitted By DEQ-Shane Miller and Steve Lorio	State Submitter: DEQ-Shane Miller and Steve Lorio		
Submit Date: 2013.04.16	State Comments: Sensitive Habitat		

Site Information: A2	Location Information	
Name: Canal (south)	Parish: Vermilion	
	Quad Name: Jacks Point Island	
Priority: A	Quad Number: 2909213	
Site Alias: N/A	Mile Marker:	
Site Description: Sensitive Habitat	Managed (Y/N)?: N	
	Latitude: 29° 46' 38.960" N	
	Longitude: 92° 23' 46.453" W	
Response Cor	nsiderations	
Site Strategy: Exclusion Booming	Site Strategy Comments:	
Site Waterbody Type: Narrow Tidal Channel		
Current Wave Action: Currents <1 kt		
Waterbody Opening: < 500 ft		
Resources	At Risk	
ESI Code: 10C	Resources At Risk Comments:	
ESI Description 10C: Freshwater swamps		
Contact Information		
Contact: N/A	Special Contact:	
Site Statistics		
Submitted By DEQ-Shane Miller and Steve Lorio	State Submitter: DEQ-Shane Miller and Steve Lorio	
Submit Date: 2013.04.16	State Comments: Sensitive Habitat	

Site Information: C1	Location Information	
Name: Clear Lake Inlet	Parish: Vermilion	
	Quad Name: Jacks Point Island	
Priority: C	Quad Number: 2909213	
Site Alias: N/A	Mile Marker:	
Site Description: State Property part of White Lake	Managed (Y/N)?: Y - Wildlife Area	
Wetlands Conservation Area	Latitude: 29° 47' 11.415" N	
	Longitude: 92° 26' 30.696" W	
Response Cor	nsiderations	
Site Strategy: Exclusion Booming	Site Strategy Comments:	
Site Waterbody Type: Narrow Tidal Channel		
Current Wave Action: Currents <1 kt		
Waterbody Opening: < 500 ft		
Resources	s At Risk	
ESI Code: 10B	Resources At Risk Comments:	
ESI Description 10B: Freshwater marshes	Sensitive habitat and reintroduction site for whooping cranes	
Contact Information		
Contact: LDWF	Special Contact:	
Site Stat	tistics	
Submitted By DNR/CPRA	State Submitter: DNR/CPRA	
Submit Date: 2013.04.16	State Comments:	



Site Information: A1	Location Information	
Name: Canal at Intracoastal Waterway (west)	Parish: Vermilion	
	Quad Name: Forked Island	
Priority: A	Quad Number: 2909214	
Site Alias: N/A	Mile Marker: 172.8	
Site Description: Sensitive Habitat	Managed (Y/N)?: N	
	Latitude: 29° 50' 39.051" N	
	Longitude: 92° 20' 44.132" W	
Response Cor	nsiderations	
Site Strategy: Exclusion Booming	Site Strategy Comments:	
Site Waterbody Type: Narrow Channel		
Current Wave Action: Currents <1 kt		
Waterbody Opening: < 500 ft		
Resources	s At Risk	
ESI Code: 10C	Resources At Risk Comments:	
ESI Description 10C: Freshwater swamps	Sensitive Habitat	
Contact Information		
Contact: N/A	Special Contact:	
Site Stat	tistics	
Submitted By DEQ-Shane Miller and Steve Lorio	State Submitter: DEQ-Shane Miller and Steve Lorio	
Submit Date: 2013.04.16	State Comments: Sensitive Habitat	

Site Information: A2	Location Information	
Name: Bayou at Intracoastal Waterway (west)	Parish: Vermilion	
	Quad Name: Forked Island	
Priority: A	Quad Number: 2909214	
Site Alias: N/A	Mile Marker: 171.7	
Site Description: Sensitive Habitat	Managed (Y/N)?: N	
	Latitude: 29° 50' 26.425" N	
	Longitude: 92° 19' 40.428" W	
Response Cor	nsiderations	
Site Strategy: Exclusion Booming	Site Strategy Comments:	
Site Waterbody Type: Narrow Channel		
Current Wave Action: Currents <1 kt		
Waterbody Opening: < 500 ft		
Resources	s At Risk	
ESI Code: 10C	Resources At Risk Comments:	
ESI Description 10C: Freshwater swamps	Sensitive Habitat	
Contact Information		
Contact: N/A	Special Contact:	
Site Stat	tistics	
Submitted By DEQ-Shane Miller and Steve Lorio	State Submitter: DEQ-Shane Miller and Steve Lorio	
Submit Date: 2013.04.16	State Comments: Sensitive Habitat	

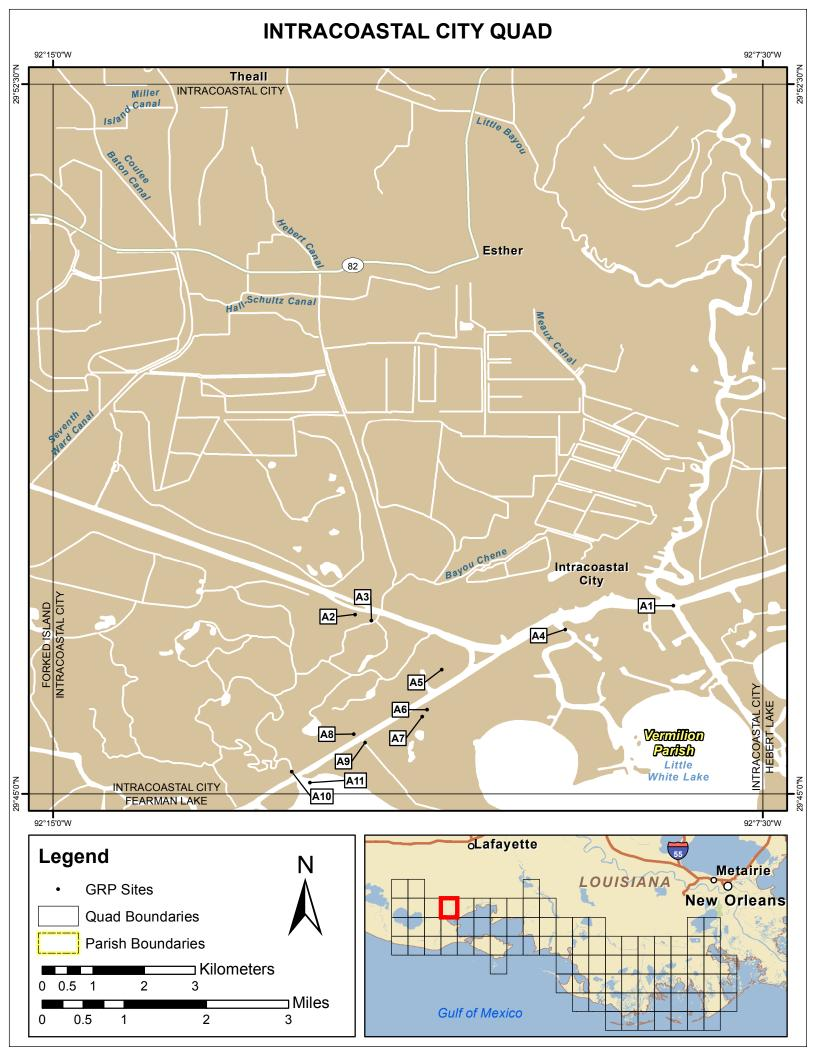
Site Information: A3	Location Information
Name: Canal at Intracoastal Waterway (east)	Parish: Vermilion
	Quad Name: Forked Island
Priority: A	Quad Number: 2909214
Site Alias: N/A	Mile Marker: 170.7
Site Description: Sensitive Habitat	Managed (Y/N)?: N
	Latitude: 29° 50' 16.004" N
	Longitude: 92° 18' 34.110" W
Response Cor	nsiderations
Site Strategy: Exclusion Booming	Site Strategy Comments:
Site Waterbody Type: Narrow Channel	
Current Wave Action: Currents <1 kt	
Waterbody Opening: < 500 ft	
Resources	At Risk
ESI Code: 10C	Resources At Risk Comments:
ESI Description 10C: Freshwater swamps	Sensitive Habitat
Contact Information	
Contact: N/A	Special Contact:
Site Stat	tistics
Submitted By DEQ-Steve Miller and Steve Lorio	State Submitter: DEQ-Steve Miller and Steve Lorio
Submit Date: 2013.04.16	State Comments: Sensitive Habitat

Site Information: A4	Location Information	
Name: Bayou at Intracoastal Waterway (east)	Parish: Vermilion	
	Quad Name: Forked Island	
Priority: A	Quad Number: 2909214	
Site Alias: N/A	Mile Marker: 166.5	
Site Description: Sensitive Habitat	Managed (Y/N)?: N	
Site Description. Consitive Habitat	Latitude: 29° 48' 13.472" N	
	Longitude: 92° 15' 17.423" W	
Response Cor	nsiderations	
Site Strategy: Deflection Booming	Site Strategy Comments:	
Site Waterbody Type: Narrow Tidal Channel		
Current Wave Action: Current >1 kt		
Waterbody Opening: < 500 ft		
Resources	s At Risk	
ESI Code: 10D	Resources At Risk Comments:	
ESI Description 10D: Scrub-shrub wetlands	Sensitive Habitat	
Contact Information		
Contact: N/A	Special Contact:	
Site Stat	tistics	
Submitted By DEQ-Shane Miller and Steve Lorio	State Submitter: DEQ-Shane Miller and Steve Lorio	
Submit Date: 2013.04.16	State Comments: Sensitive Habitat	

Site Information: A5	Location Information	
Name: Bayou at Schooner Bayou	Parish: Vermilion	
	Quad Name: Forked Island	
Priority: A	Quad Number: 2909214	
Site Alias: N/A	Mile Marker:	
Site Description: Sensitive Habitat	Managed (Y/N)?: N	
	Latitude: 29° 45' 31.207" N	
	Longitude: 92° 15' 59.703" W	
Response Cor	nsiderations	
Site Strategy: Exclusion Booming	Site Strategy Comments:	
Site Waterbody Type: Narrow Tidal Channel		
Current Wave Action: Currents <1 kt		
Waterbody Opening: < 500 ft		
Resources	At Risk	
ESI Code: 10A	Resources At Risk Comments:	
ESI Description 10A: Salt- and brackish-water marshes	Sensitive Habitat	
Contact Information		
Contact: N/A	Special Contact:	
Site Stat	tistics	
Submitted By DEQ-Shane Miller and Steve Lorio	State Submitter: DEQ-Shane Miller and Steve Lorio	
Submit Date: 2013.04.16	State Comments: Sensitive Habitat	

Site Information: A6	Location Information
Name: Bayou off Schooner Bayou	Parish: Vermilion
	Quad Name: Forked Island
Priority: A	Quad Number: 2909214
Site Alias: N/A	Mile Marker:
Site Description: Sensitive Habitat	Managed (Y/N)?: N
	Latitude: 29° 45' 25.986" N
	Longitude: 92° 15' 22.619" W
Response Cor	siderations
Site Strategy: Exclusion Booming	Site Strategy Comments:
Site Waterbody Type: Narrow Tidal Channel	
Current Wave Action: Currents <1 kt	
Waterbody Opening: < 500 ft	
Resources	At Risk
ESI Code: 10A	Resources At Risk Comments:
ESI Description 10A: Salt- and brackish-water marshes	Sensitive Habitat
Contact Information	
Contact: N/A	Special Contact:
Site Stat	istics
Submitted By DEQ-Shane Miller and Steve Lorio	State Submitter: DEQ-Shane Miller and Steve Lorio
Submit Date: 2013.04.16	State Comments: Sensitive Habitat

Site Information: A7	Location Information
Name: Canal at Schooner Bayou	Parish: Vermilion
	Quad Name: Forked Island
Priority: A	Quad Number: 2909214
Site Alias: N/A	Mile Marker:
Site Description: Sensitive Habitat	Managed (Y/N)?: N
	Latitude: 29° 45' 21.989" N
	Longitude: 92° 16' 53.898" W
Response Cor	nsiderations
Site Strategy: Exclusion Booming	Site Strategy Comments:
Site Waterbody Type: Narrow Tidal Channel	
Current Wave Action: Currents <1 kt	
Waterbody Opening: < 500 ft	
Resources	s At Risk
ESI Code: 10C	Resources At Risk Comments:
ESI Description 10C: Freshwater swamps	Sensitive Habitat
Contact Inf	ormation
Contact: N/A	Special Contact:
Site Stat	tistics
Submitted By DEQ-Shane Miller and Steve Lorio	State Submitter: DEQ-Shane Miller and Steve Lorio
Submit Date: 2013.04.16	State Comments: Sensitive Habitat



Site Information: A1	Location Information
Name: 4 Mile Canal	Parish: Vermilion
	Quad Name: Intracoastal City
Priority: A	Quad Number: 2909215
Site Alias: Intracoastal City	Mile Marker: 159.0
Site Description: Primary Inlet	Managed (Y/N)?: N
She Description. I findary milet	Latitude: 29° 46' 59.256" N
	Longitude: 92° 08' 26.607" W
Response Cor	nsiderations
Site Strategy: Deflection Booming	Site Strategy Comments:
Site Waterbody Type: Narrow Tidal Channel	
Current Wave Action: Current >1 kt	
Waterbody Opening: 500-1000 ft	
Resources	s At Risk
ESI Code: 10A	Resources At Risk Comments:
ESI Description 10A: Salt- and brackish-water marshes	High Economic Values
Contact Information	
Contact: N/A	Special Contact:
Site Sta	tistics
Submitted By Rebecca Broussard	State Submitter: DEQ/Vermilion Parish/LDWF/DNR/CPRA
Submit Date: 2012.09.12	State Comments: Agencies Concur with point

Site Information: A2	Location Information	
Name: Bayous at Intracoastal Waterway (north)	Parish: Vermilion	
	Quad Name: Intracoastal City	
Priority: A	Quad Number: 2909215	
Site Alias: N/A	Mile Marker: 162.6, 162.7	
Site Description: Sensitive Habitat	Managed (Y/N)?: N	
	Latitude: 29° 46' 53.862" N	
	Longitude: 92° 11' 48.479" W	
Response Cor	nsiderations	
Site Strategy: Exclusion Booming	Site Strategy Comments:	
Site Waterbody Type: Narrow Tidal Channel		
Current Wave Action: Currents <1 kt		
Waterbody Opening: < 500 ft		
Resources	a At Risk	
ESI Code: 10A	Resources At Risk Comments:	
ESI Description 10A: Salt- and brackish-water marshes	Sensitive Habitat	
Contact Information		
Contact: N/A	Special Contact:	
Site Stat	tistics	
Submitted By DEQ-Shane Miller and Steve Lorio	State Submitter: DEQ-Shane Miller and Steve Lorio	
Submit Date: 2013.04.16	State Comments: Sensitive Habitat	

Site Information: A3	Location Information	
Name: Bayous at Intracoastal Waterway (south)	Parish: Vermilion	
	Quad Name: Intracoastal City	
Priority: A	Quad Number: 2909215	
Site Alias: N/A	Mile Marker: 162.6, 162.7	
Site Description: Sensitive Habitat	Managed (Y/N)?: N	
She Description. Consilive Habitat	Latitude: 29° 46' 49.711" N	
	Longitude: 92° 11' 38.078" W	
Response Cor	nsiderations	
Site Strategy: Exclusion Booming	Site Strategy Comments:	
Site Waterbody Type: Narrow Tidal Channel		
Current Wave Action: Currents <1 kt		
Waterbody Opening: < 500 ft		
Resources	s At Risk	
ESI Code: 10A	Resources At Risk Comments:	
ESI Description 10A: Salt- and brackish-water marshes	Sensitive Habitat	
Contact Information		
Contact: N/A	Special Contact:	
Site Stat	tistics	
Submitted By DEQ-Shane Miller and Steve Lorio	State Submitter: DEQ-Shane Miller and Steve Lorio	
Submit Date: 2013.04.16	State Comments: Sensitive Habitat	

Site Information: A4	Location Information	
Name: Old Vermilion / Bayou at Intracoastal Waterway	Parish: Vermilion	
	Quad Name: Intracoastal City	
Priority: A	Quad Number: 2909215	
Site Alias: N/A	Mile Marker:	
Site Description: Inlet To Marsh From Bay	Managed (Y/N)?: N	
one besonption. Infort to Maron From Bay	Latitude: 29° 46' 44.196" N	
	Longitude: 92° 09' 35.073" W	
Response Cor	siderations	
Site Strategy: Deflection Booming	Site Strategy Comments:	
Site Waterbody Type: Narrow Tidal Channel		
Current Wave Action: Current >1 kt		
Waterbody Opening: < 500 ft		
Resources	At Risk	
ESI Code: 10A	Resources At Risk Comments:	
ESI Description 10A: Salt- and brackish-water marshes	Inlet To Marsh From Bay	
Contact Information		
Contact: N/A	Special Contact:	
Site Statistics		
Submitted By LDWF-DJ Garland and Cassidy Lejeune	State Submitter: LDWF/Lafourche Parish	
Submit Date: 2013.04.16	State Comments:	

Site Information: A5	Location Information
Name: Canal at Freshwater Bayou	Parish: Vermilion
	Quad Name: Intracoastal City
Priority: A	Quad Number: 2909215
Site Alias: N/A	Mile Marker:
Site Description: Sensitive Habitat	Managed (Y/N)?: N
	Latitude: 29° 46' 18.817" N
	Longitude: 92° 10' 53.534" W
Response Cor	nsiderations
Site Strategy: Exclusion Booming	Site Strategy Comments:
Site Waterbody Type: Narrow Tidal Channel	
Current Wave Action: Currents <1 kt	
Waterbody Opening: < 500 ft	
Resources	At Risk
ESI Code: 10A	Resources At Risk Comments:
ESI Description 10A: Salt- and brackish-water marshes	Sensitive Habitat
Contact Inf	ormation
Contact: N/A	Special Contact:
Site Stat	istics
Submitted By DEQ-Shane Miller and Steve Lorio	State Submitter: DEQ-Shane Miller and Steve Lorio
Submit Date: 2013.04.16	State Comments: Sensitive Habitat

Site Information: A6	Location Information	
Name: Bayous at Freshwater Bayou (north)	Parish: Vermilion	
	Quad Name: Intracoastal City	
Priority: A	Quad Number: 2909215	
Site Alias: N/A	Mile Marker:	
Site Description: Sensitive Habitat	Managed (Y/N)?: N	
	Latitude: 29° 45' 53.411" N	
	Longitude: 92° 11' 02.783" W	
Response Cor	nsiderations	
Site Strategy: Exclusion Booming	Site Strategy Comments:	
Site Waterbody Type: Narrow Tidal Channel		
Current Wave Action: Currents <1 kt		
Waterbody Opening: < 500 ft		
Resources	a At Risk	
ESI Code: 10A	Resources At Risk Comments:	
ESI Description 10A: Salt- and brackish-water marshes	Sensitive Habitat	
Contact Information		
Contact: N/A	Special Contact:	
Site Stat	tistics	
Submitted By DEQ-Shane Miller and Steve Lorio	State Submitter: DEQ-Shane Miller and Steve Lorio	
Submit Date: 2013.04.16	State Comments: Sensitive Habitat	

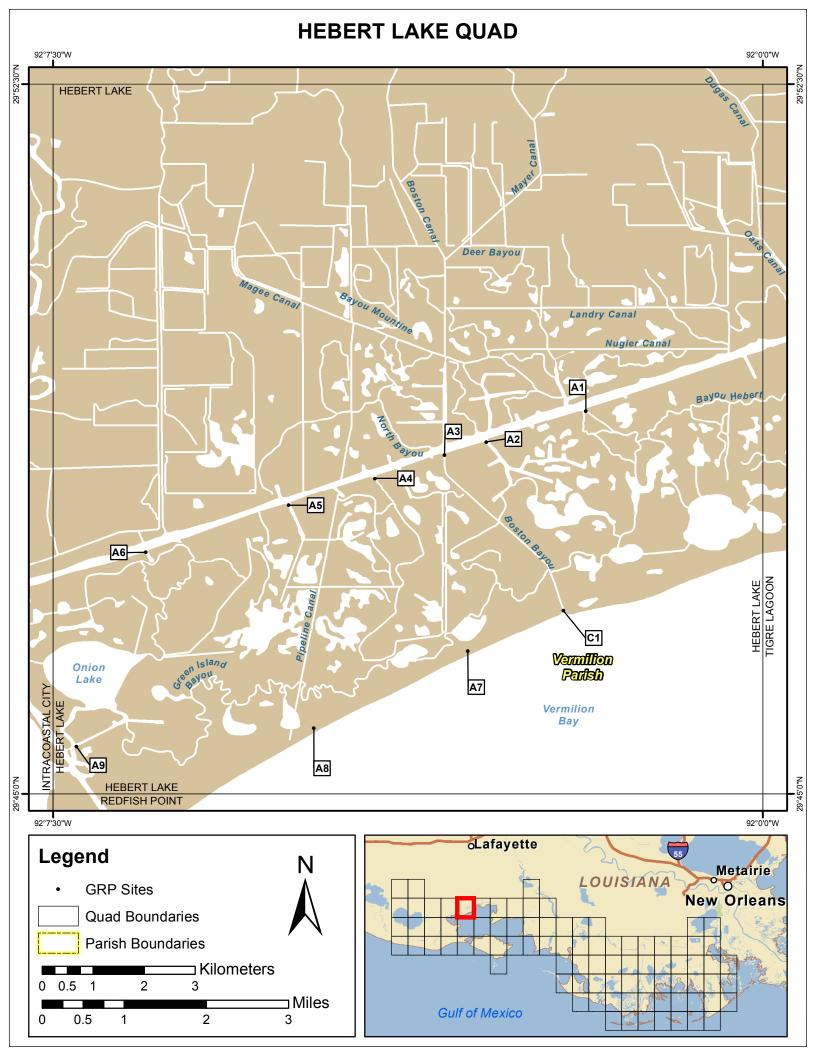
Site Information: A7	Location Information	
Name: Bayous at Freshwater Bayou (south)	Parish: Vermilion	
	Quad Name: Intracoastal City	
Priority: A	Quad Number: 2909215	
Site Alias: N/A	Mile Marker:	
Site Description: Sensitive Habitat	Managed (Y/N)?: N	
	Latitude: 29° 45' 48.953" N	
	Longitude: 92° 11' 05.816" W	
Response Cor	nsiderations	
Site Strategy: Exclusion Booming	Site Strategy Comments:	
Site Waterbody Type: Narrow Tidal Channel		
Current Wave Action: Currents <1 kt		
Waterbody Opening: < 500 ft		
Resources	At Risk	
ESI Code: 10A	Resources At Risk Comments:	
ESI Description 10A: Salt- and brackish-water marshes	Sensitive Habitat	
Contact Information		
Contact: N/A	Special Contact:	
Site Stat	tistics	
Submitted By DEQ-Shane Miller and Steve Lorio	State Submitter: DEQ-Shane Miller and Steve Lorio	
Submit Date: 2013.04.16	State Comments: Sensitive Habitat	

Site Information: A8	Location Information	
Name: Canals off Freshwater Bayou (north)	Parish: Vermilion	
	Quad Name: Intracoastal City	
Priority: A	Quad Number: 2909215	
Site Alias: N/A	Mile Marker:	
Site Description: Sensitive Habitat	Managed (Y/N)?: N	
	Latitude: 29° 45' 37.863" N	
	Longitude: 92° 11' 49.339" W	
Response Cor	nsiderations	
Site Strategy: Exclusion Booming	Site Strategy Comments:	
Site Waterbody Type: Narrow Tidal Channel		
Current Wave Action: Currents <1 kt		
Waterbody Opening: < 500 ft		
Resources	At Risk	
ESI Code: 10C	Resources At Risk Comments:	
ESI Description 10C: Freshwater swamps	Sensitive Habitat	
Contact Information		
Contact: N/A	Special Contact:	
Site Stat	tistics	
Submitted By DEQ-Shane Miller and Steve Lorio	State Submitter: DEQ-Shane Miller and Steve Lorio	
Submit Date: 2013.04.16	State Comments: Sensitive Habitat	

Site Information: A9	Location Information	
Name: Canals off Freshwater Bayou (south)	Parish: Vermilion	
	Quad Name: Intracoastal City	
Priority: A	Quad Number: 2909215	
Site Alias: N/A	Mile Marker:	
Site Description: Sensitive Habitat	Managed (Y/N)?: N	
	Latitude: 29° 45' 32.359" N	
	Longitude: 92° 11' 42.186" W	
Response Cor	nsiderations	
Site Strategy: Exclusion Booming	Site Strategy Comments:	
Site Waterbody Type: Narrow Tidal Channel		
Current Wave Action: Currents <1 kt		
Waterbody Opening: < 500 ft		
Resources	s At Risk	
ESI Code: 10A	Resources At Risk Comments:	
ESI Description 10A: Salt- and brackish-water marshes	Sensitive Habitat	
Contact Information		
Contact: N/A	Special Contact:	
Site Stat	tistics	
Submitted By DEQ-Shane Miller and Steve Lorio	State Submitter: DEQ-Shane Miller and Steve Lorio	
Submit Date: 2013.04.16	State Comments: Sensitive Habitat	

Site Information: A10	Location Information
Name: Bayous at Freshwater Bayou	Parish: Vermilion
	Quad Name: Intracoastal City
Priority: A	Quad Number: 2909215
Site Alias: N/A	Mile Marker:
Site Description: Sensitive Habitat	Managed (Y/N)?: N
	Latitude: 29° 45' 13.855" N
	Longitude: 92° 12' 28.726" W
Response Cor	nsiderations
Site Strategy: Deflection Booming	Site Strategy Comments:
Site Waterbody Type: Narrow Tidal Channel	
Current Wave Action: Current >1 kt	
Waterbody Opening: < 500 ft	
Resources	s At Risk
ESI Code: 10D	Resources At Risk Comments:
ESI Description 10D: Scrub-shrub wetlands	Sensitive Habitat
Contact Information	
Contact: N/A	Special Contact:
Site Stat	tistics
Submitted By DEQ-Shane Miller and Steve Lorio	State Submitter: DEQ-Shane Miller and Steve Lorio
Submit Date: 2013.04.16	State Comments: Sensitive Habitat

Site Information: A11	Location Information	
Name: Little Vermilion Bay	Parish: Vermilion	
	Quad Name: Intracoastal City	
Priority: A	Quad Number: 2909215	
Site Alias: None	Mile Marker:	
Site Description: Primary Inlet	Managed (Y/N)?: Y - Wildlife Area	
	Latitude: 29° 45' 07.068" N	
	Longitude: 92° 12' 17.194" W	
Response Considerations		
Site Strategy: Deferred Action	Site Strategy Comments:	
Site Waterbody Type: Narrow Tidal Channel		
Current Wave Action: Current >1 kt		
Waterbody Opening: 1500-2000 ft		
Resources	s At Risk	
ESI Code: 10A	Resources At Risk Comments:	
ESI Description 10A: Salt- and brackish-water marshes	Paul Rainey Refuge	
Contact Information		
Contact: N/A	Special Contact:	
Site Statistics		
Submitted By Rebecca Broussard	State Submitter: DEQ/Vermilion Parish/LDWF/DNR/CPRA	
Submit Date: 2012.09.12	State Comments: Agencies Concur with point	



Site Information: A1	Location Information	
Name: Multiple Canals	Parish: Vermilion	
	Quad Name: Hebert Lake	
Priority: A	Quad Number: 2909216	
Site Alias: N/A	Mile Marker: 152.1	
Site Description: Sensitive Habitat	Managed (Y/N)?: N	
one beschption. Consilve habitat	Latitude: 29° 49' 02.668" N	
	Longitude: 92° 01' 52.086" W	
Response Considerations		
Site Strategy: Deflection Booming	Site Strategy Comments:	
Site Waterbody Type: Narrow Tidal Channel		
Current Wave Action: Current >1 kt		
Waterbody Opening: < 500 ft		
Resources At Risk		
ESI Code: 10A	Resources At Risk Comments:	
ESI Description 10A: Salt- and brackish-water marshes	Sensitive Habitat	
Contact Information		
Contact: N/A	Special Contact:	
Site Statistics		
Submitted By DEQ-Shane Miller and Steve Lorio	State Submitter: DEQ-Shane Miller and Steve Lorio	
Submit Date: 2013.04.16	State Comments:	

Site Information: A2	Location Information	
Name: Multiple Canals off Intracoastal Waterway (north)	Parish: Vermilion	
	Quad Name: Hebert Lake	
Priority: A	Quad Number: 2909216	
Site Alias: N/A	Mile Marker: 153.2, 153.7	
Site Description: Sensitive Habitat	Managed (Y/N)?: N	
	Latitude: 29° 48' 43.150" N	
	Longitude: 92° 02' 55.244" W	
Response Considerations		
Site Strategy: Deflection Booming	Site Strategy Comments:	
Site Waterbody Type: Narrow Tidal Channel		
Current Wave Action: Current >1 kt		
Waterbody Opening: < 500 ft		
Resources At Risk		
ESI Code: 10C	Resources At Risk Comments:	
ESI Description 10C: Freshwater swamps	Sensitive Habitat	
Contact Information		
Contact: N/A	Special Contact:	
Site Statistics		
Submitted By DEQ-Shane Miller and Steve Lorio	State Submitter: DEQ-Shane Miller and Steve Lorio	
Submit Date: 2013.04.16	State Comments:	

Site Information: A3	Location Information
Name: Multiple Canals off Intracoastal Waterway (south)	Parish: Vermilion
	Quad Name: Hebert Lake
Priority: A	Quad Number: 2909216
Site Alias: N/A	Mile Marker: 153.2, 153.7
Site Description: Sensitive Habitat	Managed (Y/N)?: N
	Latitude: 29° 48' 34.678" N
	Longitude: 92° 03' 21.920" W
Response Cor	nsiderations
Site Strategy: Deflection Booming	Site Strategy Comments:
Site Waterbody Type: Narrow Tidal Channel	
Current Wave Action: Current >1 kt	
Waterbody Opening: < 500 ft	
Resources	At Risk
ESI Code: 10C	Resources At Risk Comments:
ESI Description 10C: Freshwater swamps	Sensitive Habitat
Contact Information	
Contact: N/A	Special Contact:
Site Stat	tistics
Submitted By DEQ-Shane Miller and Steve Lorio	State Submitter: DEQ-Shane Miller and Steve Lorio
Submit Date: 2013.04.16	State Comments:

Site Information: A4	Location Information
Name: Canal off Intracoastal Waterway (north)	Parish: Vermilion
	Quad Name: Hebert Lake
Priority: A	Quad Number: 2909216
Site Alias: N/A	Mile Marker: 154.2
Site Description: Sensitive Habitat	Managed (Y/N)?: N
one beschption. Consilve habitat	Latitude: 29° 48' 20.125" N
	Longitude: 92° 04' 05.990" W
Response Cor	siderations
Site Strategy: Deflection Booming	Site Strategy Comments:
Site Waterbody Type: Narrow Tidal Channel	
Current Wave Action: Current >1 kt	
Waterbody Opening: < 500 ft	
Resources	At Risk
ESI Code: 10A	Resources At Risk Comments:
ESI Description 10A: Salt- and brackish-water marshes	Sensitive Habitat
Contact Information	
Contact: N/A	Special Contact:
Site Stat	istics
Submitted By DEQ-Shane Miller and Steve Lorio	State Submitter: DEQ-Shane Miller and Steve Lorio
Submit Date: 2013.04.16	State Comments: Sensitive Habitat

Site Information: A5	Location Information
Name: Canal off Intracoastal Waterway (central)	Parish: Vermilion
	Quad Name: Hebert Lake
Priority: A	Quad Number: 2909216
Site Alias: N/A	Mile Marker: 156.5
Site Description: Sensitive Habitat	Managed (Y/N)?: N
	Latitude: 29° 48' 03.081" N
	Longitude: 92° 05' 00.608" W
Response Cor	nsiderations
Site Strategy: Exclusion Booming	Site Strategy Comments:
Site Waterbody Type: Narrow Tidal Channel	
Current Wave Action: Currents <1 kt	
Waterbody Opening: < 500 ft	
Resources	s At Risk
ESI Code: 10C	Resources At Risk Comments:
ESI Description 10C: Freshwater swamps	Sensitive Habitat
Contact Information	
Contact: N/A	Special Contact:
Site Stat	tistics
Submitted By DEQ-Shane Miller and Steve Lorio	State Submitter: DEQ-Shane Miller and Steve Lorio
Submit Date: 2013.04.16	State Comments: Sensitive Habitat

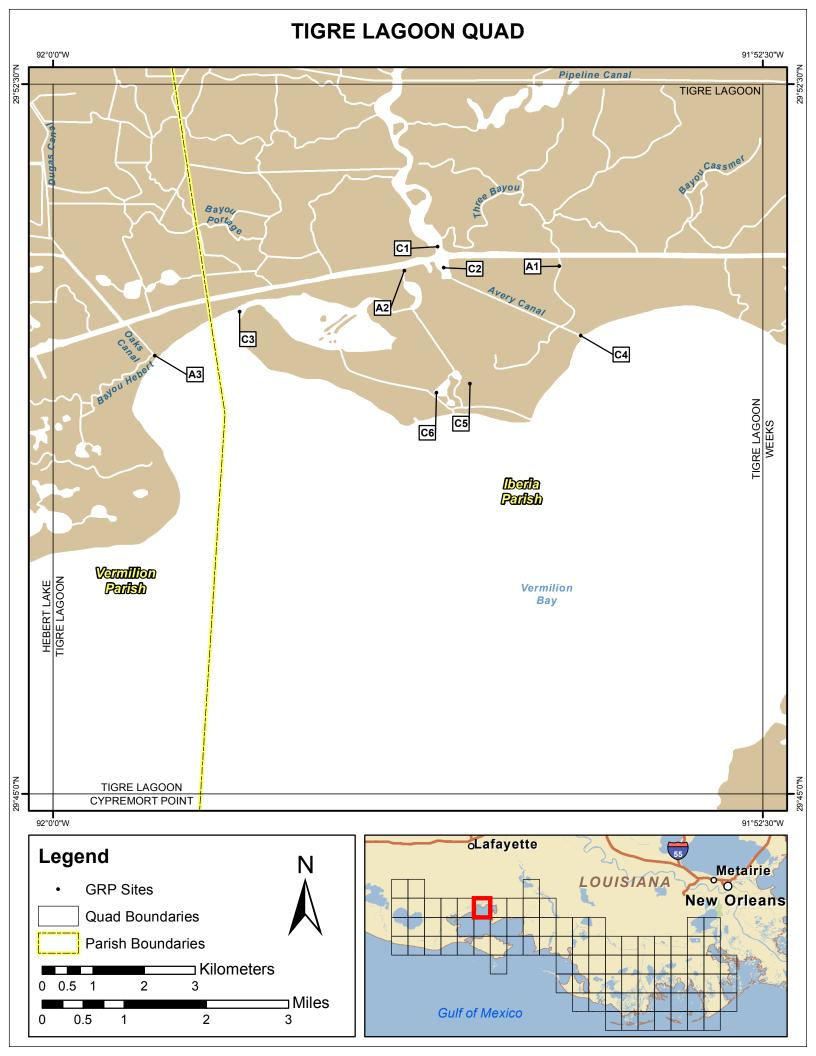
Site Information: A6	Location Information	
Name: Canal off Intracoastal Waterway (south)	Parish: Vermilion	
	Quad Name: Hebert Lake	
Priority: A	Quad Number: 2909216	
Site Alias: N/A	Mile Marker: 157.1	
Site Description: Sensitive Habitat	Managed (Y/N)?: N	
	Latitude: 29° 47' 33.132" N	
	Longitude: 92° 06' 31.309" W	
Response Cor	nsiderations	
Site Strategy: Exclusion Booming	Site Strategy Comments:	
Site Waterbody Type: Narrow Tidal Channel		
Current Wave Action: Currents <1 kt		
Waterbody Opening: < 500 ft		
Resources	At Risk	
ESI Code: 10A	Resources At Risk Comments:	
ESI Description 10A: Salt- and brackish-water marshes	Sensitive Habitat	
Contact Information		
Contact: N/A	Special Contact:	
Site Stat	tistics	
Submitted By DEQ-Shane Miller and Steve Lorio	State Submitter: DEQ-Shane Miller and Steve Lorio	
Submit Date: 2013.04.16	State Comments: Sensitive Habitat	

Site Information: A7	Location Information	
Name: Canal off Vermilion Bay (north)	Parish: Vermilion	
	Quad Name: Hebert Lake	
Priority: A	Quad Number: 2909216	
Site Alias: N/A	Mile Marker:	
Site Description: Sensitive Habitat	Managed (Y/N)?: N	
	Latitude: 29° 46' 30.433" N	
	Longitude: 92° 03' 06.969" W	
Response Cor	nsiderations	
Site Strategy: Exclusion Booming	Site Strategy Comments:	
Site Waterbody Type: Narrow Tidal Channel		
Current Wave Action: Currents <1 kt		
Waterbody Opening: < 500 ft		
Resources	a At Risk	
ESI Code: 10A	Resources At Risk Comments:	
ESI Description 10A: Salt- and brackish-water marshes	Sensitive Habitat	
Contact Information		
Contact: N/A	Special Contact:	
Site Stat	tistics	
Submitted By DEQ-Shane Miller and Steve Lorio	State Submitter: DEQ-Shane Miller and Steve Lorio	
Submit Date: 2013.04.16	State Comments: Sensitive Habitat	

Site Information: A8	Location Information	
Name: Canal off Vermilion Bay (south)	Parish: Vermilion	
	Quad Name: Hebert Lake	
Priority: A	Quad Number: 2909216	
Site Alias: N/A	Mile Marker:	
Site Description: Sensitive Habitat	Managed (Y/N)?: N	
	Latitude: 29° 45' 41.590" N	
	Longitude: 92° 04' 44.649" W	
Response Cor	nsiderations	
Site Strategy: Exclusion Booming	Site Strategy Comments:	
Site Waterbody Type: Narrow Tidal Channel		
Current Wave Action: Currents <1 kt		
Waterbody Opening: < 500 ft		
Resources	At Risk	
ESI Code: 10A	Resources At Risk Comments:	
ESI Description 10A: Salt- and brackish-water marshes	Sensitive Habitat	
Contact Information		
Contact: N/A	Special Contact:	
Site Stat	tistics	
Submitted By DEQ-Shane Miller and Steve Lorio	State Submitter: DEQ-Shane Miller and Steve Lorio	
Submit Date: 2013.04.16	State Comments: Sensitive Habitat	

Site Information: A9	Location Information	
Name: Long Lake / Entrance to Lake Bebe	Parish: Vermilion	
	Quad Name: Hebert Lake	
Priority: A	Quad Number: 2909216	
Site Alias: N/A	Mile Marker:	
Site Description: Sensitive habitat	Managed (Y/N)?: N	
	Latitude: 29° 45' 29.987" N	
	Longitude: 92° 07' 15.205" W	
Response Cor	nsiderations	
Site Strategy: Deflection Booming	Site Strategy Comments:	
Site Waterbody Type: Narrow Tidal Channel		
Current Wave Action: Current >1 kt		
Waterbody Opening: < 500 ft		
Resources	At Risk	
ESI Code: 10A	Resources At Risk Comments:	
ESI Description 10A: Salt- and brackish-water marshes	Inlet To Marsh From Bay	
Contact Information		
Contact: N/A	Special Contact:	
Site Stat	tistics	
Submitted By LDWF-DJ Garland and Cassidy Lejeune	State Submitter: LDWF/Lafourche Parish/LDEQ	
Submit Date: 2013.04.16	State Comments:	

Site Information: C1	Location Information	
Name: Hog Lake Inlet	Parish: Vermilion	
	Quad Name: Hebert Lake	
Priority: C	Quad Number: 2909216	
Site Alias: N/A	Mile Marker:	
Site Description: Inlet	Managed (Y/N)?: N	
	Latitude: 29° 46' 56.064" N	
	Longitude: 92° 02' 06.321" W	
Response Cor	nsiderations	
Site Strategy: Deflection Booming	Site Strategy Comments:	
Site Waterbody Type: Narrow Tidal Channel		
Current Wave Action: Current >1 kt		
Waterbody Opening: < 500 ft		
Resources	s At Risk	
ESI Code: 10A	Resources At Risk Comments:	
ESI Description 10A: Salt- and brackish-water marshes		
Contact Inf	ormation	
Contact: N/A	Special Contact:	
Site Statistics		
Submitted By DNR/CPRA	State Submitter: DNR/CPRA	
Submit Date: 2013.04.16	State Comments:	



Site Information: A1	Location Information
Name: Bayou at Intracoastal Waterway	Parish: Iberia
	Quad Name: Tigre Lagoon
Priority: A	Quad Number: 2909109
Site Alias: N/A	Mile Marker: 144.5
Site Description: Sensitive Habitat	Managed (Y/N)?: N
	Latitude: 29° 50' 34.513" N
	Longitude: 91° 54' 38.915" W
Response Cor	nsiderations
Site Strategy: Deflection Booming	Site Strategy Comments:
Site Waterbody Type: Narrow Tidal Channel	
Current Wave Action: Current >1 kt	
Waterbody Opening: < 500 ft	
Resources	At Risk
ESI Code: 10A	Resources At Risk Comments:
ESI Description 10A: Salt- and brackish-water marshes	Sensitive Habitat
Contact Inf	ormation
Contact: N/A	Special Contact:
Site Stat	tistics
Submitted By DEQ-Shane Miller and Steve Lorio	State Submitter: DEQ-Shane Miller and Steve Lorio
Submit Date: 2013.04.16	State Comments: Sensitive Habitat

Site Information: A2	Location Information
Name: Mouth of Tigre Lagoon at Intracoastal Waterway	Parish: Iberia
	Quad Name: Tigre Lagoon
Priority: A	Quad Number: 2909109
Site Alias: N/A	Mile Marker: 146.1
Site Description: Sensitive Habitat	Managed (Y/N)?: N
	Latitude: 29° 50' 31.849" N
	Longitude: 91° 56' 17.218" W
Response Cor	nsiderations
Site Strategy: Deflection Booming	Site Strategy Comments:
Site Waterbody Type: Narrow Tidal Channel	
Current Wave Action: Current >1 kt	
Waterbody Opening: < 500 ft	
Resources	s At Risk
ESI Code: 10D	Resources At Risk Comments:
ESI Description 10D: Scrub-shrub wetlands	Sensitive Habitat
Contact Information	
Contact: N/A	Special Contact:
Site Statistics	
Submitted By DEQ-Shane Miller and Steve Lorio	State Submitter: DEQ-Shane Miller and Steve Lorio
Submit Date: 2013.04.16	State Comments: Sensitive Habitat

Site Information: A3	Location Information	
Name: Oaks Canal / Herbert Bayou	Parish: Vermilion	
	Quad Name: Tigre Lagoon	
Priority: A	Quad Number: 2909109	
Site Alias: N/A	Mile Marker:	
Site Description: Sensitive Habitat	Managed (Y/N)?: N	
	Latitude: 29° 49' 37.968" N	
	Longitude: 91° 58' 55.616" W	
Response Cor	nsiderations	
Site Strategy: Deflection Booming	Site Strategy Comments:	
Site Waterbody Type: Narrow Tidal Channel		
Current Wave Action: Current >1 kt		
Waterbody Opening: < 500 ft		
Resources	s At Risk	
ESI Code: 10A	Resources At Risk Comments:	
ESI Description 10A: Salt- and brackish-water marshes	Inlet To Marsh From Bay	
Contact Information		
Contact: N/A	Special Contact:	
Site Statistics		
Submitted By LDWF-DJ Garland and Cassidy Lejeune	State Submitter: LDWF/Lafourche Parish/LDEQ	
Submit Date: 2013.04.16	State Comments:	

Site Information: C1	Location Information	
Name: Entrance to Bayou Petite Anse	Parish: Iberia	
	Quad Name: Tigre Lagoon	
Priority: C	Quad Number: 2909109	
Site Alias: State Recreation Area (Submitted by State)	Mile Marker:	
Site Description: Marshland and fisheries	Managed (Y/N)?: N	
	Latitude: 29° 50' 46.937" N	
	Longitude: 91° 55' 56.180" W	
Response Cor	nsiderations	
Site Strategy: Deflection Booming	Site Strategy Comments:	
Site Waterbody Type: Narrow Tidal Channel		
Current Wave Action: Current >1 kt		
Waterbody Opening: 500-1000 ft		
Resources	At Risk	
ESI Code: 10A	Resources At Risk Comments:	
ESI Description 10A: Salt- and brackish-water marshes	Marshland and fisheries	
Contact Information		
Contact: N/A	Special Contact:	
Site Stat	tistics	
Submitted By Prescott Marshall	State Submitter: DEQ/St. Mary Parish/DNR/CPRA	
Submit Date: 2012.09.12	State Comments: Point is in question by State	

Site Information: C2	Location Information	
Name: Intersection of Avery Canal and Intracoastal Waterway	Parish: Iberia	
Walerway	Quad Name: Tigre Lagoon	
Priority: C	Quad Number: 2909109	
Site Alias: None	Mile Marker:	
Site Description: Marshland and fisheries	Managed (Y/N)?: N	
	Latitude: 29° 50' 33.490" N	
	Longitude: 91° 55' 52.217" W	
Response Cor	nsiderations	
Site Strategy: Deflection Booming	Site Strategy Comments:	
Site Waterbody Type: Narrow Tidal Channel		
Current Wave Action: Current >1 kt		
Waterbody Opening: < 500 ft		
Resources At Risk		
ESI Code: 10A	Resources At Risk Comments:	
ESI Description 10A: Salt- and brackish-water marshes	Marshland and fisheries	
Contact Information		
Contact: N/A	Special Contact:	
Site Statistics		
Submitted By Prescott Marshall	State Submitter: DEQ/Iberia Parish/LDWF/DNR/CPRA	
Submit Date: 2012.09.12	State Comments: Agencies concur with point	

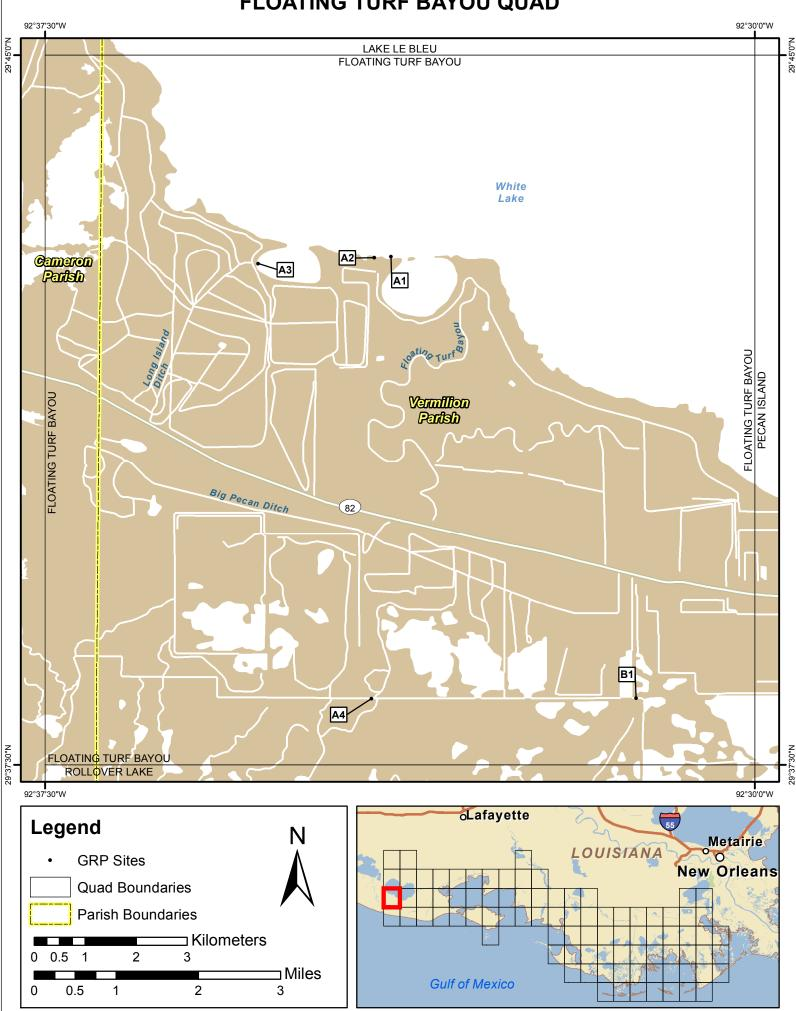
Site Information: C3	Location Information	
Name: Eastern Entrance/ Tigre Lagoon	Parish: Iberia	
	Quad Name: Tigre Lagoon	
Priority: C	Quad Number: 2909109	
Site Alias: None	Mile Marker:	
Site Description: Entrance from Vermilion bay	Managed (Y/N)?: N	
	Latitude: 29° 50' 06.045" N	
	Longitude: 91° 58' 01.697" W	
Response Cor	nsiderations	
Site Strategy: Deflection Booming	Site Strategy Comments:	
Site Waterbody Type: Narrow Tidal Channel		
Current Wave Action: Current >1 kt		
Waterbody Opening: < 500 ft		
Resources	s At Risk	
ESI Code: 10A	Resources At Risk Comments:	
ESI Description 10A: Salt- and brackish-water marshes	Marshland and fisheries	
Contact Information		
Contact: N/A	Special Contact:	
Site Statistics		
Submitted By Prescott Marshall	State Submitter: DEQ/Iberia Parish/LDWF/DNR/CPRA	
Submit Date: 2012.09.12	State Comments: Agencies concur with point	

Site Information: C4	Location Information
Name: Western Entrance/Tigre Lagoon	Parish: Iberia
	Quad Name: Tigre Lagoon
Priority: C	Quad Number: 2909109
Site Alias: None	Mile Marker:
Site Description: Entrance from Vermilion bay	Managed (Y/N)?: N
	Latitude: 29° 49' 50.619" N
	Longitude: 91° 54' 25.385" W
Response Cor	nsiderations
Site Strategy: Diversion Booming to Collection Point	Site Strategy Comments:
Site Waterbody Type: Narrow Tidal Channel	
Current Wave Action: Current >1 kt	
Waterbody Opening: < 500 ft	
Resources	s At Risk
ESI Code: 10A	Resources At Risk Comments:
ESI Description 10A: Salt- and brackish-water marshes	Marshland and fisheries
Contact Information	
Contact: N/A	Special Contact:
Site Statistics	
Submitted By Prescott Marshall	State Submitter: DEQ/Iberia Parish/LDWF/DNR/CPRA
Submit Date: 2012.09.12	State Comments: Agencies concur with point

Site Information: C5	Location Information		
Name: Southwestern Entrance/Tigre Lagoon	Parish: Iberia		
	Quad Name: Tigre Lagoon		
Priority: C	Quad Number: 2909109		
Site Alias: None	Mile Marker:		
Site Description: Entrance from Vermilion bay	Managed (Y/N)?: N		
	Latitude: 29° 49' 20.133" N		
	Longitude: 91° 55' 35.672" W		
Response Cor	nsiderations		
Site Strategy: Exclusion Booming	Site Strategy Comments:		
Site Waterbody Type: Narrow Tidal Channel			
Current Wave Action: Currents <1 kt			
Waterbody Opening: < 500 ft			
Resources	Resources At Risk		
ESI Code: 10A	Resources At Risk Comments:		
ESI Description 10A: Salt- and brackish-water marshes	Marshland and fisheries		
Contact Information			
Contact: N/A	Special Contact:		
Site Statistics			
Submitted By Prescott Marshall	State Submitter: DEQ/Iberia Parish/LDWF/DNR/CPRA		
Submit Date: 2012.09.12	State Comments: Agencies concur with point		

Site Information: C6	Location Information	
Name: Southeastern Entrance/Tigre Lagoon	Parish: Iberia	
	Quad Name: Tigre Lagoon	
Priority: C	Quad Number: 2909109	
Site Alias: None	Mile Marker:	
Site Description: Entrance from Vermilion bay	Managed (Y/N)?: N	
	Latitude: 29° 49' 14.331" N	
	Longitude: 91° 55' 56.997" W	
Response Cor	nsiderations	
Site Strategy: Deflection Booming	Site Strategy Comments:	
Site Waterbody Type: Narrow Tidal Channel		
Current Wave Action: Current >1 kt		
Waterbody Opening: < 500 ft		
Resources	s At Risk	
ESI Code: 10A	Resources At Risk Comments:	
ESI Description 10A: Salt- and brackish-water marshes	Marshland and fisheries	
Contact Information		
Contact: N/A	Special Contact:	
Site Statistics		
Submitted By Prescott Marshall	State Submitter: DEQ/Iberia Parish/LDWF/DNR/CPRA	
Submit Date: 2012.09.12	State Comments: Agencies concur with point	





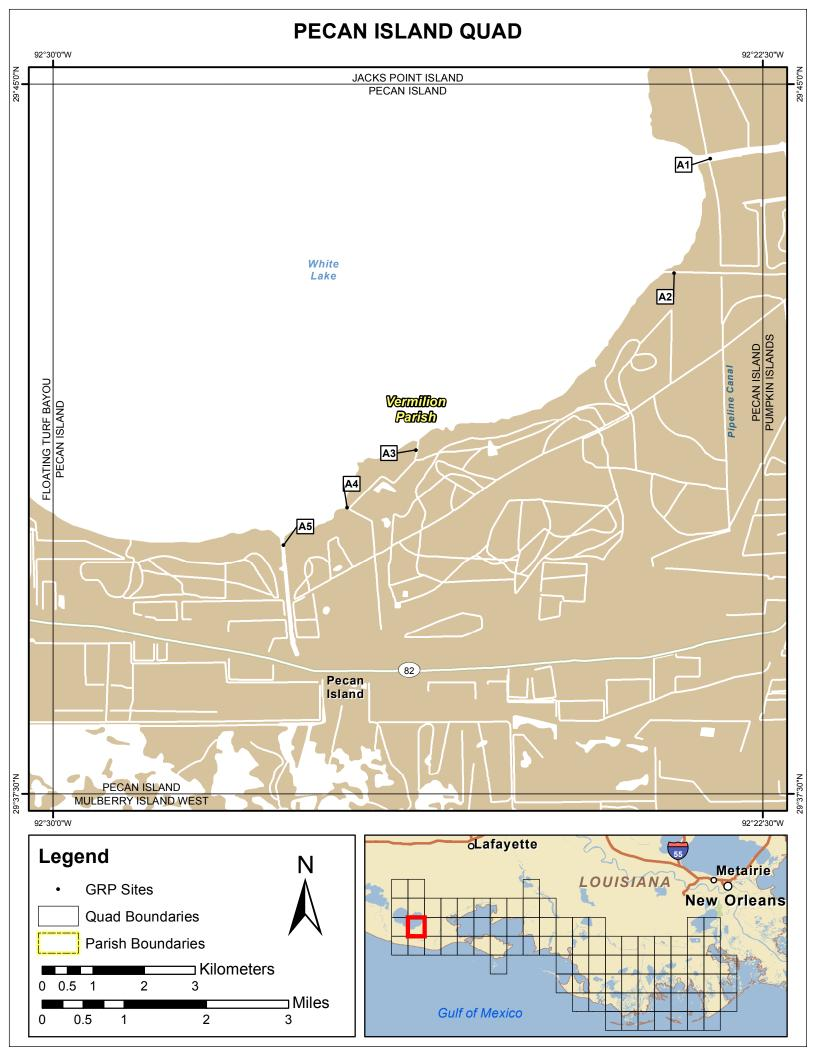
Site Information: A1	Location Information
Name: Pond (north)	Parish: Vermilion
	Quad Name: Floating Turf Bayou
Priority: A	Quad Number: 2909220
Site Alias: N/A	Mile Marker:
Site Description: Sensitive Habitat	Managed (Y/N)?: N
	Latitude: 29° 42' 52.374" N
	Longitude: 92° 33' 50.697" W
Response Cor	nsiderations
Site Strategy: Deferred Action	Site Strategy Comments:
Site Waterbody Type: Entrance to Bays, etc	
Current Wave Action: Breaking Waves >1.5 ft	
Waterbody Opening: < 500 ft	
Resources	s At Risk
ESI Code: 10B	Resources At Risk Comments:
ESI Description 10B: Freshwater marshes	Sensitive Habitat
Contact Information	
Contact: N/A	Special Contact:
Site Statistics	
Submitted By DEQ-Shane Miller and Steve Lorio	State Submitter: DEQ-Shane Miller and Steve Lorio
Submit Date: 2013.04.16	State Comments: Sensitive Habitat

Site Information: A2	Location Information
Name: Pond (south)	Parish: Vermilion
	Quad Name: Floating Turf Bayou
Priority: A	Quad Number: 2909220
Site Alias: N/A	Mile Marker:
Site Description: Sensitive Habitat	Managed (Y/N)?: N
	Latitude: 29° 42' 51.568" N
	Longitude: 92° 34' 01.280" W
Response Cor	nsiderations
Site Strategy: Deferred Action	Site Strategy Comments:
Site Waterbody Type: Entrance to Bays, etc	
Current Wave Action: Breaking Waves >1.5 ft	
Waterbody Opening: < 500 ft	
Resources	At Risk
ESI Code: 10B	Resources At Risk Comments:
ESI Description 10B: Freshwater marshes	Sensitive Habitat
Contact Inf	ormation
Contact: N/A	Special Contact:
Site Statistics	
Submitted By DEQ-Shane Miller and Steve Lorio	State Submitter: DEQ-Shane Miller and Steve Lorio
Submit Date: 2013.04.16	State Comments: Sensitive Habitat

Site Information: A3	Location Information
Name: Bayou	Parish: Vermilion
	Quad Name: Floating Turf Bayou
Priority: A	Quad Number: 2909220
Site Alias: N/A	Mile Marker:
Site Description: Sensitive Habitat	Managed (Y/N)?: N
	Latitude: 29° 42' 47.859" N
	Longitude: 92° 35' 14.892" W
Response Cor	nsiderations
Site Strategy: Exclusion Booming	Site Strategy Comments:
Site Waterbody Type: Narrow Tidal Channel	
Current Wave Action: Currents <1 kt	
Waterbody Opening: < 500 ft	
Resources	s At Risk
ESI Code: 10B	Resources At Risk Comments:
ESI Description 10B: Freshwater marshes	Sensitive Habitat
Contact Inf	ormation
Contact: N/A	Special Contact:
Site Stat	tistics
Submitted By DEQ-Shane Miller and Steve Lorio	State Submitter: DEQ-Shane Miller and Steve Lorio
Submit Date: 2013.04.16	State Comments: Sensitive Habitat

Site Information: A4	Location Information
Name: Rockefeller Refuge (west)	Parish: Vermilion
	Quad Name: Floating Turf Bayou
Priority: A	Quad Number: 2909220
Site Alias: None	Mile Marker:
Site Description: Wildlife Preserve	Managed (Y/N)?: Y - Wildlife Area
	Latitude: 29° 38' 11.938" N
	Longitude: 92° 34' 03.075" W
Response Cor	nsiderations
Site Strategy: Exclusion Booming	Site Strategy Comments:
	Notify LDWF site manager.
Site Waterbody Type: Entrance to Bays, etc	
Current Wave Action: Breaking Waves <1.5 ft and Currents <1 kt	
Waterbody Opening: < 500 ft	
Resources	s At Risk
ESI Code: 10A	Resources At Risk Comments:
ESI Description 10A: Salt- and brackish-water marshes	Wildlife Preserve
Contact Information	
Contact: N/A	Special Contact: Notify LDWF site manager.
Site Statistics	
Submitted By LDWF-DJ Garland and Cassidy Lejeune	State Submitter: LDWF/Lafourche Parish
Submit Date: 2013.04.16	State Comments:

Site Information: B1	Location Information
Name: Rockefeller Refuge (east)	Parish: Vermilion
	Quad Name: Floating Turf Bayou
Priority: B	Quad Number: 2909220
Site Alias: None	Mile Marker:
Site Description: Wildlife Preserve	Managed (Y/N)?: Y - Wildlife Area
	Latitude: 29° 38' 12.236" N
	Longitude: 92° 31' 15.266" W
Response Cor	nsiderations
Site Strategy: Exclusion Booming	Site Strategy Comments:
Site Waterbody Type: Narrow Channel	
Current Wave Action: Currents <1 kt	
Waterbody Opening: < 500 ft	
Resources	s At Risk
ESI Code: 10A	Resources At Risk Comments:
ESI Description 10A: Salt- and brackish-water marshes	Wildlife Preserve
Contact Information	
Contact: N/A	Special Contact:
Site Statistics	
Submitted By LDWF-DJ Garland and Cassidy Lejeune	State Submitter: LDWF/Lafourche Parish
Submit Date: 2013.04.16	State Comments:



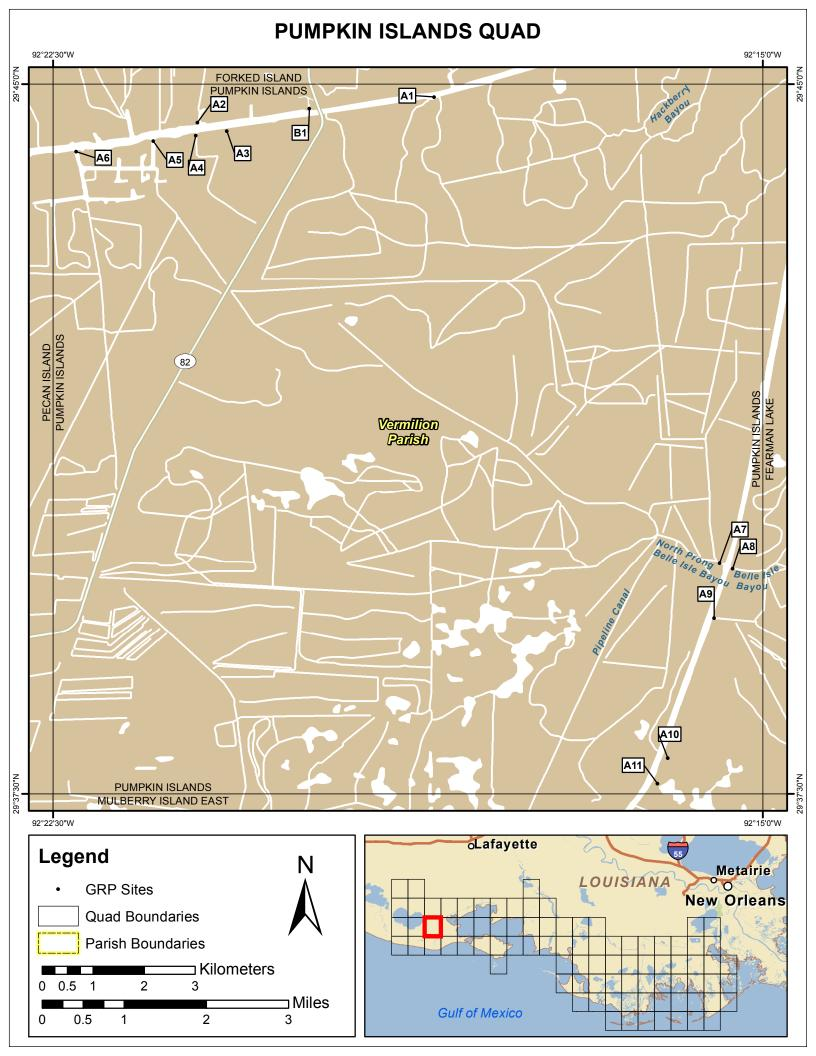
Site Information: A1	Location Information	
Name: White Lake	Parish: Vermilion	
	Quad Name: Pecan Island	
Priority: A	Quad Number: 2909221	
Site Alias: None	Mile Marker:	
Site Description: Primary Inlet south of LDWF's White Lake	Managed (Y/N)?: Y - Wildlife Area	
Wetland Conservation Area	Latitude: 29° 44' 12.818" N	
	Longitude: 92° 23' 03.205" W	
Response Cor	nsiderations	
Site Strategy: Deflection Booming	Site Strategy Comments:	
Site Waterbody Type: Narrow Tidal Channel		
Current Wave Action: Current >1 kt		
Waterbody Opening: 500-1000 ft		
Resources	s At Risk	
ESI Code: 10B	Resources At Risk Comments:	
ESI Description 10B: Freshwater marshes	Whooping Crain Sanctuary	
Contact Information		
Contact: N/A	Special Contact:	
Site Stat	Site Statistics	
Submitted By Rebecca Broussard	State Submitter: DEQ/Vermilion Parish/LDWF/DNR/CPRA	
Submit Date: 2012.09.12	State Comments: Agencies Concur with point	

Site Information: A2	Location Information
Name: Canal at White Lake	Parish: Vermilion
	Quad Name: Pecan Island
Priority: A	Quad Number: 2909221
Site Alias: N/A	Mile Marker:
Site Description: Sensitive Habitat	Managed (Y/N)?: N
	Latitude: 29° 43' 00.422" N
	Longitude: 92° 23' 26.143" W
Response Cor	siderations
Site Strategy: Exclusion Booming	Site Strategy Comments:
Site Waterbody Type: Narrow Tidal Channel	
Current Wave Action: Currents <1 kt	
Waterbody Opening: < 500 ft	
Resources	At Risk
ESI Code: 10D	Resources At Risk Comments:
ESI Description 10D: Scrub-shrub wetlands	Sensitive Habitat
Contact Inf	ormation
Contact: N/A	Special Contact:
Site Stat	istics
Submitted By DEQ-Shane Miller and Steve Lorio	State Submitter: DEQ-Shane Miller and Steve Lorio
Submit Date: 2013.04.16	State Comments: Sensitive Habitat

Site Information: A3	Location Information
Name: Canals at White Lake (north)	Parish: Vermilion
	Quad Name: Pecan Island
Priority: A	Quad Number: 2909221
Site Alias: N/A	Mile Marker:
Site Description: Sensitive Habitat	Managed (Y/N)?: N
	Latitude: 29° 41' 08.028" N
	Longitude: 92° 26' 09.933" W
Response Cor	nsiderations
Site Strategy: Exclusion Booming	Site Strategy Comments:
Site Waterbody Type: Narrow Tidal Channel	
Current Wave Action: Currents <1 kt	
Waterbody Opening: < 500 ft	
Resources	a At Risk
ESI Code: 10B	Resources At Risk Comments:
ESI Description 10B: Freshwater marshes	Sensitive Habitat
Contact Information	
Contact: N/A	Special Contact:
Site Statistics	
Submitted By DEQ-Shane Miller and Steve Lorio	State Submitter: DEQ-Shane Miller and Steve Lorio
Submit Date: 2013.04.16	State Comments: Sensitive Habitat

Site Information: A4	Location Information
Name: Canals at White Lake (central)	Parish: Vermilion
	Quad Name: Pecan Island
Priority: A	Quad Number: 2909221
Site Alias: N/A	Mile Marker:
Site Description: Sensitive Habitat	Managed (Y/N)?: N
	Latitude: 29° 40' 31.476" N
	Longitude: 92° 26' 53.564" W
Response Cor	nsiderations
Site Strategy: Exclusion Booming	Site Strategy Comments:
Site Waterbody Type: Narrow Tidal Channel	
Current Wave Action: Currents <1 kt	
Waterbody Opening: < 500 ft	
Resources	At Risk
ESI Code: 10B	Resources At Risk Comments:
ESI Description 10B: Freshwater marshes	Sensitive Habitat
Contact Information	
Contact: N/A	Special Contact:
Site Statistics	
Submitted By DEQ-Shane Miller and Steve Lorio	State Submitter: DEQ-Shane Miller and Steve Lorio
Submit Date: 2013.04.16	State Comments: Sensitive Habitat

Site Information: A5	Location Information
Name: Canals at White Lake (south)	Parish: Vermilion
	Quad Name: Pecan Island
Priority: A	Quad Number: 2909221
Site Alias: N/A	Mile Marker:
Site Description: Sensitive Habitat	Managed (Y/N)?: N
	Latitude: 29° 40' 07.706" N
	Longitude: 92° 27' 33.867" W
Response Cor	nsiderations
Site Strategy: Exclusion Booming	Site Strategy Comments:
Site Waterbody Type: Narrow Tidal Channel	
Current Wave Action: Currents <1 kt	
Waterbody Opening: < 500 ft	
Resources	s At Risk
ESI Code: 10B	Resources At Risk Comments:
ESI Description 10B: Freshwater marshes	Sensitive Habitat
Contact Information	
Contact: N/A	Special Contact:
Site Statistics	
Submitted By DEQ-Shane Miller and Steve Lorio	State Submitter: DEQ-Shane Miller and Steve Lorio
Submit Date: 2013.04.16	State Comments: Sensitive Habitat



Site Information: A1	Location Information
Name: Bayous at Schooner Bayou	Parish: Vermilion
	Quad Name: Pumpkin Islands
Priority: A	Quad Number: 2909222
Site Alias: N/A	Mile Marker:
Site Description: Sensitive Habitat	Managed (Y/N)?: N
	Latitude: 29° 44' 51.867" N
	Longitude: 92° 18' 28.349" W
Response Cor	nsiderations
Site Strategy: Exclusion Booming	Site Strategy Comments:
Site Waterbody Type: Narrow Tidal Channel	
Current Wave Action: Currents <1 kt	
Waterbody Opening: < 500 ft	
Resources	s At Risk
ESI Code: 10B	Resources At Risk Comments:
ESI Description 10B: Freshwater marshes	Sensitive Habitat
Contact Information	
Contact: N/A	Special Contact:
Site Statistics	
Submitted By DEQ-Shane Miller and Steve Lorio	State Submitter: DEQ-Shane Miller and Steve Lorio
Submit Date: 2013.04.16	State Comments: Sensitive Habitat

Site Information: A2	Location Information
Name: Canal at Schooner Bayou (north)	Parish: Vermilion
	Quad Name: Pumpkin Islands
Priority: A	Quad Number: 2909222
Site Alias: N/A	Mile Marker:
Site Description: Sensitive Habitat	Managed (Y/N)?: N
	Latitude: 29° 44' 35.734" N
	Longitude: 92° 20' 58.462" W
Response Cor	nsiderations
Site Strategy: Exclusion Booming	Site Strategy Comments:
Site Waterbody Type: Narrow Tidal Channel	
Current Wave Action: Currents <1 kt	
Waterbody Opening: < 500 ft	
Resources	s At Risk
ESI Code: 10C	Resources At Risk Comments:
ESI Description 10C: Freshwater swamps	Sensitive Habitat
Contact Information	
Contact: N/A	Special Contact:
Site Statistics	
Submitted By DEQ-Shane Miller and Steve Lorio	State Submitter: DEQ-Shane Miller and Steve Lorio
Submit Date: 2013.04.16	State Comments: Sensitive Habitat

Site Information: A3	Location Information
Name: Mouth of Little Bear Lake	Parish: Vermilion
	Quad Name: Pumpkin Islands
Priority: A	Quad Number: 2909222
Site Alias: N/A	Mile Marker:
Site Description: Sensitive Habitat	Managed (Y/N)?: N
	Latitude: 29° 44' 30.492" N
	Longitude: 92° 20' 39.796" W
Response Cor	nsiderations
Site Strategy: Exclusion Booming	Site Strategy Comments:
Site Waterbody Type: Narrow Tidal Channel	
Current Wave Action: Currents <1 kt	
Waterbody Opening: < 500 ft	
Resources	At Risk
ESI Code: 10B	Resources At Risk Comments:
ESI Description 10B: Freshwater marshes	Sensitive Habitat
Contact Information	
Contact: N/A	Special Contact:
Site Statistics	
Submitted By DEQ-Shane Miller and Steve Lorio	State Submitter: DEQ-Shane Miller and Steve Lorio
Submit Date: 2013.04.16	State Comments: Sensitive Habitat

Site Information: A4	Location Information
Name: Canal at Schooner Bayou (central north)	Parish: Vermilion
	Quad Name: Pumpkin Islands
Priority: A	Quad Number: 2909222
Site Alias: N/A	Mile Marker:
Site Description: Sensitive Habitat	Managed (Y/N)?: N
	Latitude: 29° 44' 27.399" N
	Longitude: 92° 20' 59.480" W
Response Cor	nsiderations
Site Strategy: Exclusion Booming	Site Strategy Comments:
Site Waterbody Type: Narrow Tidal Channel	
Current Wave Action: Negligable	
Waterbody Opening: < 500 ft	
Resources	At Risk
ESI Code: 10B	Resources At Risk Comments:
ESI Description 10B: Freshwater marshes	Sensitive Habitat
Contact Information	
Contact: N/A	Special Contact:
Site Statistics	
Submitted By DEQ-Shane Miller and Steve Lorio	State Submitter: DEQ-Shane Miller and Steve Lorio
Submit Date: 2013.04.16	State Comments: Sensitive Habitat

Site Information: A5	Location Information
Name: Canal at Schooner Bayou (central south)	Parish: Vermilion
	Quad Name: Pumpkin Islands
Priority: A	Quad Number: 2909222
Site Alias: N/A	Mile Marker:
Site Description: Sensitive Habitat	Managed (Y/N)?: N
	Latitude: 29° 44' 23.897" N
	Longitude: 92° 21' 26.516" W
Response Cor	nsiderations
Site Strategy: Deflection Booming	Site Strategy Comments:
Site Waterbody Type: Narrow Tidal Channel	
Current Wave Action: Current >1 kt	
Waterbody Opening: < 500 ft	
Resources	s At Risk
ESI Code: 10B	Resources At Risk Comments:
ESI Description 10B: Freshwater marshes	Sensitive Habitat
Contact Information	
Contact: N/A	Special Contact:
Site Statistics	
Submitted By DEQ-Shane Miller and Steve Lorio	State Submitter: DEQ-Shane Miller and Steve Lorio
Submit Date: 2013.04.16	State Comments: Sensitive Habitat

Site Information: A6	Location Information
Name: Canal at Schooner Bayou (south)	Parish: Vermilion
	Quad Name: Pumpkin Islands
Priority: A	Quad Number: 2909222
Site Alias: N/A	Mile Marker:
Site Description: Sensitive Habitat	Managed (Y/N)?: N
	Latitude: 29° 44' 17.243" N
	Longitude: 92° 22' 15.452" W
Response Cor	nsiderations
Site Strategy: Deflection Booming	Site Strategy Comments:
Site Waterbody Type: Narrow Tidal Channel	
Current Wave Action: Current >1 kt	
Waterbody Opening: < 500 ft	
Resources	At Risk
ESI Code: 10D	Resources At Risk Comments:
ESI Description 10D: Scrub-shrub wetlands	Sensitive Habitat
Contact Inf	ormation
Contact: N/A	Special Contact:
Site Stat	tistics
Submitted By DEQ-Shane Miller and Steve Lorio	State Submitter: DEQ-Shane Miller and Steve Lorio
Submit Date: 2013.04.16	State Comments: Sensitive Habitat

Site Information: A7	Location Information
Name: East and West Bayous (north)	Parish: Vermilion
	Quad Name: Pumpkin Islands
Priority: A	Quad Number: 2909222
Site Alias: N/A	Mile Marker:
Site Description: Sensitive Habitat	Managed (Y/N)?: N
	Latitude: 29° 39' 56.359" N
	Longitude: 92° 15' 27.377" W
Response Cor	nsiderations
Site Strategy: Deflection Booming	Site Strategy Comments:
Site Waterbody Type: Narrow Tidal Channel	
Current Wave Action: Current >1 kt	
Waterbody Opening: < 500 ft	
Resources	At Risk
ESI Code: 10A	Resources At Risk Comments:
ESI Description 10A: Salt- and brackish-water marshes	Sensitive Habitat
Contact Inf	ormation
Contact: N/A	Special Contact:
Site Stat	tistics
Submitted By DEQ-Shane Miller and Steve Lorio	State Submitter: DEQ-Shane Miller and Steve Lorio
Submit Date: 2013.04.16	State Comments: Sensitive Habitat

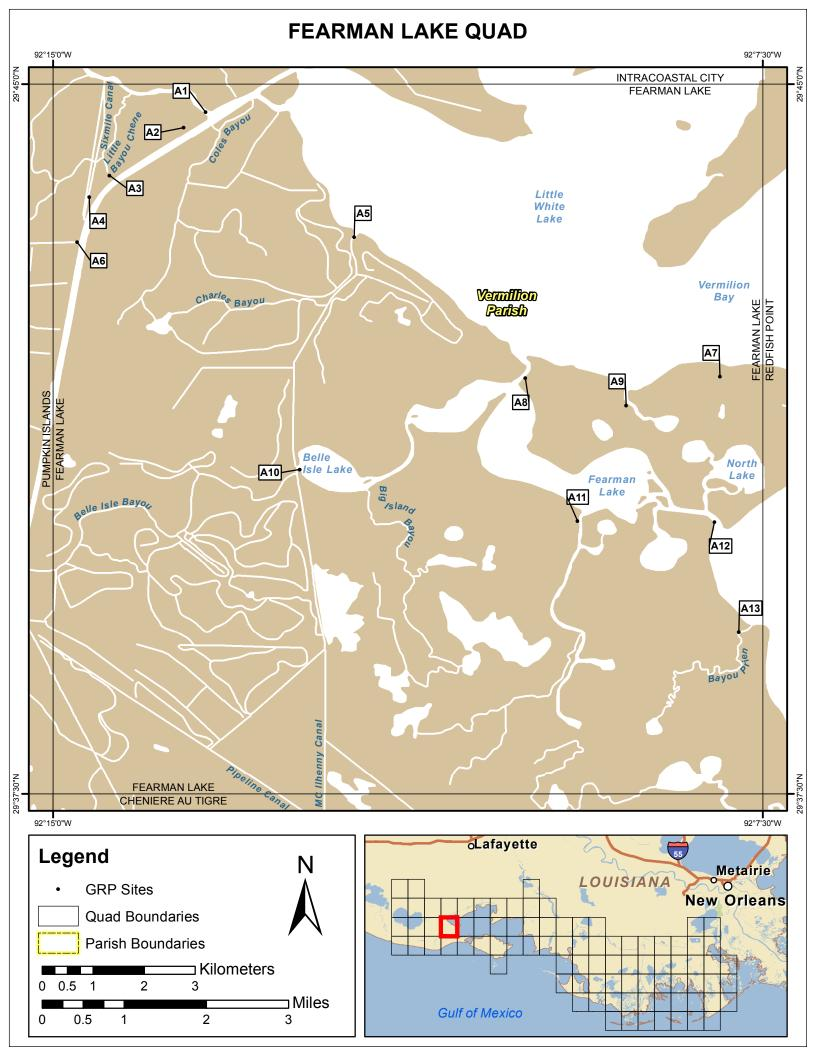
Site Information: A8	Location Information	
Name: East and West Bayous (south)	Parish: Vermilion	
	Quad Name: Pumpkin Islands	
Priority: A	Quad Number: 2909222	
Site Alias: N/A	Mile Marker:	
Site Description: Sensitive Habitat	Managed (Y/N)?: N	
	Latitude: 29° 39' 52.725" N	
	Longitude: 92° 15' 19.117" W	
Response Considerations		
Site Strategy: Deflection Booming	Site Strategy Comments:	
Site Waterbody Type: Narrow Tidal Channel		
Current Wave Action: Current >1 kt		
Waterbody Opening: < 500 ft		
Resources	s At Risk	
ESI Code: 10A	Resources At Risk Comments:	
ESI Description 10A: Salt- and brackish-water marshes	Sensitive Habitat	
Contact Information		
Contact: N/A	Special Contact:	
Site Stat	tistics	
Submitted By DEQ-Shane Miller and Steve Lorio	State Submitter: DEQ-Shane Miller and Steve Lorio	
Submit Date: 2013.04.16	State Comments: Sensitive Habitat	

Site Information: A9	Location Information
Name: Canal at Freshwater Bayou	Parish: Vermilion
	Quad Name: Pumpkin Islands
Priority: A	Quad Number: 2909222
Site Alias: N/A	Mile Marker:
Site Description: Sensitive Habitat	Managed (Y/N)?: N
	Latitude: 29° 39' 21.589" N
	Longitude: 92° 15' 30.815" W
Response Cor	nsiderations
Site Strategy: Deflection Booming	Site Strategy Comments:
Site Waterbody Type: Narrow Tidal Channel	
Current Wave Action: Current >1 kt	
Waterbody Opening: < 500 ft	
Resources	At Risk
ESI Code: 10A	Resources At Risk Comments:
ESI Description 10A: Salt- and brackish-water marshes	Sensitive Habitat
Contact Inf	ormation
Contact: N/A	Special Contact:
Site Stat	istics
Submitted By DEQ-Shane Miller and Steve Lorio	State Submitter: DEQ-Shane Miller and Steve Lorio
Submit Date: 2013.04.16	State Comments: Sensitive Habitat

Site Information: A10	Location Information	
Name: Bayou at Freshwater Bayou (north)	Parish: Vermilion	
	Quad Name: Pumpkin Islands	
Priority: A	Quad Number: 2909222	
Site Alias: N/A	Mile Marker:	
Site Description: Sensitive Habitat	Managed (Y/N)?: N	
	Latitude: 29° 37' 52.754" N	
	Longitude: 92° 16' 00.304" W	
Response Cor	nsiderations	
Site Strategy: Exclusion Booming	Site Strategy Comments:	
Site Waterbody Type: Narrow Tidal Channel		
Current Wave Action: Currents <1 kt		
Waterbody Opening: < 500 ft		
Resources At Risk		
ESI Code: 10A	Resources At Risk Comments:	
ESI Description 10A: Salt- and brackish-water marshes	Sensitive Habitat	
Contact Information		
Contact: N/A	Special Contact:	
Site Stat	tistics	
Submitted By DEQ-Shane Miller and Steve Lorio	State Submitter: DEQ-Shane Miller and Steve Lorio	
Submit Date: 2013.04.16	State Comments: Sensitive Habitat	

Site Information: A11	Location Information	
Name: Bayou at Freshwater Bayou (south)	Parish: Vermilion	
	Quad Name: Pumpkin Islands	
Priority: A	Quad Number: 2909222	
Site Alias: N/A	Mile Marker:	
Site Description: Sensitive Habitat	Managed (Y/N)?: N	
	Latitude: 29° 37' 36.336" N	
	Longitude: 92° 16' 06.656" W	
Response Considerations		
Site Strategy: Exclusion Booming	Site Strategy Comments:	
Site Waterbody Type: Narrow Tidal Channel		
Current Wave Action: Currents <1 kt		
Waterbody Opening: < 500 ft		
Resources	At Risk	
ESI Code: 10A	Resources At Risk Comments:	
ESI Description 10A: Salt- and brackish-water marshes	Sensitive Habitat	
Contact Information		
Contact: N/A	Special Contact:	
Site Stat	tistics	
Submitted By DEQ-Shane Miller and Steve Lorio	State Submitter: DEQ-Shane Miller and Steve Lorio	
Submit Date: 2013.04.16	State Comments: Sensitive Habitat	

Site Information: B1	Location Information
Name: Industrial Area	Parish: Vermilion
	Quad Name: Pumpkin Islands
Priority: B	Quad Number: 2909222
Site Alias: N/A	Mile Marker:
Site Description: Industrial Area	Managed (Y/N)?: N
	Latitude: 29° 44' 44.480" N
	Longitude: 92° 19' 47.584" W
Response Cor	nsiderations
Site Strategy: Exclusion Booming	Site Strategy Comments:
Site Waterbody Type: Narrow Tidal Channel	
Current Wave Action: Currents <1 kt	
Waterbody Opening: < 500 ft	
Resources	At Risk
ESI Code: 10B	Resources At Risk Comments:
ESI Description 10B: Freshwater marshes	Industrial Area
Contact Inf	ormation
Contact: N/A	Special Contact:
Site Stat	tistics
Submitted By DEQ-Shane Miller and Steve Lorio	State Submitter: DEQ-Shane Miller and Steve Lorio
Submit Date: 2013.04.16	State Comments: Industrial Area



Site Information: A1	Location Information	
Name: Bayou off Schooner Bayou	Parish: Vermilion	
	Quad Name: Fearman Lake	
Priority: A	Quad Number: 2909223	
Site Alias: N/A	Mile Marker:	
Site Description: Sensitive Habitat	Managed (Y/N)?: N	
	Latitude: 29° 44' 42.293" N	
	Longitude: 92° 13' 23.314" W	
Response Cor	siderations	
Site Strategy: Deflection Booming	Site Strategy Comments:	
Site Waterbody Type: Narrow Tidal Channel		
Current Wave Action: Current >1 kt		
Waterbody Opening: 500-1000 ft		
Resources	At Risk	
ESI Code: 10C	Resources At Risk Comments:	
ESI Description 10C: Freshwater swamps	Sensitive Habitat	
Contact Information		
Contact: N/A	Special Contact:	
Site Stat	istics	
Submitted By DEQ-Shane Miller and Steve Lorio	State Submitter: DEQ-Shane Miller and Steve Lorio	
Submit Date: 2013.04.16	State Comments: Sensitive Habitat	

Site Information: A2	Location Information		
Name: Canal off Schooner Bayou (north)	Parish: Vermilion		
	Quad Name: Fearman Lake		
Priority: A	Quad Number: 2909223		
Site Alias: N/A	Mile Marker:		
Site Description: Sensitive Habitat	Managed (Y/N)?: N		
	Latitude: 29° 44' 32.487" N		
	Longitude: 92° 13' 37.321" W		
Response Cor	nsiderations		
Site Strategy: Deflection Booming	Site Strategy Comments:		
Site Waterbody Type: Narrow Tidal Channel			
Current Wave Action: Current >1 kt			
Waterbody Opening: < 500 ft			
Resources	a At Risk		
ESI Code: 10A	Resources At Risk Comments:		
ESI Description 10A: Salt- and brackish-water marshes	Sensitive Habitat		
Contact Inf	Contact Information		
Contact: N/A	Special Contact:		
Site Stat	istics		
Submitted By DEQ-Shane Miller and Steve Lorio	State Submitter: DEQ-Shane Miller and Steve Lorio		
Submit Date: 2013.04.16	State Comments: Sensitive Habitat		

Site Information: A3	Location Information	
Name: Canal off Schooner Bayou (central north)	Parish: Vermilion	
	Quad Name: Fearman Lake	
Priority: A	Quad Number: 2909223	
Site Alias: N/A	Mile Marker:	
Site Description: Sensitive Habitat	Managed (Y/N)?: N	
	Latitude: 29° 44' 02.229" N	
	Longitude: 92° 14' 24.338" W	
Response Cor	nsiderations	
Site Strategy: Deflection Booming	Site Strategy Comments:	
Site Waterbody Type: Narrow Tidal Channel		
Current Wave Action: Current >1 kt		
Waterbody Opening: < 500 ft		
Resources	At Risk	
ESI Code: 10A	Resources At Risk Comments:	
ESI Description 10A: Salt- and brackish-water marshes	Sensitive Habitat	
Contact Information		
Contact: N/A	Special Contact:	
Site Statistics		
Submitted By DEQ-Shane Miller and Steve Lorio	State Submitter: DEQ-Shane Miller and Steve Lorio	
Submit Date: 2013.04.16	State Comments: Sensitive Habitat	

Site Information: A4	Location Information	
Name: Canal off Schooner Bayou (central south)	Parish: Vermilion	
	Quad Name: Fearman Lake	
Priority: A	Quad Number: 2909223	
Site Alias: N/A	Mile Marker:	
Site Description: Sensitive Habitat	Managed (Y/N)?: N	
	Latitude: 29° 43' 48.454" N	
	Longitude: 92° 14' 37.221" W	
Response Considerations		
Site Strategy: Deflection Booming	Site Strategy Comments:	
Site Waterbody Type: Narrow Tidal Channel		
Current Wave Action: Current >1 kt		
Waterbody Opening: < 500 ft		
Resources	At Risk	
ESI Code: 10A	Resources At Risk Comments:	
ESI Description 10A: Salt- and brackish-water marshes	Sensitive Habitat	
Contact Information		
Contact: N/A	Special Contact:	
Site Statistics		
Submitted By DEQ-Shane Miller and Steve Lorio	State Submitter: DEQ-Shane Miller and Steve Lorio	
Submit Date: 2013.04.16	State Comments: Sensitive Habitat	

Site Information: A5	Location Information
Name: Belle Canal at Vermilion Bay	Parish: Vermilion
	Quad Name: Fearman Lake
Priority: A	Quad Number: 2909223
Site Alias: N/A	Mile Marker:
Site Description: Sensitive Habitat	Managed (Y/N)?: N
	Latitude: 29° 43' 23.139" N
	Longitude: 92° 11' 49.129" W
Response Cor	nsiderations
Site Strategy: Deflection Booming	Site Strategy Comments:
Site Waterbody Type: Narrow Tidal Channel	
Current Wave Action: Current >1 kt	
Waterbody Opening: < 500 ft	
Resources	a At Risk
ESI Code: 10A	Resources At Risk Comments:
ESI Description 10A: Salt- and brackish-water marshes	Wildlife Preserve
Contact Inf	ormation
Contact: N/A	Special Contact:
Site Stat	tistics
Submitted By LDWF-DJ Garland and Cassidy Lejeune	State Submitter: LDWF/Lafourche Parish/LDEQ
Submit Date: 2013.04.16	State Comments:

Site Information: A6	Location Information	
Name: Canal off Schooner Bayou (south)	Parish: Vermilion	
	Quad Name: Fearman Lake	
Priority: A	Quad Number: 2909223	
Site Alias: N/A	Mile Marker:	
Site Description: Sensitive Habitat	Managed (Y/N)?: N	
	Latitude: 29° 43' 20.035" N	
	Longitude: 92° 14' 44.939" W	
Response Cor	nsiderations	
Site Strategy: Exclusion Booming	Site Strategy Comments:	
Site Waterbody Type: Narrow Tidal Channel		
Current Wave Action: Currents <1 kt		
Waterbody Opening: < 500 ft		
Resources	At Risk	
ESI Code: 10A	Resources At Risk Comments:	
ESI Description 10A: Salt- and brackish-water marshes	Sensitive Habitat	
Contact Information		
Contact: N/A	Special Contact:	
Site Statistics		
Submitted By DEQ-Shane Miller and Steve Lorio	State Submitter: DEQ-Shane Miller and Steve Lorio	
Submit Date: 2013.04.16	State Comments: Sensitive Habitat	

Site Information: A7	Location Information		
Name: East Shallow Bayou at Vermilion Bay	Parish: Vermilion		
	Quad Name: Fearman Lake		
Priority: A	Quad Number: 2909223		
Site Alias: N/A	Mile Marker:		
Site Description: State Property part of State Wildlife	Managed (Y/N)?: Y - Wildlife Refuge		
Refuge	Latitude: 29° 41' 54.534" N		
	Longitude: 92° 07' 57.065" W		
Response Cor	nsiderations		
Site Strategy: Deflection Booming	Site Strategy Comments:		
Site Waterbody Type: Narrow Tidal Channel			
Current Wave Action: Current >1 kt			
Waterbody Opening: < 500 ft			
Resources	At Risk		
ESI Code: 10A	Resources At Risk Comments:		
ESI Description 10A: Salt- and brackish-water marshes	Sensitive Habitat		
Contact Information			
Contact: LDWF	Special Contact:		
Site Stat	Site Statistics		
Submitted By LDWF-DJ Garland and Cassidy Lejeune	State Submitter: LDWF/Lafourche Parish/LDEQ		
Submit Date: 2013.04.16	State Comments:		

Site Information: A8	Location Information	
Name: Fearman Lake / Primary Inlet	Parish: Vermilion	
	Quad Name: Fearman Lake	
Priority: A	Quad Number: 2909223	
Site Alias: None	Mile Marker:	
Site Description: State Property part of State Wildlife	Managed (Y/N)?: Y - Wildlife Refuge	
Refuge	Latitude: 29° 41' 53.499" N	
	Longitude: 92° 10' 00.560" W	
Response Cor	nsiderations	
Site Strategy: Deflection Booming	Site Strategy Comments:	
Site Waterbody Type: Narrow Tidal Channel		
Current Wave Action: Current >1 kt		
Waterbody Opening: < 500 ft		
Resources	s At Risk	
ESI Code: 10A	Resources At Risk Comments:	
ESI Description 10A: Salt- and brackish-water marshes	Sensitive Habitat / Paul Rainey Wildlife Sanctuary	
Contact Information		
Contact: LDWF	Special Contact:	
Site Statistics		
Submitted By Rebecca Broussard	State Submitter: DEQ/Vermilion Parish/LDWF/DNR/CPRA	
Submit Date: 2012.09.12	State Comments: Agencies Concur with point	

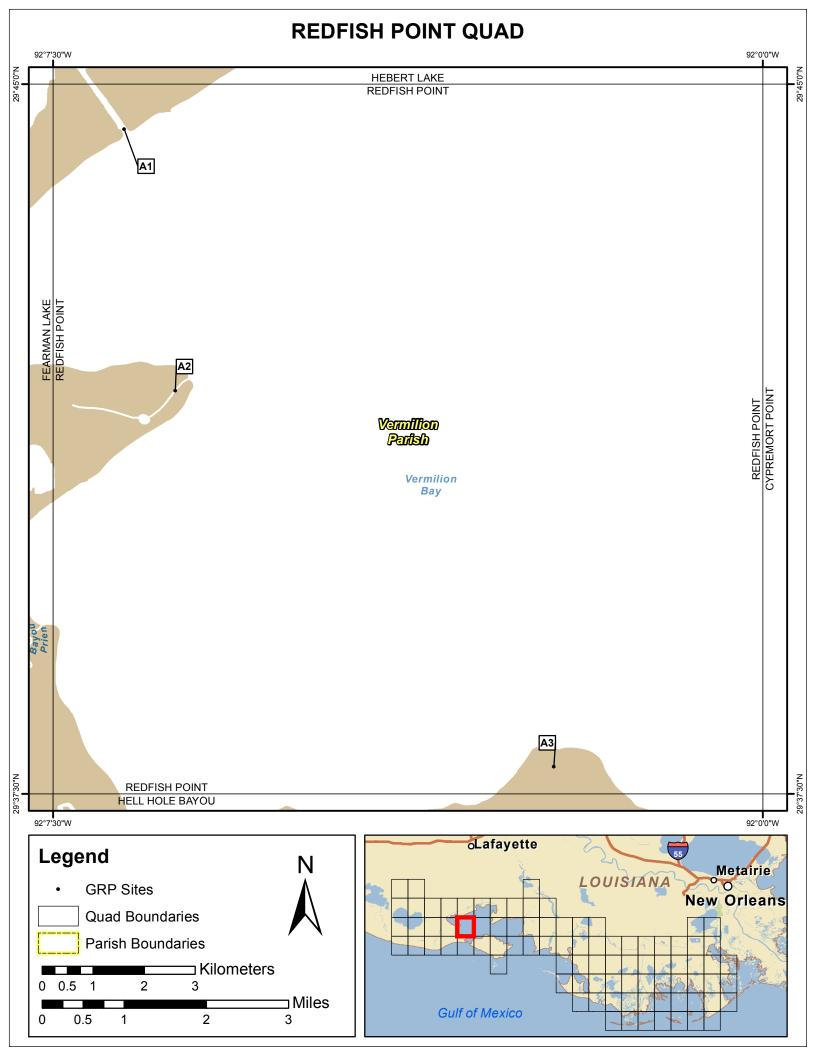
Site Information: A9	Location Information
Name: Shallow Bayou at Vermilion Bay	Parish: Vermilion
	Quad Name: Fearman Lake
Priority: A	Quad Number: 2909223
Site Alias: N/A	Mile Marker:
Site Description: State Property part of State Wildlife	Managed (Y/N)?: Y - Wildlife Refuge
Refuge	Latitude: 29° 41' 36.407" N
	Longitude: 92° 08' 56.637" W
Response Cor	nsiderations
Site Strategy: Deflection Booming	Site Strategy Comments:
Site Waterbody Type: Narrow Tidal Channel	
Current Wave Action: Current >1 kt	
Waterbody Opening: < 500 ft	
Resources	At Risk
ESI Code: 10A	Resources At Risk Comments:
ESI Description 10A: Salt- and brackish-water marshes	Sensitive Habitat
Contact Information	
Contact: LDWF	Special Contact:
Site Statistics	
Submitted By LDWF-DJ Garland and Cassidy Lejeune	State Submitter: LDWF/Lafourche Parish
Submit Date: 2013.04.16	State Comments:

Site Information: A10	Location Information		
Name: Belle Lake Rookery	Parish: Vermilion		
	Quad Name: Fearman Lake		
Priority: A	Quad Number: 2909223		
Site Alias: N/A	Mile Marker:		
Site Description: Sensitive habitat	Managed (Y/N)?: N		
	Latitude: 29° 40' 55.690" N		
	Longitude: 92° 12' 23.558" W		
Response Cor	siderations		
Site Strategy: Deflection Booming	Site Strategy Comments:		
Site Waterbody Type: Narrow Tidal Channel			
Current Wave Action: Current >1 kt			
Waterbody Opening: < 500 ft			
Resources	At Risk		
ESI Code: 10A	Resources At Risk Comments:		
ESI Description 10A: Salt- and brackish-water marshes	Wading Bird Rookery / Public Preserve		
Contact Information			
Contact: N/A	Special Contact:		
Site Stat	Site Statistics		
Submitted By LDWF-DJ Garland and Cassidy Lejeune	State Submitter: LDWF/Lafourche Parish		
Submit Date: 2013.04.16	State Comments:		

Site Information: A11	Location Information	
Name: Toms Bayou at Fearman Lake	Parish: Vermilion	
	Quad Name: Fearman Lake	
Priority: A	Quad Number: 2909223	
Site Alias: N/A	Mile Marker:	
Site Description: State Property part of State Wildlife	Managed (Y/N)?: Y - Wildlife Refuge	
Refuge	Latitude: 29° 40' 23.110" N	
	Longitude: 92° 09' 27.355" W	
Response Cor	nsiderations	
Site Strategy: Exclusion Booming	Site Strategy Comments:	
Site Waterbody Type: Narrow Tidal Channel		
Current Wave Action: Currents <1 kt		
Waterbody Opening: < 500 ft		
Resources	At Risk	
ESI Code: 10A	Resources At Risk Comments:	
ESI Description 10A: Salt- and brackish-water marshes	Sensitive Habitat	
Contact Information		
Contact: LDWF	Special Contact:	
Site Statistics		
Submitted By LDWF-DJ Garland and Cassidy Lejeune	State Submitter: LDWF/Lafourche Parish/LDEQ	
Submit Date: 2013.04.16	State Comments:	

Site Information: A12	Location Information
Name: Inlet for Fearman Lake	Parish: Vermilion
	Quad Name: Fearman Lake
Priority: A	Quad Number: 2909223
Site Alias: None	Mile Marker:
Site Description: State Property part of State Wildlife	Managed (Y/N)?: Y - Wildlife Refuge
Refuge	Latitude: 29° 40' 22.351" N
	Longitude: 92° 08' 00.540" W
Response Cor	siderations
Site Strategy: Deflection Booming	Site Strategy Comments:
Site Waterbody Type: Narrow Tidal Channel	
Current Wave Action: Current >1 kt	
Waterbody Opening: < 500 ft	
Resources	At Risk
ESI Code: 10A	Resources At Risk Comments:
ESI Description 10A: Salt- and brackish-water marshes	Sensitive Habitat / Paul Rainey Wildlife Sanctuary
Contact Information	
Contact: LDWF	Special Contact:
Site Statistics	
Submitted By Rebecca Broussard	State Submitter: DEQ/Vermilion Parish/LDWF/DNR/CPRA
Submit Date: 2012.09.12	State Comments: Agencies Concur with point

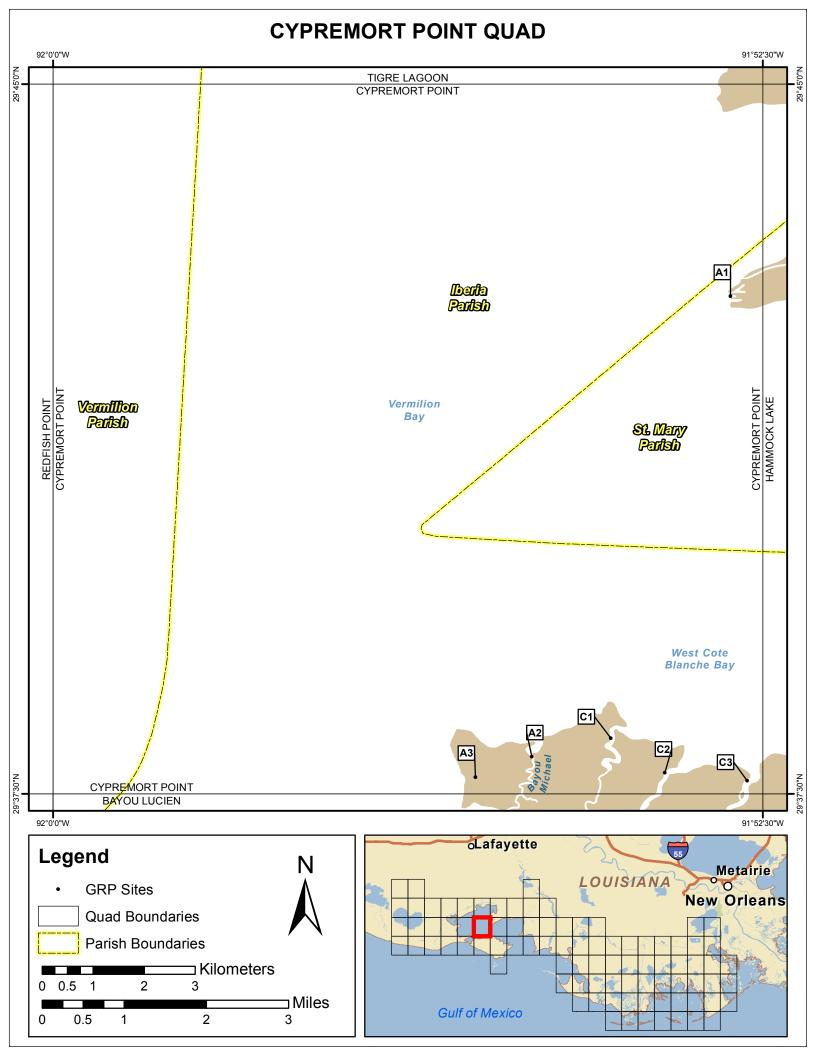
Site Information: A13	Location Information	
Name: Bayou Prien at Vermilion Bay	Parish: Vermilion	
	Quad Name: Fearman Lake	
Priority: A	Quad Number: 2909223	
Site Alias: N/A	Mile Marker:	
Site Description: State Property part of State Wildlife	Managed (Y/N)?: Y - Wildlife Refuge	
Refuge	Latitude: 29° 39' 12.682" N	
	Longitude: 92° 07' 45.212" W	
Response Cor	siderations	
Site Strategy: Exclusion Booming	Site Strategy Comments:	
Site Waterbody Type: Narrow Tidal Channel		
Current Wave Action: Currents <1 kt		
Waterbody Opening: < 500 ft		
Resources	At Risk	
ESI Code: 10A	Resources At Risk Comments:	
ESI Description 10A: Salt- and brackish-water marshes	Sensitive Habitat	
Contact Information		
Contact: LDWF	Special Contact:	
Site Statistics		
Submitted By LDWF-DJ Garland and Cassidy Lejeune	State Submitter: LDWF/Lafourche Parish/LDEQ	
Submit Date: 2013.04.16	State Comments:	



Site Information: A1	Location Information		
Name: Mouth of 4-Mile Cut	Parish: Vermilion		
	Quad Name: Redfish Point		
Priority: A	Quad Number: 2909224		
Site Alias: N/A	Mile Marker:		
Site Description: Sensitive Habitat	Managed (Y/N)?: N		
	Latitude: 29° 44' 31.709" N		
	Longitude: 92° 06' 45.099" W		
Response Cor	siderations		
Site Strategy: Deflection Booming	Site Strategy Comments:		
Site Waterbody Type: Narrow Tidal Channel			
Current Wave Action: Current >1 kt			
Waterbody Opening: 500-1000 ft			
Resources	At Risk		
ESI Code: 10A	Resources At Risk Comments:		
ESI Description 10A: Salt- and brackish-water marshes	Sensitive Habitat		
Contact Information			
Contact: N/A	Special Contact:		
Site Stat	Site Statistics		
Submitted By DEQ-Shane Miller and Steve Lorio	State Submitter: DEQ-Shane Miller and Steve Lorio		
Submit Date: 2013.04.16	State Comments: Sensitive Habitat		

Site Information: A2	Location Information	
Name: Redfish Point Inlet at Vermilion Bay	Parish: Vermilion	
	Quad Name: Redfish Point	
Priority: A	Quad Number: 2909224	
Site Alias: N/A	Mile Marker:	
Site Description: State Refuge part of Marsh Island Refuge	Managed (Y/N)?: Y - Wildlife Refuge	
	Latitude: 29° 41' 45.921" N	
	Longitude: 92° 06' 12.480" W	
Response Cor	nsiderations	
Site Strategy: Deflection Booming	Site Strategy Comments:	
Site Waterbody Type: Narrow Tidal Channel		
Current Wave Action: Current >1 kt		
Waterbody Opening: < 500 ft		
Resources	At Risk	
ESI Code: 10A	Resources At Risk Comments:	
ESI Description 10A: Salt- and brackish-water marshes	Sensitive Habitat	
Contact Information		
Contact: LDWF	Special Contact:	
Site Statistics		
Submitted By LDWF-DJ Garland and Cassidy Lejeune	State Submitter: LDWF/Lafourche Parish/LDEQ	
Submit Date: 2013.04.16	State Comments:	

Site Information: A3	Location Information		
Name: Inlet To Refuge at Vermilion Bay	Parish: Vermilion		
	Quad Name: Redfish Point		
Priority: A	Quad Number: 2909224		
Site Alias: N/A	Mile Marker:		
Site Description: State Refuge part of Marsh Island Refuge	Managed (Y/N)?: Y - Wildlife Refuge		
	Latitude: 29° 37' 47.258" N		
	Longitude: 92° 02' 12.442" W		
Response Cor	nsiderations		
Site Strategy: Exclusion Booming	Site Strategy Comments:		
Site Waterbody Type: Narrow Tidal Channel			
Current Wave Action: Currents <1 kt			
Waterbody Opening: < 500 ft			
Resources	At Risk		
ESI Code: 10A	Resources At Risk Comments:		
ESI Description 10A: Salt- and brackish-water marshes	Sensitive Habitat		
Contact Information			
Contact: LDWF	Special Contact:		
Site Stat	Site Statistics		
Submitted By LDWF-DJ Garland and Cassidy Lejeune	State Submitter: LDWF/Lafourche Parish/LDEQ		
Submit Date: 2013.04.16	State Comments:		



Site Information: A1	Location Information	
Name: Cypremort Point Business & Residences	Parish: St. Mary	
	Quad Name: Cypremort Point	
Priority: A	Quad Number: 2909117	
Site Alias: Cypremort Point Residential Recreation Area (Submitted by State)	Mile Marker:	
Site Description: Residential/Rec Area	Managed (Y/N)?: N	
	Latitude: 29° 42' 45.634" N	
	Longitude: 91° 52′ 50.419″ W	
Response Cor	nsiderations	
Site Strategy: Exclusion Booming	Site Strategy Comments:	
Site Waterbody Type: Narrow Channel		
Current Wave Action: Currents <1 kt		
Waterbody Opening: < 500 ft		
Resources	a At Risk	
ESI Code:	Resources At Risk Comments:	
ESI Description	Two inlets to be considered	
Contact Information		
Contact: N/A	Special Contact:	
Site Statistics		
Submitted By EOC	State Submitter: DEQ/ St Mary Parish/DNR/CPRA	
Submit Date: 2012.10.01	State Comments: State Concurs with Parish	

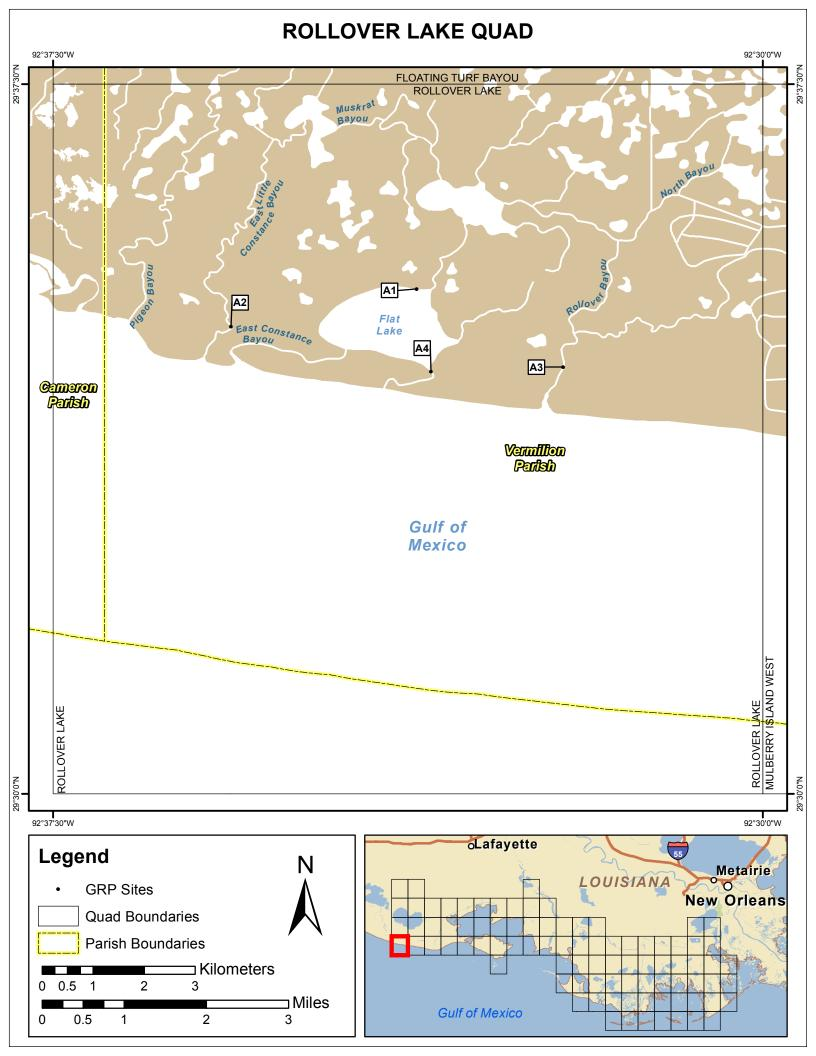
Site Information: A2	Location Information
Name: Bayou Michel	Parish: Iberia
	Quad Name: Cypremort Point
Priority: A	Quad Number: 2909117
Site Alias: N/A	Mile Marker:
Site Description: State Refuge part of Marsh Island Refuge	Managed (Y/N)?: Y - Wildlife Refuge
	Latitude: 29° 37' 53.688" N
	Longitude: 91° 54' 56.372" W
Response Cor	siderations
Site Strategy: Deflection Booming	Site Strategy Comments:
Site Waterbody Type: Narrow Tidal Channel	
Current Wave Action: Current >1 kt	
Waterbody Opening: < 500 ft	
Resources	s At Risk
ESI Code: 10A	Resources At Risk Comments:
ESI Description 10A: Salt- and brackish-water marshes	Sensitive habitat
Contact Information	
Contact: LDWF	Special Contact:
Site Statistics	
Submitted By LDWF-DJ Garland and Cassidy Lejeune	State Submitter: LDWF/Lafourche Parish/LDEQ
Submit Date: 2013.04.16	State Comments:

Site Information: A3	Location Information
Name: Multiple Bayous	Parish: Iberia
	Quad Name: Cypremort Point
Priority: A	Quad Number: 2909117
Site Alias: N/A	Mile Marker:
Site Description: State Refuge part of Marsh Island Refuge	Managed (Y/N)?: Y - Wildlife Refuge
	Latitude: 29° 37' 40.759" N
	Longitude: 91° 55' 32.247" W
Response Cor	nsiderations
Site Strategy: Exclusion Booming	Site Strategy Comments:
Site Waterbody Type: Narrow Tidal Channel	
Current Wave Action: Currents <1 kt	
Waterbody Opening: 500-1000 ft	
Resources	s At Risk
ESI Code: 10A	Resources At Risk Comments:
ESI Description 10A: Salt- and brackish-water marshes	Sensitive habitat
Contact Information	
Contact: LDWF	Special Contact:
Site Statistics	
Submitted By DEQ-Shane Miller and Steve Lorio	State Submitter: DEQ-Shane Miller and Steve Lorio
Submit Date: 2013.04.16	State Comments: Sensitive Habitat

Site Information: C1	Location Information
Name: Entrance to Lucien Bayou from Vermilion Bay	Parish: Iberia
	Quad Name: Cypremort Point
Priority: C	Quad Number: 2909117
Site Alias: None	Mile Marker:
Site Description: State Refuge part of Marsh Island Refuge	Managed (Y/N)?: Y - Wildlife Refuge
	Latitude: 29° 38' 05.334" N
	Longitude: 91° 54' 06.247" W
Response Cor	nsiderations
Site Strategy: Deflection Booming	Site Strategy Comments:
Site Waterbody Type: Narrow Tidal Channel	
Current Wave Action: Current >1 kt	
Waterbody Opening: < 500 ft	
Resources	s At Risk
ESI Code: 10A	Resources At Risk Comments:
ESI Description 10A: Salt- and brackish-water marshes	Sensitive habitat
Contact Information	
Contact: LDWF	Special Contact:
Site Statistics	
Submitted By Prescott Marshall	State Submitter: DEQ/Iberia Parish/LDWF/DNR/CPRA
Submit Date: 2012.09.12	State Comments: Agencies concur with point

Site Information: C2	Location Information
Name: Entrance to Platte Bayou from Vermilion Bay	Parish: Iberia
	Quad Name: Cypremort Point
Priority: C	Quad Number: 2909117
Site Alias: None	Mile Marker:
Site Description: State Refuge part of Marsh Island Refuge	Managed (Y/N)?: Y - Wildlife Refuge
one besonption. Clate Holdge part of Malon lotaria Holdge	Latitude: 29° 37' 43.236" N
	Longitude: 91° 53' 32.074" W
Response Cor	nsiderations
Site Strategy: Deflection Booming	Site Strategy Comments:
Site Waterbody Type: Narrow Tidal Channel	
Current Wave Action: Current >1 kt	
Waterbody Opening: 500-1000 ft	
Resources	a At Risk
ESI Code: 10A	Resources At Risk Comments:
ESI Description 10A: Salt- and brackish-water marshes	Sensitive habitat
Contact Information	
Contact: LDWF	Special Contact:
Site Statistics	
Submitted By Prescott Marshall	State Submitter: DEQ/Iberia Parish/LDWF/DNR/CPRA
Submit Date: 2012.09.12	State Comments: Agencies concur with point

Site Information: C3	Location Information
Name: LDWF Marsh Island Station	Parish: Iberia
	Quad Name: Cypremort Point
Priority: C	Quad Number: 2909117
Site Alias: None	Mile Marker:
Site Description: State Refuge part of Marsh Island Refuge	Managed (Y/N)?: Y - Wildlife Refuge
one besonption. Clate Holdge part of Malon lotaria Holdge	Latitude: 29° 37' 38.264" N
	Longitude: 91° 52' 39.850" W
Response Considerations	
Site Strategy: Diversion Booming to Collection Point	Site Strategy Comments:
Site Waterbody Type: Narrow Tidal Channel	
Current Wave Action: Current >1 kt	
Waterbody Opening: < 500 ft	
Resources	s At Risk
ESI Code: 10A	Resources At Risk Comments:
ESI Description 10A: Salt- and brackish-water marshes	Sensitive habitat
Contact Information	
Contact: LDWF	Special Contact:
Site Statistics	
Submitted By Prescott Marshall	State Submitter: DEQ/Iberia Parish/LDWF/DNR/CPRA
Submit Date: 2012.09.12	State Comments: Agencies concur with point

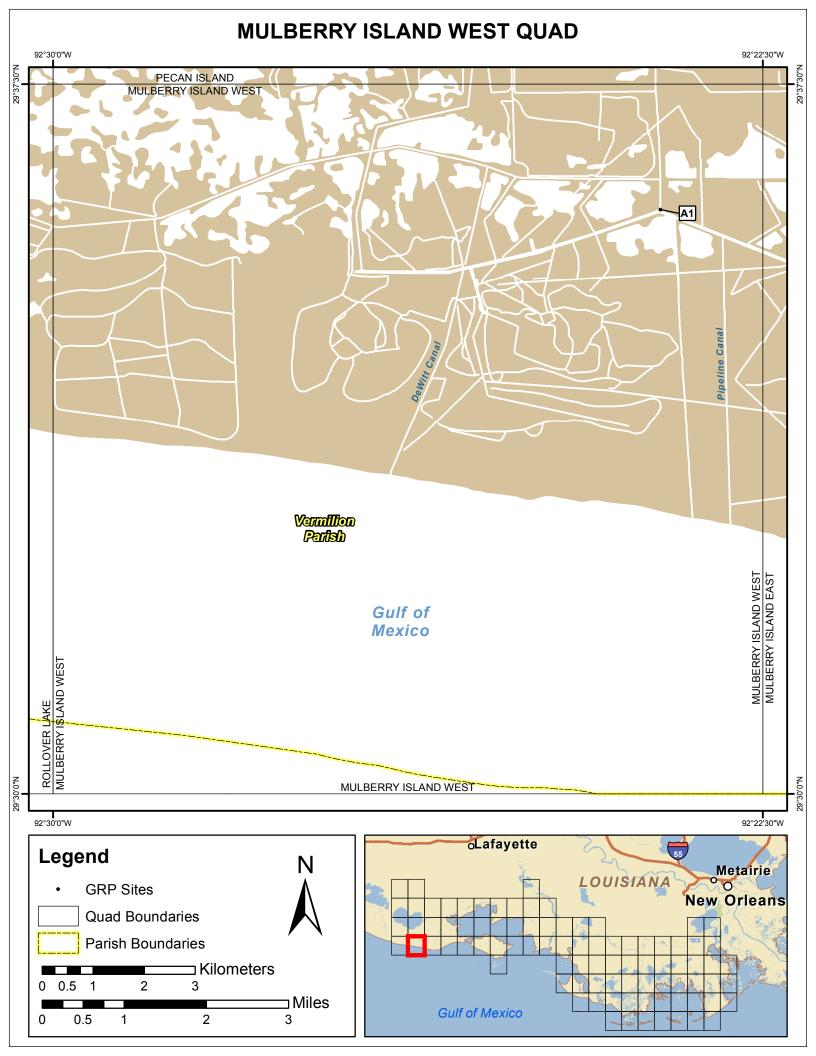


Site Information: A1	Location Information	
Name: Bayou connecting Flat Lake with Rollover Lake	Parish: Vermilion	
	Quad Name: Rollover Lake	
Priority: A	Quad Number: 2909228	
Site Alias: N/A	Mile Marker:	
Site Description: State Refuge part of Rockefeller Refuge	Managed (Y/N)?: Y - Wildlife Refuge	
	Latitude: 29° 35' 20.278" N	
	Longitude: 92° 33' 39.594" W	
Response Cor	siderations	
Site Strategy: Deflection Booming	Site Strategy Comments:	
Site Waterbody Type: Narrow Tidal Channel		
Current Wave Action: Current >1 kt		
Waterbody Opening: < 500 ft		
Resources	At Risk	
ESI Code: 10A/9A	Resources At Risk Comments:	
ESI Description 10A: Salt- and brackish-water marshes / 9A: Sheltered tidal flats	Sensitive Habitat	
Contact Information		
Contact: LDWF	Special Contact:	
Site Statistics		
Submitted By DEQ-Shane Miller and Steve Lorio	State Submitter: DEQ-Shane Miller and Steve Lorio	
Submit Date: 2013.04.16	State Comments: Connects Flat Lake with Rollover Lake	

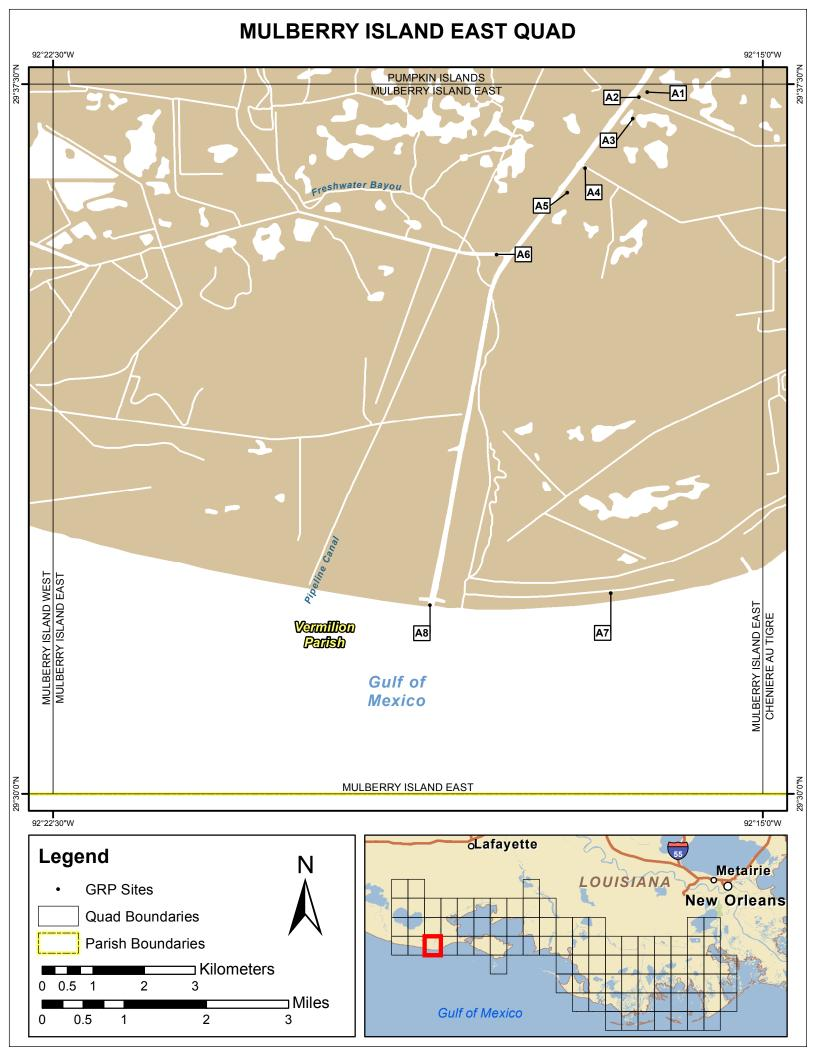
Site Information: A2	Location Information
Name: Inlet To Marsh at GOM	Parish: Vermilion
	Quad Name: Rollover Lake
Priority: A	Quad Number: 2909228
Site Alias: N/A	Mile Marker:
Site Description: State Refuge part of Rockefeller Refuge	Managed (Y/N)?: Y - Wildlife Refuge
one besonption. Claid Koluge part of Recipion Rolage	Latitude: 29° 34' 56.406" N
	Longitude: 92° 35' 37.188" W
Response Cor	nsiderations
Site Strategy: Diversion Booming to Collection Point	Site Strategy Comments:
Site Waterbody Type: Narrow Tidal Channel	
Current Wave Action: Current >1 kt	
Waterbody Opening: < 500 ft	
Resources	s At Risk
<b>ESI Code:</b> 10A/5/2A	Resources At Risk Comments:
<b>ESI Description</b> 10A: Salt- and brackish-water marshes / 5: Mixed sand and gravel beaches / 2A: Exposed Wave-cut Platform in clay	Sensitive Habitat
Contact Information	
Contact: LDWF	Special Contact:
Site Statistics	
Submitted By LDWF-DJ Garland and Cassidy Lejeune	State Submitter: LDWF/Lafourche Parish/LDEQ
Submit Date: 2013.04.16	State Comments:

Site Information: A3	Location Information
Name: Rockefeller Inlet	Parish: Vermilion
	Quad Name: Rollover Lake
Priority: A	Quad Number: 2909228
Site Alias: N/A	Mile Marker:
Site Description: State Refuge part of Rockefeller Refuge	Managed (Y/N)?: Y - Wildlife Refuge
	Latitude: 29° 34' 30.653" N
	Longitude: 92° 32' 06.493" W
Response Cor	nsiderations
Site Strategy: Diversion Booming to Collection Point	Site Strategy Comments:
Site Waterbody Type: Narrow Tidal Channel	
Current Wave Action: Current >1 kt	
Waterbody Opening: < 500 ft	
Resources	s At Risk
<b>ESI Code:</b> 10A/5/2A	Resources At Risk Comments:
<b>ESI Description</b> 10A: Salt- and brackish-water marshes / 5: Mixed sand and gravel beaches / 2A: Exposed Wave-cut Platform in clay	Sensitive Habitat
Contact Information	
Contact: LDWF	Special Contact:
Site Statistics	
Submitted By DNR/CPRA	State Submitter: DNR/CPRA
Submit Date: 2013.04.16	State Comments:

Site Information: A4	Location Information	
Name: Rollover Primary Inlet	Parish: Vermilion	
	Quad Name: Rollover Lake	
Priority: A	Quad Number: 2909228	
Site Alias: None	Mile Marker:	
Site Description: State Refuge part of Rockefeller Refuge	Managed (Y/N)?: Y - Wildlife Refuge	
	Latitude: 29° 34' 27.547" N	
	Longitude: 92° 33' 30.330" W	
Response Cor	nsiderations	
Site Strategy: Deferred Action	Site Strategy Comments:	
Site Waterbody Type: Entrance to Bays, etc		
Current Wave Action: Breaking Waves >1.5 ft		
Waterbody Opening: >2500 ft		
Resources	At Risk	
ESI Code: 10A/2A	Resources At Risk Comments:	
ESI Description 10A: Salt- and brackish-water marshes / 2A: Exposed Wave-cut Platform in clay	Sensitive Habitat	
Contact Information		
Contact: LDWF	Special Contact:	
Site Stat	istics	
Submitted By Rebecca Broussard	State Submitter: DEQ/Vermilion Parish/LDWF/DNR/CPRA	
Submit Date: 2012.09.12	State Comments: Agencies Concur with point	



Site Information: A1	Location Information
Name: Canal juncture	Parish: Vermilion
	Quad Name: Mulberry Island West
Priority: A	Quad Number: 2909229
Site Alias: N/A	Mile Marker:
Site Description: Sensitive Habitat	Managed (Y/N)?: N
	Latitude: 29° 36' 10.576" N
	Longitude: 92° 23' 34.814" W
Response Cor	nsiderations
Site Strategy: Deflection Booming	Site Strategy Comments:
Site Waterbody Type: Narrow Tidal Channel	
Current Wave Action: Current >1 kt	
Waterbody Opening: < 500 ft	
Resources	At Risk
ESI Code: 10A	Resources At Risk Comments:
ESI Description 10A: Salt- and brackish-water marshes	Sensitive Habitat
Contact Inf	ormation
Contact: N/A	Special Contact:
Site Stat	tistics
Submitted By DEQ-Shane Miller and Steve Lorio	State Submitter: DEQ-Shane Miller and Steve Lorio
Submit Date: 2013.04.16	State Comments: Sensitive Habitat



Site Information: A1	Location Information
Name: Breach	Parish: Vermilion
	Quad Name: Mulberry Island East
Priority: A	Quad Number: 2909230
Site Alias: N/A	Mile Marker:
Site Description: Sensitive Habitat	Managed (Y/N)?: N
	Latitude: 29° 37' 24.922" N
	Longitude: 92° 16' 13.128" W
Response Cor	nsiderations
Site Strategy: Deflection Booming	Site Strategy Comments:
Site Waterbody Type: Narrow Tidal Channel	
Current Wave Action: Current >1 kt	
Waterbody Opening: < 500 ft	
Resources	At Risk
ESI Code: 10A	Resources At Risk Comments:
ESI Description 10A: Salt- and brackish-water marshes	Sensitive Habitat
Contact Inf	ormation
Contact: N/A	Special Contact:
Site Stat	tistics
Submitted By DEQ-Shane Miller and Steve Lorio	State Submitter: DEQ-Shane Miller and Steve Lorio
Submit Date: 2013.04.16	State Comments: Sensitive Habitat

Site Information: A2	Location Information	
Name: Bayous at Freshwater Bayou (north)	Parish: Vermilion	
	Quad Name: Mulberry Island East	
Priority: A	Quad Number: 2909230	
Site Alias: N/A	Mile Marker:	
Site Description: Sensitive Habitat	Managed (Y/N)?: N	
	Latitude: 29° 37' 21.685" N	
	Longitude: 92° 16' 18.478" W	
Response Cor	nsiderations	
Site Strategy: Exclusion Booming	Site Strategy Comments:	
Site Waterbody Type: Narrow Tidal Channel		
Current Wave Action: Currents <1 kt		
Waterbody Opening: < 500 ft		
Resources	At Risk	
ESI Code: 10A	Resources At Risk Comments:	
ESI Description 10A: Salt- and brackish-water marshes	Sensitive Habitat	
Contact Information		
Contact: N/A	Special Contact:	
Site Statistics		
Submitted By DEQ-Shane Miller and Steve Lorio	State Submitter: DEQ-Shane Miller and Steve Lorio	
Submit Date: 2013.04.16	State Comments: Sensitive Habitat	

Site Information: A3	Location Information		
Name: Bayous at Freshwater Bayou (south)	Parish: Vermilion		
	Quad Name: Mulberry Island East		
Priority: A	Quad Number: 2909230		
Site Alias: N/A	Mile Marker:		
Site Description: Sensitive Habitat	Managed (Y/N)?: N		
	Latitude: 29° 37' 08.179" N		
	Longitude: 92° 16' 22.276" W		
Response Cor	nsiderations		
Site Strategy: Exclusion Booming	Site Strategy Comments:		
Site Waterbody Type: Narrow Tidal Channel			
Current Wave Action: Currents <1 kt			
Waterbody Opening: < 500 ft			
Resources	a At Risk		
ESI Code: 10A	Resources At Risk Comments:		
ESI Description 10A: Salt- and brackish-water marshes	Sensitive Habitat		
Contact Information			
Contact: N/A	Special Contact:		
Site Stat	Site Statistics		
Submitted By DEQ-Shane Miller and Steve Lorio	State Submitter: DEQ-Shane Miller and Steve Lorio		
Submit Date: 2013.04.16	State Comments: Sensitive Habitat		

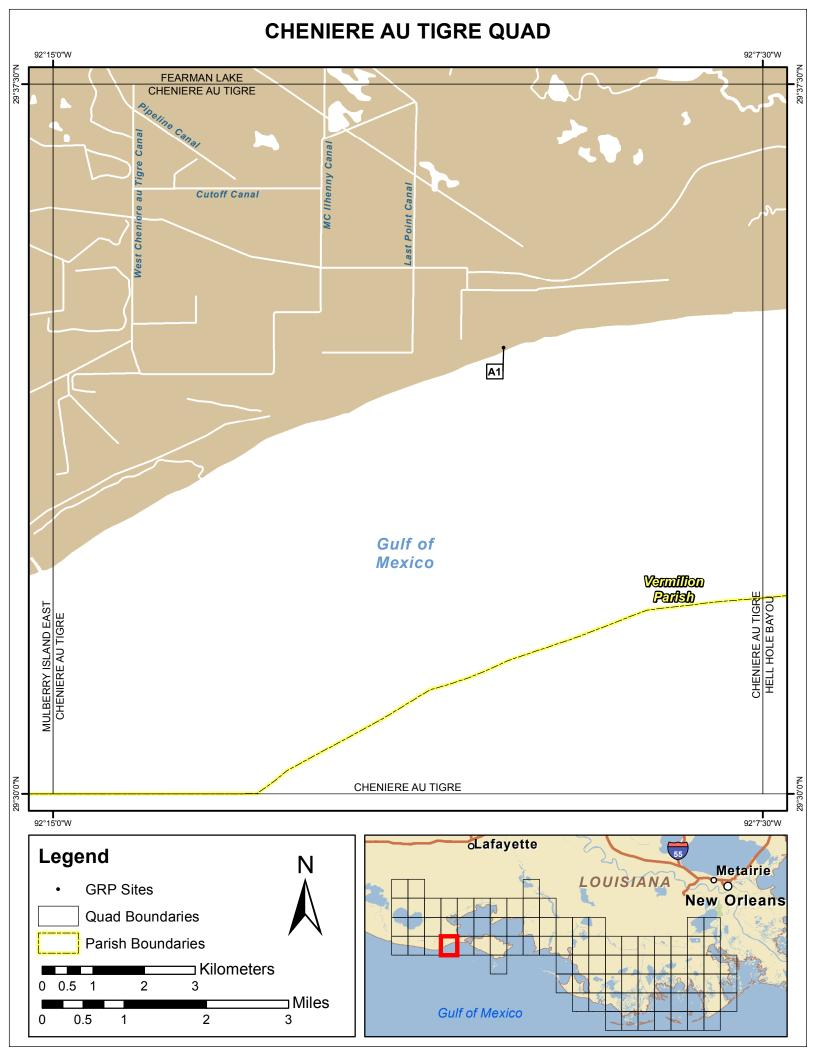
Site Information: A4	Location Information
Name: Canal at Freshwater Bayou (north)	Parish: Vermilion
	Quad Name: Mulberry Island East
Priority: A	Quad Number: 2909230
Site Alias: N/A	Mile Marker:
Site Description: Sensitive Habitat	Managed (Y/N)?: N
	Latitude: 29° 36' 36.711" N
	Longitude: 92° 16' 52.492" W
Response Cor	nsiderations
Site Strategy: Diversion Booming to Collection Point	Site Strategy Comments:
Site Waterbody Type: Narrow Tidal Channel	
Current Wave Action: Current >1 kt	
Waterbody Opening: < 500 ft	
Resources	At Risk
ESI Code: 10A	Resources At Risk Comments:
ESI Description 10A: Salt- and brackish-water marshes	Sensitive Habitat
Contact Inf	ormation
Contact: N/A	Special Contact:
Site Stat	tistics
Submitted By DEQ-Shane Miller and Steve Lorio	State Submitter: DEQ-Shane Miller and Steve Lorio
Submit Date: 2013.04.16	State Comments: Sensitive Habitat

Site Information: A5	Location Information	
Name: Canal at Freshwater Bayou (central)	Parish: Vermilion	
	Quad Name: Mulberry Island East	
Priority: A	Quad Number: 2909230	
Site Alias: N/A	Mile Marker:	
Site Description: Sensitive Habitat	Managed (Y/N)?: N	
	Latitude: 29° 36' 21.182" N	
	Longitude: 92° 17' 03.982" W	
Response Cor	nsiderations	
Site Strategy: Exclusion Booming	Site Strategy Comments:	
Site Waterbody Type: Narrow Tidal Channel		
Current Wave Action: Currents <1 kt		
Waterbody Opening: < 500 ft		
Resources	s At Risk	
ESI Code: 10A	Resources At Risk Comments:	
ESI Description 10A: Salt- and brackish-water marshes	Sensitive Habitat	
Contact Information		
Contact: N/A	Special Contact:	
Site Statistics		
Submitted By DEQ-Shane Miller and Steve Lorio	State Submitter: DEQ-Shane Miller and Steve Lorio	
Submit Date: 2013.04.16	State Comments: Sensitive Habitat	

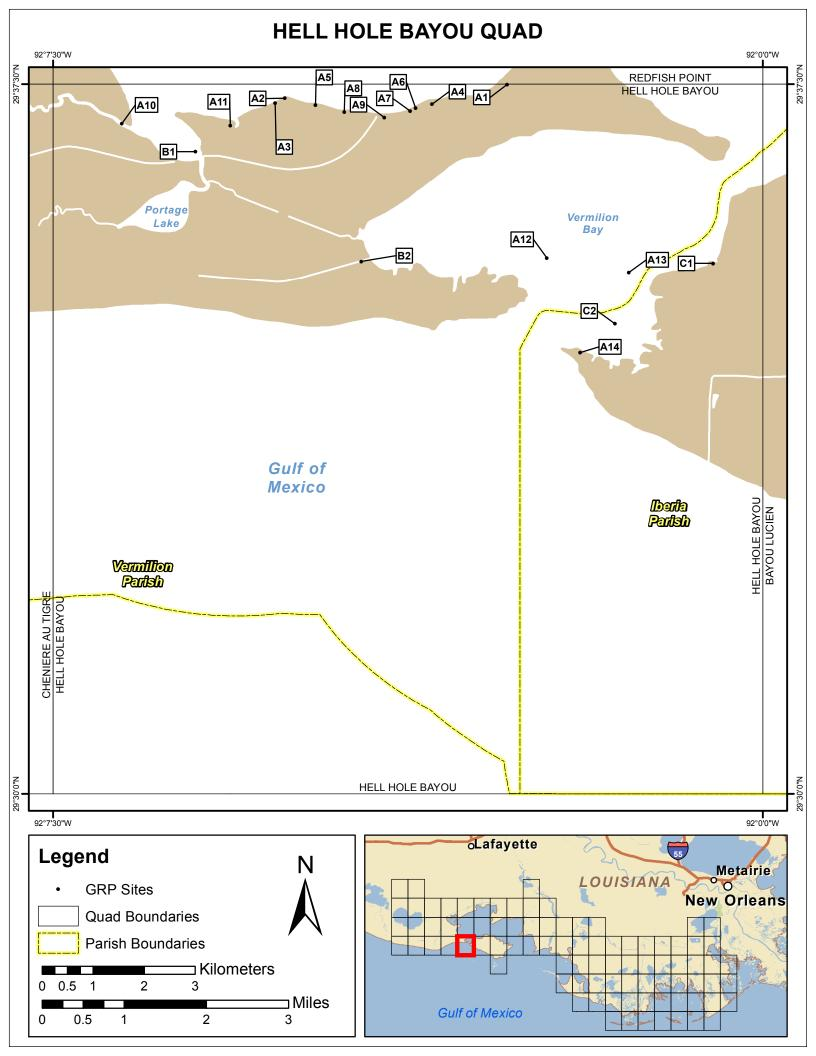
Site Information: A6	Location Information		
Name: Canal at Freshwater Bayou (south)	Parish: Vermilion		
	Quad Name: Mulberry Island East		
Priority: A	Quad Number: 2909230		
Site Alias: N/A	Mile Marker:		
Site Description: Sensitive Habitat	Managed (Y/N)?: N		
	Latitude: 29° 35' 42.113" N		
	Longitude: 92° 17' 48.872" W		
Response Cor	nsiderations		
Site Strategy: Deflection Booming	Site Strategy Comments:		
Site Waterbody Type: Narrow Tidal Channel			
Current Wave Action: Current >1 kt			
Waterbody Opening: < 500 ft			
Resources	s At Risk		
ESI Code: 10A	Resources At Risk Comments:		
ESI Description 10A: Salt- and brackish-water marshes	Sensitive Habitat		
Contact Information			
Contact: N/A	Special Contact:		
Site Stat	Site Statistics		
Submitted By DEQ-Shane Miller and Steve Lorio	State Submitter: DEQ-Shane Miller and Steve Lorio		
Submit Date: 2013.04.16	State Comments: Sensitive Habitat		

Site Information: A7	Location Information	
Name: Cheniere Au Tirge	Parish: Vermilion	
	Quad Name: Mulberry Island East	
Priority: A	Quad Number: 2909230	
Site Alias: None	Mile Marker:	
Site Description: Shorebird Nesting/Loafing	Managed (Y/N)?: N	
	Latitude: 29° 32' 07.362" N	
	Longitude: 92° 16' 36.318" W	
Response Cor	nsiderations	
Site Strategy: Deferred Action	Site Strategy Comments:	
Site Waterbody Type: Straight Coastline		
Current Wave Action: Breaking Waves >1.5 ft		
Waterbody Opening: Not Applicable		
Resources	At Risk	
ESI Code: 5/2A/7	Resources At Risk Comments:	
<b>ESI Description</b> 5: Mixed sand and gravel beaches / 2A: Exposed Wave-cut Platform in clay / 7: Exposed tidal flats	Shorebird Nesting/Loafing	
Contact Information		
Contact: N/A	Special Contact:	
Site Statistics		
Submitted By LDWF-DJ Garland and Cassidy Lejeune	State Submitter: LDWF/Lafourche Parish	
Submit Date: 2013.04.16	State Comments:	

Site Information: A8	Location Information	
Name: Freshwater City	Parish: Vermilion	
	Quad Name: Mulberry Island East	
Priority: A	Quad Number: 2909230	
Site Alias: None	Mile Marker:	
Site Description: Primary Inlet	Managed (Y/N)?: N	
	Latitude: 29° 31' 59.604" N	
	Longitude: 92° 18' 31.019" W	
Response Cor	nsiderations	
Site Strategy: Deflection Booming	Site Strategy Comments:	
Site Waterbody Type: Narrow Tidal Channel		
Current Wave Action: Current >1 kt		
Waterbody Opening: 500-1000 ft		
Resources	s At Risk	
ESI Code: 10A	Resources At Risk Comments:	
ESI Description 10A: Salt- and brackish-water marshes	High Economic Values	
Contact Information		
Contact: N/A	Special Contact:	
Site Sta	tistics	
Submitted By Rebecca Broussard	State Submitter: DEQ/Vermilion Parish/LDWF/DNR/CPRA	
Submit Date: 2012.09.12	State Comments: Agencies Concur with point	



Site Information: A1	Location Information
Name: Dead Man Island	Parish: Vermilion
	Quad Name: Cheniere Au Tigre
Priority: A	Quad Number: 2909231
Site Alias: None	Mile Marker:
Site Description: Nesting area along GOM	Managed (Y/N)?: Y - Wildlife Area
	Latitude: 29° 34' 43.038" N
	Longitude: 92° 10' 14.247" W
Response Cor	nsiderations
Site Strategy: Deferred Action	Site Strategy Comments:
Site Waterbody Type: Straight Coastline	
Current Wave Action: Breaking Waves >1.5 ft	
Waterbody Opening: Not Applicable	
Resources	s At Risk
ESI Code: 5/7	Resources At Risk Comments:
<b>ESI Description</b> 5: Mixed sand and gravel beaches / 7: Exposed tidal flats	Paul J. Rainey Sanctuary
Contact Inf	ormation
Contact: National Audubon Society	Special Contact:
Site Stat	tistics
Submitted By Rebecca Broussard	State Submitter: DEQ/Vermilion Parish/LDWF/DNR/CPRA
Submit Date: 2012.09.12	State Comments: Agencies Concur with point



Site Information: A1	Location Information
Name: Bayou 10 south Vermilion Bay	Parish: Vermilion
	Quad Name: Hell Hole Bayou
Priority: A	Quad Number: 2909232
Site Alias: N/A	Mile Marker:
Site Description: Sensitive Habitat	Managed (Y/N)?: N
	Latitude: 29° 37' 29.830" N
	Longitude: 92° 02' 42.114" W
Response Cor	nsiderations
Site Strategy: Exclusion Booming	Site Strategy Comments:
Site Waterbody Type: Narrow Tidal Channel	
Current Wave Action: Currents <1 kt	
Waterbody Opening: < 500 ft	
Resources	s At Risk
ESI Code: 10A	Resources At Risk Comments:
ESI Description 10A: Salt- and brackish-water marshes	Sensitive Habitat
Contact Information	
Contact: National Audubon Society	Special Contact:
Site Stat	tistics
Submitted By DEQ-Shane Miller and Steve Lorio	State Submitter: DEQ-Shane Miller and Steve Lorio
Submit Date: 2013.04.16	State Comments: Sensitive Habitat

Site Information: A2	Location Information	
Name: Bayou 03 south Vermilion Bay	Parish: Vermilion	
	Quad Name: Hell Hole Bayou	
Priority: A	Quad Number: 2909232	
Site Alias: N/A	Mile Marker:	
Site Description: State Area part of State Wildlife Refuge	Managed (Y/N)?: Y - Wildlife Refuge	
	Latitude: 29° 37' 21.103" N	
	Longitude: 92° 05' 03.173" W	
Response Cor	nsiderations	
Site Strategy: Exclusion Booming	Site Strategy Comments:	
Site Waterbody Type: Narrow Tidal Channel		
Current Wave Action: Currents <1 kt		
Waterbody Opening: < 500 ft		
Resources	s At Risk	
ESI Code: 10A	Resources At Risk Comments:	
ESI Description 10A: Salt- and brackish-water marshes	Sensitive Habitat	
Contact Information		
Contact: LDWF	Special Contact:	
Site Stat	Site Statistics	
Submitted By DEQ-Shane Miller and Steve Lorio	State Submitter: DEQ-Shane Miller and Steve Lorio	
Submit Date: 2013.04.16	State Comments: Sensitive Habitat	

Site Information: A3	Location Information	
Name: Bayou 02 south Vermilion Bay	Parish: Vermilion	
	Quad Name: Hell Hole Bayou	
Priority: A	Quad Number: 2909232	
Site Alias: N/A	Mile Marker:	
Site Description: State Area part of State Wildlife Refuge	Managed (Y/N)?: Y - Wildlife Refuge	
one beschphen. Claid have part of Claid Whanto Holdge	Latitude: 29° 37' 18.113" N	
	Longitude: 92° 05' 09.151" W	
Response Cor	nsiderations	
Site Strategy: Exclusion Booming	Site Strategy Comments:	
Site Waterbody Type: Narrow Tidal Channel		
Current Wave Action: Currents <1 kt		
Waterbody Opening: < 500 ft		
Resources	s At Risk	
ESI Code: 10A	Resources At Risk Comments:	
ESI Description 10A: Salt- and brackish-water marshes	Sensitive Habitat	
Contact Information		
Contact: LDWF	Special Contact:	
Site Statistics		
Submitted By DEQ-Shane Miller and Steve Lorio	State Submitter: DEQ-Shane Miller and Steve Lorio	
Submit Date: 2013.04.16	State Comments: Sensitive Habitat	

Site Information: A4	Location Information
Name: Bayou 09 south Vermilion Bay	Parish: Vermilion
	Quad Name: Hell Hole Bayou
Priority: A	Quad Number: 2909232
Site Alias: N/A	Mile Marker:
Site Description: State Area part of State Wildlife Refuge	Managed (Y/N)?: Y - Wildlife Refuge
	Latitude: 29° 37' 17.254" N
	Longitude: 92° 03' 29.758" W
Response Cor	nsiderations
Site Strategy: Exclusion Booming	Site Strategy Comments:
Site Waterbody Type: Narrow Tidal Channel	
Current Wave Action: Currents <1 kt	
Waterbody Opening: < 500 ft	
Resources	s At Risk
ESI Code: 10A	Resources At Risk Comments:
ESI Description 10A: Salt- and brackish-water marshes	Sensitive Habitat
Contact Information	
Contact: LDWF	Special Contact:
Site Stat	tistics
Submitted By DEQ-Shane Miller and Steve Lorio	State Submitter: DEQ-Shane Miller and Steve Lorio
Submit Date: 2013.04.16	State Comments: Sensitive Habitat

Site Information: A5	Location Information		
Name: Bayou 04 south Vermilion Bay	Parish: Vermilion		
	Quad Name: Hell Hole Bayou		
Priority: A	Quad Number: 2909232		
Site Alias: N/A	Mile Marker:		
Site Description: State Area part of State Wildlife Refuge	Managed (Y/N)?: Y - Wildlife Refuge		
	Latitude: 29° 37' 16.741" N		
	Longitude: 92° 04' 43.707" W		
Response Cor	nsiderations		
Site Strategy: Deflection Booming	Site Strategy Comments:		
Site Waterbody Type: Narrow Tidal Channel			
Current Wave Action: Current >1 kt			
Waterbody Opening: < 500 ft			
Resources	s At Risk		
ESI Code: 10A	Resources At Risk Comments:		
ESI Description 10A: Salt- and brackish-water marshes	Sensitive Habitat		
Contact Information			
Contact: LDWF	Special Contact:		
Site Stat	Site Statistics		
Submitted By DEQ-Shane Miller and Steve Lorio	State Submitter: DEQ-Shane Miller and Steve Lorio		
Submit Date: 2013.04.16	State Comments: Sensitive Habitat		

Site Information: A6	Location Information		
Name: Bayou 08 south Vermilion Bay	Parish: Vermilion		
	Quad Name: Hell Hole Bayou		
Priority: A	Quad Number: 2909232		
Site Alias: N/A	Mile Marker:		
Site Description: State Area part of State Wildlife Refuge	Managed (Y/N)?: Y - Wildlife Refuge		
	Latitude: 29° 37' 14.942" N		
	Longitude: 92° 03' 40.152" W		
Response Cor	nsiderations		
Site Strategy: Exclusion Booming	Site Strategy Comments:		
Site Waterbody Type: Narrow Tidal Channel			
Current Wave Action: Currents <1 kt			
Waterbody Opening: < 500 ft			
Resources	s At Risk		
ESI Code: 10A	Resources At Risk Comments:		
ESI Description 10A: Salt- and brackish-water marshes	Sensitive Habitat		
Contact Information			
Contact: LDWF	Special Contact:		
Site Stat	Site Statistics		
Submitted By DEQ-Shane Miller and Steve Lorio	State Submitter: DEQ-Shane Miller and Steve Lorio		
Submit Date: 2013.04.16	State Comments: Sensitive Habitat		

Site Information: A7	Location Information	
Name: Bayou 07 south Vermilion Bay	Parish: Vermilion	
	Quad Name: Hell Hole Bayou	
Priority: A	Quad Number: 2909232	
Site Alias: N/A	Mile Marker:	
Site Description: State Area part of State Wildlife Refuge	Managed (Y/N)?: Y - Wildlife Refuge	
	Latitude: 29° 37' 12.956" N	
	Longitude: 92° 03' 43.551" W	
Response Cor	nsiderations	
Site Strategy: Exclusion Booming	Site Strategy Comments:	
Site Waterbody Type: Narrow Tidal Channel		
Current Wave Action: Currents <1 kt		
Waterbody Opening: < 500 ft		
Resources	s At Risk	
ESI Code: 10A	Resources At Risk Comments:	
ESI Description 10A: Salt- and brackish-water marshes	Sensitive Habitat	
Contact Information		
Contact: LDWF	Special Contact:	
Site Statistics		
Submitted By DEQ-Shane Miller and Steve Lorio	State Submitter: DEQ-Shane Miller and Steve Lorio	
Submit Date: 2013.04.16	State Comments: Sensitive Habitat	

Site Information: A8	Location Information		
Name: Bayou 05 south Vermilion Bay	Parish: Vermilion		
	Quad Name: Hell Hole Bayou		
Priority: A	Quad Number: 2909232		
Site Alias: N/A	Mile Marker:		
Site Description: State Area part of State Wildlife Refuge	Managed (Y/N)?: Y - Wildlife Refuge		
	Latitude: 29° 37' 12.349" N		
	Longitude: 92° 04' 25.394" W		
Response Cor	nsiderations		
Site Strategy: Deflection Booming	Site Strategy Comments:		
Site Waterbody Type: Narrow Tidal Channel			
Current Wave Action: Current >1 kt			
Waterbody Opening: < 500 ft			
Resources	s At Risk		
ESI Code: 10A	Resources At Risk Comments:		
ESI Description 10A: Salt- and brackish-water marshes	Sensitive Habitat		
Contact Information			
Contact: LDWF	Special Contact:		
Site Stat	Site Statistics		
Submitted By DEQ-Shane Miller and Steve Lorio	State Submitter: DEQ-Shane Miller and Steve Lorio		
Submit Date: 2013.04.16	State Comments: Sensitive Habitat		

Site Information: A9	Location Information	
Name: Bayou 06 south Vermilion Bay	Parish: Vermilion	
	Quad Name: Hell Hole Bayou	
Priority: A	Quad Number: 2909232	
Site Alias: N/A	Mile Marker:	
Site Description: Sensitive Habitat	Managed (Y/N)?: N	
	Latitude: 29° 37' 09.000" N	
	Longitude: 92° 04' 00.076" W	
Response Cor	nsiderations	
Site Strategy: Exclusion Booming	Site Strategy Comments:	
Site Waterbody Type: Narrow Tidal Channel		
Current Wave Action: Currents <1 kt		
Waterbody Opening: < 500 ft		
Resources	At Risk	
ESI Code: 10A	Resources At Risk Comments:	
ESI Description 10A: Salt- and brackish-water marshes	Sensitive Habitat	
Contact Information		
Contact: N/A	Special Contact:	
Site Statistics		
Submitted By DEQ-Shane Miller and Steve Lorio	State Submitter: DEQ-Shane Miller and Steve Lorio	
Submit Date: 2013.04.16	State Comments: Sensitive Habitat	

Site Information: A10	Location Information		
Name: Hog Bayou Inlet at Vermilion Bay	Parish: Vermilion		
	Quad Name: Hell Hole Bayou		
Priority: A	Quad Number: 2909232		
Site Alias: N/A	Mile Marker:		
Site Description: State Area part of State Wildlife Refuge	Managed (Y/N)?: Y - Wildlife Refuge		
	Latitude: 29° 37' 05.124" N		
	Longitude: 92° 06' 46.363" W		
Response Cor	nsiderations		
Site Strategy: Deflection Booming	Site Strategy Comments:		
Site Waterbody Type: Narrow Tidal Channel			
Current Wave Action: Current >1 kt			
Waterbody Opening: < 500 ft			
Resources	At Risk		
ESI Code: 10A	Resources At Risk Comments:		
ESI Description 10A: Salt- and brackish-water marshes	Sensitive habitat		
Contact Information			
Contact: LDWF	Special Contact:		
Site Stat	Site Statistics		
Submitted By LDWF-DJ Garland and Cassidy Lejeune	State Submitter: LDWF/Lafourche Parish		
Submit Date: 2013.04.16	State Comments:		

Site Information: A11	Location Information
Name: Bayou 01 south Vermilion Bay	Parish: Vermilion
	Quad Name: Hell Hole Bayou
Priority: A	Quad Number: 2909232
Site Alias: N/A	Mile Marker:
Site Description: State Area part of State Wildlife Refuge	Managed (Y/N)?: Y - Wildlife Refuge
	Latitude: 29° 37' 03.855" N
	Longitude: 92° 05' 37.623" W
Response Cor	nsiderations
Site Strategy: Deflection Booming	Site Strategy Comments:
Site Waterbody Type: Narrow Tidal Channel	
Current Wave Action: Current >1 kt	
Waterbody Opening: < 500 ft	
Resources	a At Risk
ESI Code: 10A	Resources At Risk Comments:
ESI Description 10A: Salt- and brackish-water marshes	Sensitive Habitat
Contact Information	
Contact: LDWF	Special Contact:
Site Stat	tistics
Submitted By DEQ-Shane Miller and Steve Lorio	State Submitter: DEQ-Shane Miller and Steve Lorio
Submit Date: 2013.04.16	State Comments: Sensitive Habitat

Site Information: A12	Location Information
Name: Bird Rookery SW Pass	Parish: Vermilion
	Quad Name: Hell Hole Bayou
Priority: A	Quad Number: 2909232
Site Alias: None	Mile Marker:
Site Description: Wading bird rookery	Managed (Y/N)?: N
	Latitude: 29° 35' 39.893" N
	Longitude: 92° 02' 16.964" W
Response Cor	nsiderations
Site Strategy: Deferred Action	Site Strategy Comments:
Site Waterbody Type: Straight Coastline	
Current Wave Action: Breaking Waves >1.5 ft	
Waterbody Opening: Not Applicable	
Resources	s At Risk
ESI Code: 10D	Resources At Risk Comments:
ESI Description 10D: Scrub-shrub wetlands	Wading bird rookery
Contact Information	
Contact: National Audubon Society	Special Contact:
Site Statistics	
Submitted By Preexisting Parish Assessment	State Submitter: DEQ/Vermilion Parish/LDWF/DNR/CPRA
Submit Date: 2012.03.13	State Comments: Agencies Concur with point

Site Information: A13	Location Information	
Name: Shell Reefs SW Pass / Island in Vermilion Bay	Parish: Vermilion	
	Quad Name: Hell Hole Bayou	
Priority: A	Quad Number: 2909232	
Site Alias: N/A	Mile Marker:	
Site Description: Bird nesting area	Managed (Y/N)?: N	
	Latitude: 29° 35' 30.588" N	
	Longitude: 92° 01' 24.911" W	
Response Cor	siderations	
Site Strategy: Deferred Action	Site Strategy Comments:	
Site Waterbody Type: Straight Coastline		
Current Wave Action: Breaking Waves >1.5 ft		
Waterbody Opening: Not Applicable		
Resources	At Risk	
ESI Code: 10A	Resources At Risk Comments:	
ESI Description 10A: Salt- and brackish-water marshes	Loafing and nesting area for a variety of bird species	
Contact Information		
Contact: LDWF	Special Contact:	
Site Statistics		
Submitted By LDWF-DJ Garland and Cassidy Lejeune	State Submitter: LDWF/Lafourche Parish	
Submit Date: 2013.04.16	State Comments:	

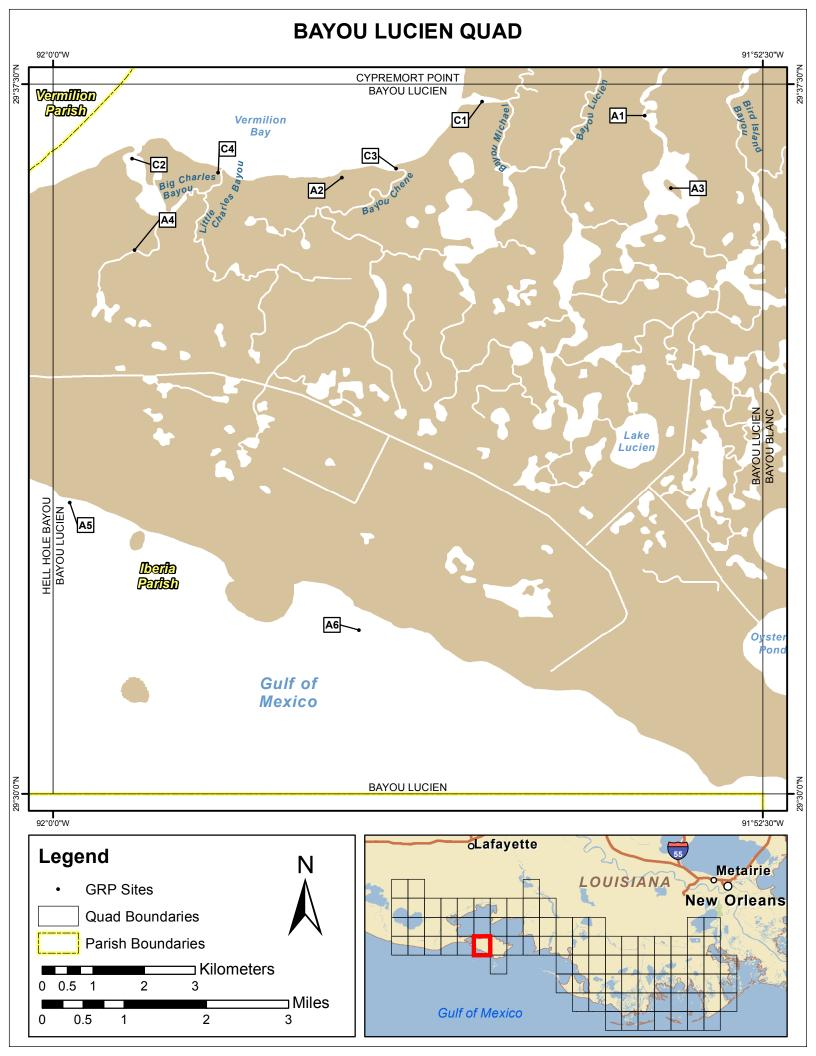
Site Information: A14	Location Information	
Name: Lighthouse Point / Island	Parish: Iberia	
	Quad Name: Hell Hole Bayou	
Priority: A	Quad Number: 2909232	
Site Alias: N/A	Mile Marker:	
Site Description: State Refuge part of Marsh Island Refuge	Managed (Y/N)?: Y - Wildlife Refuge	
	Latitude: 29° 34' 39.766" N	
	Longitude: 92° 01' 55.797" W	
Response Cor	nsiderations	
Site Strategy: Deferred Action	Site Strategy Comments:	
Site Waterbody Type: Straight Coastline		
Current Wave Action: Breaking Waves >1.5 ft		
Waterbody Opening: Not Applicable		
Resources	At Risk	
ESI Code: 6A	Resources At Risk Comments:	
ESI Description 6A: Gravel beaches	Tern nesting area	
Contact Information		
Contact: LDWF	Special Contact:	
Site Statistics		
Submitted By LDWF-DJ Garland and Cassidy Lejeune	State Submitter: LDWF/Lafourche Parish	
Submit Date: 2013.04.16	State Comments:	

Site Information: B1	Location Information	
Name: Portage Lake Primary Inlet	Parish: Vermilion	
	Quad Name: Hell Hole Bayou	
Priority: B	Quad Number: 2909232	
Site Alias: None	Mile Marker:	
Site Description: State Area part of State Wildlife Refuge	Managed (Y/N)?: Y - Wildlife Refuge	
	Latitude: 29° 36' 47.325" N	
	Longitude: 92° 05' 59.802" W	
Response Cor	nsiderations	
Site Strategy: Deflection Booming	Site Strategy Comments:	
Site Waterbody Type: Narrow Tidal Channel		
Current Wave Action: Current >1 kt		
Waterbody Opening: < 500 ft		
Resources	At Risk	
ESI Code: 10A	Resources At Risk Comments:	
ESI Description 10A: Salt- and brackish-water marshes	Sensitive habitat / Paul J. Rainey Sanctuary	
Contact Information		
Contact: LDWF	Special Contact:	
Site Stat	tistics	
Submitted By Rebecca Broussard	State Submitter: DEQ/Vermilion Parish/LDWF/DNR/CPRA	
Submit Date: 2012.09.12	State Comments: Agencies Concur with point	

Site Information: B2	Location Information		
Name: Canal	Parish: Vermilion		
	Quad Name: Hell Hole Bayou		
Priority: B	Quad Number: 2909232		
Site Alias: None	Mile Marker:		
Site Description: Primary Inlet	Managed (Y/N)?: Y - Wildlife Area		
	Latitude: 29° 35' 37.552" N		
	Longitude: 92° 04' 14.608" W		
Response Cor	nsiderations		
Site Strategy: Exclusion Booming	Site Strategy Comments:		
Site Waterbody Type: Narrow Tidal Channel			
Current Wave Action: Currents <1 kt			
Waterbody Opening: < 500 ft			
Resources	At Risk		
ESI Code: 10A	Resources At Risk Comments:		
ESI Description 10A: Salt- and brackish-water marshes	Paul Rainey Sanctuary		
Contact Information			
Contact: National Audubon Society	Special Contact:		
Site Stat	Site Statistics		
Submitted By Rebecca Broussard	State Submitter: DEQ/Vermilion Parish/LDWF/DNR/CPRA		
Submit Date: 2012.09.12	State Comments: Agencies Concur with point		

Site Information: C1	Location Information	
Name: Shell Reefs SW Pass / Porpoise Point	Parish: Iberia	
	Quad Name: Hell Hole Bayou	
Priority: C	Quad Number: 2909232	
Site Alias: None	Mile Marker:	
Site Description: Sensitive Habitat	Managed (Y/N)?: Y - Wildlife Area	
	Latitude: 29° 35' 36.434" N	
	Longitude: 92° 00' 31.330" W	
Response Cor	nsiderations	
Site Strategy: Deflection Booming	Site Strategy Comments:	
Site Waterbody Type: Narrow Tidal Channel		
Current Wave Action: Current >1 kt		
Waterbody Opening: < 500 ft		
Resources	At Risk	
ESI Code: 10A	Resources At Risk Comments:	
ESI Description 10A: Salt- and brackish-water marshes	Sensitive habitat - many small inlets to refuge marshes	
Contact Information		
Contact: LDWF	Special Contact:	
Site Statistics		
Submitted By Prescott Marshall	State Submitter: DEQ/Iberia Parish/LDWF/DNR/CPRA	
Submit Date: 2012.09.12	State Comments: Agencies concur with point	

Site Information: C2	Location Information	
Name: Lighthouse Point	Parish: Iberia	
	Quad Name: Hell Hole Bayou	
Priority: C	Quad Number: 2909232	
Site Alias: None	Mile Marker:	
Site Description: Sensitive Habitat	Managed (Y/N)?: Y - Wildlife Area	
	Latitude: 29° 34' 58.154" N	
	Longitude: 92° 01' 33.766" W	
Response Considerations		
Site Strategy: Deferred Action	Site Strategy Comments:	
Site Waterbody Type: Straight Coastline		
Current Wave Action: Breaking Waves >1.5 ft		
Waterbody Opening: Not Applicable		
Resources	s At Risk	
ESI Code:	Resources At Risk Comments:	
ESI Description	Sensitive habitat - many small inlets to refuge marshes	
Contact Information		
Contact: LDWF	Special Contact:	
Site Statistics		
Submitted By Prescott Marshall	State Submitter: DEQ/Iberia Parish/LDWF/DNR/CPRA	
Submit Date: 2012.09.12	State Comments: Agencies concur with point	



Site Information: A1	Location Information	
Name: Small Bird Island in Platte Bayou	Parish: Iberia	
	Quad Name: Bayou Lucien	
Priority: A	Quad Number: 2909125	
Site Alias: N/A	Mile Marker:	
Site Description: State Refuge part of Marsh Island Refuge	Managed (Y/N)?: Y - Wildlife Refuge	
	Latitude: 29° 37' 10.229" N	
	Longitude: 91° 53' 44.794" W	
Response Cor	nsiderations	
Site Strategy: Deflection Booming	Site Strategy Comments:	
Site Waterbody Type: Straight Coastline		
Current Wave Action: Breaking Waves <1.5 ft		
Waterbody Opening: Not Applicable		
Resources	s At Risk	
ESI Code: 10A	Resources At Risk Comments:	
<b>ESI Description</b> 10A: Salt- and brackish-water marshes	Bird nesting island - gulls, skimmers, and terns	
Contact Information		
Contact: LDWF	Special Contact:	
Site Statistics		
Submitted By LDWF-DJ Garland and Cassidy Lejeune	State Submitter: LDWF/Lafourche Parish	
Submit Date: 2013.04.16	State Comments:	

Site Information: A2	Location Information	
Name: West Bayou Chene / Multiple Tidal Inlets	Parish: Iberia	
	Quad Name: Bayou Lucien	
Priority: A	Quad Number: 2909125	
Site Alias: N/A	Mile Marker:	
Site Description: State Refuge part of Marsh Island Refuge	Managed (Y/N)?: Y - Wildlife Refuge	
	Latitude: 29° 36' 30.717" N	
	Longitude: 91° 56' 56.736" W	
Response Cor	nsiderations	
Site Strategy: Deflection Booming	Site Strategy Comments:	
Site Waterbody Type: Narrow Tidal Channel		
Current Wave Action: Current >1 kt		
Waterbody Opening: < 500 ft		
Resources	s At Risk	
ESI Code: 10A	Resources At Risk Comments:	
ESI Description 10A: Salt- and brackish-water marshes	Sensitive habitat	
Contact Information		
Contact: LDWF	Special Contact:	
Site Statistics		
Submitted By LDWF-DJ Garland and Cassidy Lejeune	State Submitter: LDWF/Lafourche Parish/LDEQ	
Submit Date: 2013.04.16	State Comments:	

Site Information: A3	Location Information	
Name: Large Bird Island in Platte Bayou	Parish: Iberia	
	Quad Name: Bayou Lucien	
Priority: A	Quad Number: 2909125	
Site Alias: N/A	Mile Marker:	
Site Description: State Refuge part of Marsh Island Refuge	Managed (Y/N)?: Y - Wildlife Refuge	
	Latitude: 29° 36' 24.084" N	
	Longitude: 91° 53' 28.167" W	
Response Cor	nsiderations	
Site Strategy: Deflection Booming	Site Strategy Comments:	
Site Waterbody Type: Straight Coastline		
Current Wave Action: Breaking Waves <1.5 ft		
Waterbody Opening: Not Applicable		
Resources	At Risk	
ESI Code: 10A	Resources At Risk Comments:	
ESI Description 10A: Salt- and brackish-water marshes	Bird nesting island - gulls, skimmers, and terns	
Contact Information		
Contact: LDWF	Special Contact:	
Site Statistics		
Submitted By LDWF-DJ Garland and Cassidy Lejeune	State Submitter: LDWF/Lafourche Parish	
Submit Date: 2013.04.16	State Comments:	

Site Information: A4	Location Information	
Name: Big Charles Bayou	Parish: Iberia	
	Quad Name: Bayou Lucien	
Priority: A	Quad Number: 2909125	
Site Alias: N/A	Mile Marker:	
Site Description: State Refuge part of Marsh Island Refuge	Managed (Y/N)?: Y - Wildlife Refuge	
	Latitude: 29° 35' 45.030" N	
	Longitude: 91° 59' 08.389" W	
Response Cor	nsiderations	
Site Strategy: Deflection Booming	Site Strategy Comments:	
Site Waterbody Type: Narrow Tidal Channel		
Current Wave Action: Current >1 kt		
Waterbody Opening: < 500 ft		
Resources	At Risk	
ESI Code: 10A	Resources At Risk Comments:	
ESI Description 10A: Salt- and brackish-water marshes	Wading bird nesting colony	
Contact Information		
Contact: LDWF	Special Contact:	
Site Statistics		
Submitted By LDWF-DJ Garland and Cassidy Lejeune	State Submitter: LDWF/Lafourche Parish	
Submit Date: 2013.04.16	State Comments:	

Site Information: A5	Location Information	
Name: Sandy Beach	Parish: Iberia	
	Quad Name: Bayou Lucien	
Priority: A	Quad Number: 2909125	
Site Alias: None	Mile Marker:	
Site Description: Sensitive Habitat	Managed (Y/N)?: Y - Wildlife Area	
	Latitude: 29° 33' 04.755" N	
	Longitude: 91° 59' 49.524" W	
Response Cor	nsiderations	
Site Strategy: Deferred Action	Site Strategy Comments:	
Site Waterbody Type: Straight Coastline		
Current Wave Action: Breaking Waves >1.5 ft		
Waterbody Opening: Not Applicable		
Resources	s At Risk	
ESI Code: 10A/5/2A	Resources At Risk Comments:	
<b>ESI Description</b> 10A: Salt- and brackish-water marshes / 5: Mixed sand and gravel beaches / 2A: Exposed Wave-cut Platform in clay	Wilson Plover	
Contact Information		
Contact: N/A	Special Contact:	
Site Statistics		
Submitted By LDWF-DJ Garland and Cassidy Lejeune	State Submitter: LDWF/Lafourche Parish	
Submit Date: 2013.04.16	State Comments:	

Site Information: A6	Location Information	
Name: Exposed shell reefs / Island at GOM	Parish: Iberia	
	Quad Name: Bayou Lucien	
Priority: A	Quad Number: 2909125	
Site Alias: N/A	Mile Marker:	
Site Description: State Refuge just south of Marsh Island	Managed (Y/N)?: N	
Refuge shoreline	Latitude: 29° 31' 43.838" N	
	Longitude: 91° 56' 46.135" W	
Response Cor	nsiderations	
Site Strategy: Deferred Action	Site Strategy Comments:	
Site Waterbody Type: Straight Coastline		
Current Wave Action: Breaking Waves >1.5 ft		
Waterbody Opening: Not Applicable		
Resources	s At Risk	
ESI Code:	Resources At Risk Comments:	
ESI Description	Bird loafing area	
Contact Information		
Contact: LDWF	Special Contact:	
Site Statistics		
Submitted By LDWF-DJ Garland and Cassidy Lejeune	State Submitter: LDWF/Lafourche Parish	
Submit Date: 2013.04.16	State Comments:	

Site Information: C1	Location Information	
Name: Entrance to Bayou Michael from Vermilion Bay	Parish: Iberia	
	Quad Name: Bayou Lucien	
Priority: C	Quad Number: 2909125	
Site Alias: None	Mile Marker:	
Site Description: State Refuge part of Marsh Island Refuge	Managed (Y/N)?: Y - Wildlife Refuge	
	Latitude: 29° 37' 19.180" N	
	Longitude: 91° 55' 28.007" W	
Response Cor	nsiderations	
Site Strategy: Deflection Booming	Site Strategy Comments:	
Site Waterbody Type: Narrow Tidal Channel		
Current Wave Action: Current >1 kt		
Waterbody Opening: 500-1000 ft		
Resources	s At Risk	
ESI Code: 10A	Resources At Risk Comments:	
ESI Description 10A: Salt- and brackish-water marshes	Sensitive habitat / Marshland and fisheries	
Contact Information		
Contact: LDWF	Special Contact:	
Site Stat	tistics	
Submitted By Prescott Marshall	State Submitter: DEQ/Iberia Parish/LDWF/DNR/CPRA	
Submit Date: 2012.09.12	State Comments: Agencies concur with point	

Site Information: C2	Location Information	
Name: Entrance to Big Charles Bayou from Vermilion Bay	Parish: Iberia	
	Quad Name: Bayou Lucien	
Priority: C	Quad Number: 2909125	
Site Alias: None	Mile Marker:	
Site Description: State Refuge part of Marsh Island Refuge	Managed (Y/N)?: Y - Wildlife Refuge	
	Latitude: 29° 36' 42.903" N	
	Longitude: 91° 59' 10.002" W	
Response Considerations		
Site Strategy: Deferred Action	Site Strategy Comments:	
Site Waterbody Type: Narrow Tidal Channel		
Current Wave Action: Current >1 kt		
Waterbody Opening: 1000-1500 ft		
Resources	s At Risk	
ESI Code: 10A	Resources At Risk Comments:	
ESI Description 10A: Salt- and brackish-water marshes	Sensitive habitat / Marshland and fisheries	
Contact Information		
Contact: LDWF	Special Contact:	
Site Statistics		
Submitted By Prescott Marshall	State Submitter: DEQ/Iberia Parish/LDWF/DNR/CPRA	
Submit Date: 2012.09.12	State Comments: Agencies concur with point	

Site Information: C3	Location Information	
Name: Entrance to Bayou Chene from Vermilion Bay	Parish: Iberia	
	Quad Name: Bayou Lucien	
Priority: C	Quad Number: 2909125	
Site Alias: None	Mile Marker:	
Site Description: State Refuge part of Marsh Island Refuge	Managed (Y/N)?: Y - Wildlife Refuge	
	Latitude: 29° 36' 36.487" N	
	Longitude: 91° 56' 22.591" W	
Response Considerations		
Site Strategy: Deflection Booming	Site Strategy Comments:	
Site Waterbody Type: Narrow Tidal Channel		
Current Wave Action: Current >1 kt		
Waterbody Opening: < 500 ft		
Resources At Risk		
ESI Code: 10A	Resources At Risk Comments:	
ESI Description 10A: Salt- and brackish-water marshes	Sensitive habitat / Marshland and fisheries	
Contact Information		
Contact: LDWF	Special Contact:	
Site Statistics		
Submitted By Prescott Marshall	State Submitter: DEQ/Iberia Parish/LDWF/DNR/CPRA	
Submit Date: 2012.09.12	State Comments: Agencies concur with point	

Site Information: C4	Location Information	
Name: Entrance to Little Charles Bayou from Vermilion Bay	Parish: Iberia	
	Quad Name: Bayou Lucien	
Priority: C	Quad Number: 2909125	
Site Alias: None	Mile Marker:	
Site Description: State Refuge part of Marsh Island Refuge	Managed (Y/N)?: Y - Wildlife Refuge	
one besonption. Claid Holdge part of March Ioland Holdge	Latitude: 29° 36' 33.884" N	
	Longitude: 91° 58' 15.252" W	
Response Considerations		
Site Strategy: Deferred Action	Site Strategy Comments:	
Site Waterbody Type: Entrance to Bays, etc		
Current Wave Action: Breaking Waves >1.5 ft		
Waterbody Opening: 500-1000 ft		
Resources At Risk		
ESI Code: 10A	Resources At Risk Comments:	
ESI Description 10A: Salt- and brackish-water marshes	Sensitive habitat / Marshland and fisheries	
Contact Information		
Contact: LDWF	Special Contact:	
Site Statistics		
Submitted By Prescott Marshall	State Submitter: DEQ/Iberia Parish/LDWF/DNR/CPRA	
Submit Date: 2012.09.12	State Comments: Agencies concur with point	