
TRACT 41481 - Bossier Parish, Louisiana

All of the lands now or formerly constituting the beds and bottoms of all water bodies of every nature and description the title of which vests in the State of Louisiana, together with all islands arising therein and other lands formed by accretion or by reliction, where allowed by law, excepting tax adjudicated lands, and not presently under mineral lease on June 9, 2010, situated in Bossier Parish, Louisiana, and more particularly described as follows: Beginning at the Northeast corner of State Lease No. 20030 having Coordinates of X = 1,645,728.17 and Y = 668,906.70; thence East 16,248.53 feet to the Northwest corner of State Lease No. 19753 having Coordinates of X = 1,661,976.70 and Y = 668,906.70; thence South approximately 11,816 feet along the West boundary of said Lease No. 19753 to its Southwest corner, also being a point on the North boundary of State Lease No. 10415, as amended, having a Coordinate of X = 1,661,976.70; thence along the boundary of said State Lease No. 10415 the following courses: Westerly approximately 1,297 feet; Southerly approximately 3,904 feet; Easterly approximately 1,321 feet and Southerly approximately 799 feet to a point having a Coordinate of Y = 652,364.67; thence West approximately 16,246 feet to the Northeast corner of State Lease No. 19349, also being the Southeast corner of said State Lease No. 20030 having Coordinates of X = 1,645,728.17 and Y = 652,364.67; thence North 16,542.03 feet along the East boundary of said State Lease No. 20030 to the point of beginning, LESS AND EXCEPT that portion, if any, of said State Lease No. 10415 that may lie within the above described tract, (This tract includes only waterbottoms claimed and owned by the state and specifically excludes any 16th Section land within the nominated tract or water within Section 16 resulting from erosion), above described tract containing approximately 60 acres, all as more particularly outlined on a plat on file in the Office of Mineral Resources, Department of Natural Resources. All bearings, distances and coordinates are based on Louisiana Coordinate System of 1927, (North or South Zone), where applicable.

NOTE: The above description of the Tract nominated for lease has been provided and corrected, where required, exclusively by the nomination party. Any mineral lease selected from this Tract and awarded by the Louisiana State Mineral Board shall be without warranty of any kind, either express, implied, or statutory, including, but not limited to, the implied warranties of merchantability and fitness for a particular purpose. Should the mineral lease awarded by the Louisiana State Mineral Board be subsequently modified, cancelled or abrogated due to existence of conflicting leases, operating agreements, private claims or other future obligations or conditions which may affect all or any portion of the leased Tract, it shall not relieve the Lessee of the obligation to pay any bonus due thereon to the Louisiana State Mineral Board, nor shall the Louisiana State Mineral Board be obligated to refund any consideration paid by the Lessor prior to such modification, cancellation, abrogation, including, but not limited to, bonuses, rentals and royalties.

Applicant: RESOURCE EXPLORATION, L.L.C.

Bidder	Cash	Price/	Rental	Oil	Gas	Other
	Payment	Acre				



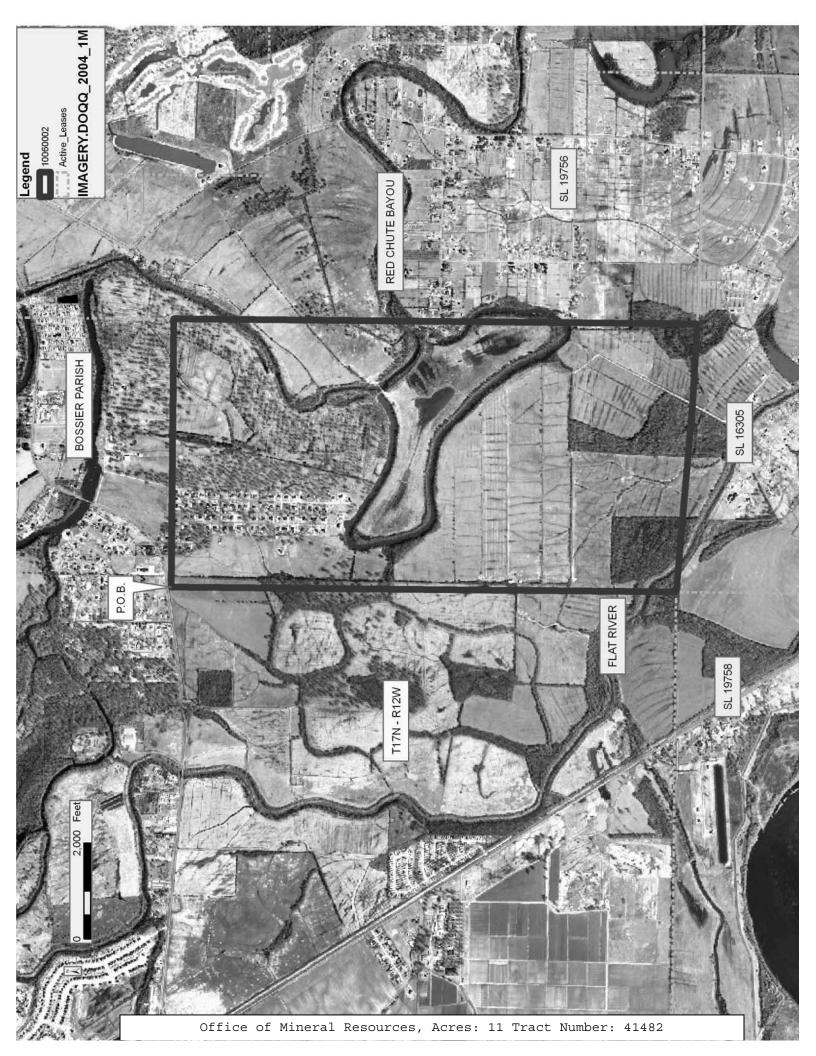
TRACT 41482 - Bossier Parish, Louisiana

All of the lands now or formerly constituting the beds and bottoms of all water bodies of every nature and description the title of which vests in the State of Louisiana, together with all islands arising therein and other lands formed by accretion or by reliction, where allowed by law, excepting tax adjudicated lands, and not presently under mineral lease on June 9, 2010, situated in Bossier Parish, Louisiana, and more particularly described as follows: Beginning at a point having Coordinates of X =1,656,396.70 and Y = 646,600.00; thence East approximately 5,580 feet to a point on the West boundary of State Lease No. 19756 having a Coordinate of Y = 646,600.00; thence Southerly approximately 10,894 feet along the West boundary of said State Lease No. 19756 to its Southwest corner, also being a point the Northern boundary of the State Lease No. 16305; thence Northwesterly along Northern boundary of said State Lease No. 16305 to its Northwest corner, also being the Northeast corner of State Lease No. 19758; thence Northerly approximately 10,513 feet to the point of beginning, LESS AND EXCEPT that portion, if any, of State Lease No. 16305, State Lease No. 19756, and State Lease No. 19758 that may lie within the above described tract, containing approximately 11 acres, all as more particularly outlined on a plat on file in the Office of Mineral Resources, Department of Natural Resources. All bearings, distances and coordinates are based on Louisiana Coordinate System of 1927, (North or South Zone), where applicable.

NOTE: The above description of the Tract nominated for lease has been provided and corrected, where required, exclusively by the nomination party. Any mineral lease selected from this Tract and awarded by the Louisiana State Mineral Board shall be without warranty of any kind, either express, implied, or statutory, including, but not limited to, the implied warranties of merchantability and fitness for a particular purpose. Should the mineral lease awarded by the Louisiana State Mineral Board be subsequently modified, cancelled or abrogated due to the existence of conflicting leases, operating agreements, private claims or other future obligations or conditions which may affect all or any portion of the leased Tract, it shall not relieve the Lessee of the obligation to pay any bonus due thereon to the Louisiana State Mineral Board, nor shall the Louisiana State Mineral Board be obligated to refund any consideration paid by the Lessor prior to such modification, cancellation, or abrogation, including, but not limited to, bonuses, rentals and royalties.

Applicant: RESOURCE EXPLORATION, L.L.C.

Bidder	Cash	Price/	Rental	Oil	Gas	Other
	Payment	Acre				



TRACT 41483 - Bienville Parish, Louisiana

All of the lands now or formerly constituting the beds and bottoms of all water bodies of every nature and description the title of which vests in the State of Louisiana, together with all islands arising therein and other lands formed by accretion or by reliction, where allowed by law, excepting tax adjudicated lands, and not presently under mineral lease on June 9, 2010, situated in Bienville Parish, Louisiana, particularly described as follows: Beginning at a point having Coordinates of X = 1,867,346.10 and Y = 640,002.69; thence South 16,022.27 feet to a point having Coordinates of X = 1,867,346.10 and Y = 623,980.42; thence West 10,560.00 feet to a point having Coordinates of X = 1,856,786.10 and Y = 623,980.42; thence North 16,022.27 feet to a point having Coordinates of X = 1,856,786.10 and Y = 640,002.69; thence East 10,560.00 feet to the point of beginning, containing approximately 42 acres, all particularly outlined on a plat on file in the Office of Mineral Resources, Department of Natural Resources. All bearings, distances and coordinates are based on Louisiana Coordinate System of 1927, (North or South Zone), where applicable.

NOTE: The above description of the Tract nominated for lease has been provided and corrected, where required, exclusively by the nomination party. Any mineral lease selected from this Tract and awarded by the Louisiana State Mineral Board shall be without warranty of any kind, either express, implied, or statutory, including, but not limited to, the implied warranties of merchantability and fitness for a particular purpose. Should the mineral lease awarded by the Louisiana State Mineral Board be subsequently modified, cancelled or abrogated due to the existence of conflicting leases, operating agreements, private claims or other future obligations or conditions which may affect all or any portion of the leased Tract, it shall not relieve the Lessee of the obligation to pay any bonus due thereon to the Louisiana State Mineral Board, nor shall the Louisiana State Mineral Board be obligated to refund any consideration paid by the Lessor prior to such modification, cancellation, or abrogation, including, but not limited to, bonuses, rentals and royalties.

NOTE: The above Tract is located upon a restricted scenic river and all operations in this area must be conducted in strict conformity with the regulations of the Corps of Engineers, U.S. Army.

NOTE: Portions of this tract may be included in existing Department of Conservation units, Field Order Series No. 78, established for Bear Creek Field, and will be subject to royalty payment provision described in Section 14 of the Louisiana State Lease Form Revised 2000.

Applicant: STAFF OFFICE OF MINERAL RESOURCES

Bidder	Cash	Price/	Rental	Oil	Gas	Other
	Payment	Acre				



TRACT 41484 - Bienville Parish, Louisiana

All of the lands now or formerly constituting the beds and bottoms of all water bodies of every nature and description the title of which vests in the State of Louisiana, together with all islands arising therein and other lands formed by accretion or by reliction, where allowed by law, excepting tax adjudicated lands, and not presently under mineral lease on June 9, 2010, situated in Bienville Parish, Louisiana, particularly described as follows: Beginning at a point having Coordinates of X = 1,862,321.56 and Y = 623,980.42; thence South 15,965.57 feet to a point having Coordinates of X = 1,862,321.56 and Y = 608,014.85; thence West 10,560.00 feet to a point having Coordinates of X = 1,851,761.56 and Y = 608,014.85; thence North 15,965.57 feet to a point having Coordinates of X = 1,851,761.56 and Y = 623,980.42; thence East 10,560.00 feet to the point of beginning, containing approximately 35 acres, all particularly outlined on a plat on file in the Office of Mineral Resources, Department of Natural Resources. All bearings, distances and coordinates are based on Louisiana Coordinate System of 1927, (North or South Zone), where applicable.

NOTE: The above description of the Tract nominated for lease has been provided and corrected, where required, exclusively by the nomination party. Any mineral lease selected from this Tract and awarded by the Louisiana State Mineral Board shall be without warranty of any kind, either express, implied, or statutory, including, but not limited to, the implied warranties of merchantability and fitness for a particular purpose. Should the mineral lease awarded by the Louisiana State Mineral Board be subsequently modified, cancelled or abrogated due to the existence of conflicting leases, operating agreements, private claims or other future obligations or conditions which may affect all or any portion of the leased Tract, it shall not relieve the Lessee of the obligation to pay any bonus due thereon to the Louisiana State Mineral Board, nor shall the Louisiana State Mineral Board be obligated to refund any consideration paid by the Lessor prior to such modification, cancellation, or abrogation, including, but not limited to, bonuses, rentals and royalties.

NOTE: The above Tract is located upon a restricted scenic river and all operations in this area must be conducted in strict conformity with the regulations of the Corps of Engineers, U.S. Army.

NOTE: Portions of this tract may be included in existing Department of Conservation units, Field Order Series No. 78, established for Bear Creek Field, and will be subject to royalty payment provision described in Section 14 of the Louisiana State Lease Form Revised 2000.

Applicant: STAFF OFFICE OF MINERAL RESOURCES

Bidder	Cash	Price/	Rental	Oil	Gas	Other
	Payment	Acre				



TRACT 41485 - Bienville and Bossier Parishes, Louisiana

All of the lands now or formerly constituting the beds and bottoms of all water bodies of every nature and description the title of which vests in the State of Louisiana, together with all islands arising therein and other lands formed by accretion or by reliction, where allowed by law, excepting tax adjudicated lands, and not presently under mineral lease on June 9, 2010, situated in Bienville and Bossier Parishes, Louisiana, and more particularly described as follows: Beginning at a point having Coordinates of X = 1,724,775.00 and Y = 619,650.00; thence East 325.00 feet to a point on the West boundary of State Lease No. 20234 having Coordinates of X = 1,725,100.00 and Y = 619,650.00; thence along boundary of said State Lease No. 20234 the following courses: South 450.00 feet to a corner having Coordinates of X = 1,725,100.00 and Y = 619,200.00 and East 5,600.00 feet to its Southeast corner having Coordinates of X = 1,730,700.00 and Y = 619,200.00; thence South 5,250.00 feet to a point having Coordinates of X = 1,730,700.00 and Y = 613,950.00; thence West 5,730.67 feet to a point having Coordinates of X = 1,724,969.33 and Y =613,950.00; thence South 5,524.18 feet to a point having Coordinates of X = 1,724,969.33 and Y = 608,425.82; thence West 5,421.60 feet to a point having Coordinates of X = 1,719,547.73 and Y = 608,425.82; thence North 418.03 feet to a point having Coordinates of X = 1,719,547.73 and Y =608,843.85; thence South 88 degrees 47 minutes 04 seconds East 304.16 feet to a point having Coordinates of X = 1,719,851.82 and Y = 608,837.40; thence North 00 degrees 14 minutes 09 seconds East 5,335.40 feet to a point having Coordinates of X = 1,719,873.78 and Y = 614,172.76; thence North 89 degrees 39 minutes 06 seconds West 326.05 feet to a point having Coordinates of X = 1,719,547.73 and Y = 614,174.74; thence North 304.06 feet to a point having Coordinates of X = 1,719,547.73 and Y = 614,478.80; thence East 5,227.27 feet to a point having Coordinates of 1,724,775.00 and Y = 614,478.80; thence North 5,171.20 feet to the point of beginning, containing approximately 545 acres, all as more particularly outlined on a plat on file in the Office of Mineral Resources, Department of Natural Resources. All bearings, distances and coordinates are based on Louisiana Coordinate System of 1927, (North or South Zone), applicable.

NOTE: The above description of the Tract nominated for lease has been provided and corrected, where required, exclusively by the nomination party. Any mineral lease selected from this Tract and awarded by the Louisiana State Mineral Board shall be without warranty of any kind, either express, implied, or statutory, including, but not limited to, the implied warranties of merchantability and fitness for a particular purpose. Should the mineral lease awarded by the Louisiana State Mineral Board be subsequently modified, cancelled or abrogated due to the existence of conflicting leases, operating agreements, private claims or other future obligations or conditions which may affect all or any portion of the leased Tract, it shall not relieve the Lessee of the obligation to pay any bonus due thereon to the Louisiana State Mineral Board, nor shall the Louisiana State Mineral Board be obligated to refund any consideration

paid by the Lessor prior to such modification, cancellation, or abrogation, including, but not limited to, bonuses, rentals and royalties.

NOTE: This tract encompasses an area beneath which is located on the Bistineau Gas Storage Pool in the Sligo formation of the Pettet Porosity. Accordingly, any mineral related activity, including, but not limited to, the exploration and drilling for, and the production and storage of oil, gas and other liquid or gaseous minerals, conducted under a valid mineral lease which may be obtained from the State, shall be subject to any statewide orders issued by the Louisiana Office of Conservation pertinent to conducting such operations in this area and upon this tract, including particularly, but not limited to, the following: Order Nos. 287, 287-A, 287-A-1, 287-B, Supplement to 287-B, 287-B-1, 287-B-2 and 287-B-3. The successful bidder on this tract shall contact the operator of the Bistineau Gas Storage Pool and the Office of Conservation prior to initiating and conducting any of the aforementioned activity hereon.

NOTE: Bidders are hereby advised that certain areas in Lake Bistineau are the subject of litigation styled, Devon Energy Production Co., L.P. v. Gail Norton, Secretary, United States Department of the Interior, Docket 04-2093 (W.D. La.) wherein the Federal Government ownership or mineral rights to certain accreted lands, and, therefore, title to such accreted lands is in dispute. Any bids accepted by the State Mineral and Energy Board which result in a state mineral lease being given places the successful bidder on notice that, if the result of the above mentioned litigation is adverse to the State, the State's title to that adjudicated acreage, whether the whole or a part of the lease awarded, may be vitiated. Accordingly, all leases awarded by the State Mineral and Energy Board are without warranty of any kind, either express, implied, or statutory, including, but not limited to merchantability and fitness for a particular purpose. Should the awarded lease be subsequently modified, cancelled, or abrogated in any way as a result of the above mentioned or any other litigation, or conflicting private claims which affect or may affect all or any portion of the leased tract, the successful bidder/Lessee, their successors, or assigns shall not be relieved of the obligation to pay any monies due prior to the modification, cancellation, or abrogation, including, but not limited to, bonus, rental and royalty, nor shall the State be obligated to refund those monies paid.

Applicant: THEOPHILUS OIL, GAS & LAND SERVICES, LLC

Bidder	Cash	Price/	Rental	Oil	Gas	Other
	Payment	Acre				




TRACT 41486 - Caddo and De Soto Parishes, Louisiana

All of the lands now or formerly constituting the beds and bottoms of all water bodies of every nature and description the title of which vests in the State of Louisiana, together with all islands arising therein and other lands formed by accretion or by reliction, where allowed by law, excepting tax adjudicated lands, and not presently under mineral lease on June 9, 2010, situated in Caddo and De Soto Parishes, Louisiana, and more particularly described as follows: Beginning at a point on the East boundary of State Lease No. 19459 having Coordinates of X = 1,615,014.68 and Y = 610,925.45; thence South 89 degrees 27 minutes 12 seconds East 10,161.51 feet to the Northwest corner of State Lease No. 19929 having Coordinates of X = 1,625,175.73 and Y = 610,828.48; thence South 00 degrees 57 minutes 49 seconds West 5,531.76 feet along the West boundary of said State Lease No. 19929 having Coordinates of X = 1,625,082.70 and Y = 605,297.50; thence North 89 degrees 03 minutes 50 seconds West 4,853.11 feet to a Northeast corner of State Lease No. 18371, as amended and a point on the East boundary of State Lease No. 18368, as amended having Coordinates of X = 1,620,230.24 and Y = 605,376.79; thence along the boundaries of said State Lease No. 18368 the following courses distances: North 00 degrees 41 minutes 32 seconds East 22.33 feet to a point having Coordinates of X = 1,620,230.51 and Y = 605,399.12 and North 88 degrees 56 minutes 59 seconds West 5,229.25 feet to a point having Coordinates of X = 1,615,002.14 and Y = 605,494.98, also being a point on the East boundary of said State Lease No. 19459; thence North 00 degrees 07 minutes 56 seconds East 5,430.48 feet along the East boundary of said State Lease No. 19459 to the point of beginning, containing approximately 36 acres, all as more particularly outlined on a plat on file in the Resources, Department of Natural Resources. Office of Mineral bearings, distances and coordinates are based on Louisiana Coordinate System of 1927, (North or South Zone), where applicable.

NOTE: The above description of the Tract nominated for lease has been provided and corrected, where required, exclusively by the nomination party. Any mineral lease selected from this Tract and awarded by the Louisiana State Mineral Board shall be without warranty of any kind, either express, implied, or statutory, including, but not limited to, the implied warranties of merchantability and fitness for a particular purpose. Should the mineral lease awarded by the Louisiana State Mineral Board be subsequently modified, cancelled or abrogated due existence of conflicting leases, operating agreements, private claims or other future obligations or conditions which may affect all or any portion of the leased Tract, it shall not relieve the Lessee of the obligation to pay any bonus due thereon to the Louisiana State Mineral Board, nor shall the Louisiana State Mineral Board be obligated to refund any consideration paid by the Lessor prior to such modification, cancellation, abrogation, including, but not limited to, bonuses, rentals and royalties.

Applicant: PROLAND, LLC

Bidder	Cash	Price/	Rental	Oil	Gas	Other
	Payment	Acre				




TRACT 41487 - De Soto and Red River Parishes, Louisiana

All of the lands now or formerly constituting the beds and bottoms of all water bodies of every nature and description the title of which vests in the State of Louisiana, together with all islands arising therein and other lands formed by accretion or by reliction, where allowed by law, excepting tax adjudicated lands, and not presently under mineral lease on June 9, 2010, situated in De Soto and Red River Parishes, Louisiana, and more particularly described as follows: Beginning at a point on the North line of State Lease No. 19842 having Coordinates of X = 1,729,000.00 and Y = 461,670.00; thence North 5,058.12 feet to a point having Coordinates of X = 1,729,000.00 and Y = 466,728.12; thence East 451.07 feet to the Southwest corner of State Lease No. 19839, portion A, having Coordinates of X = 1,729,451.07 and Y = 466,728.12; thence South 89 degrees 13 minutes 43 seconds East 5,251.92 feet along the South line of said State Lease No. 19839, portion A, to its Southeast corner, said corner also being the Northwest corner of State Lease No. 19839, portion B, having Coordinates of X = 1,734,702.51 and Y = 466,657.42; thence South 00 degrees 37 minutes 43 seconds West 4,987.72 feet along the West line of said State Lease No. 19839, portion B, to it Southwest corner, said corner also being the a point on the North line of said State Lease No. 19842, having Coordinates of X = 1,734,647.79 and Y = 461,670.00; thence West 5,647.79 feet along the North line of said State Lease No. 19842 to the point of beginning, (This lease includes only waterbottoms claimed and owned by the state and specifically excludes any land which the state may claim or own and to the mineral rights are vested in the state), approximately 20 acres, all as more particularly outlined on a plat on file in the Office of Mineral Resources, Department of Natural Resources. All bearings, distances and coordinates are based on Louisiana Coordinate System of 1927, (North or South Zone), where applicable.

NOTE: The above description of the Tract nominated for lease has been provided and corrected, where required, exclusively by the nomination party. Any mineral lease selected from this Tract and awarded by the Louisiana State Mineral Board shall be without warranty of any kind, either express, implied, or statutory, including, but not limited to, the implied warranties of merchantability and fitness for a particular purpose. Should the mineral lease awarded by the Louisiana State Mineral Board be subsequently modified, cancelled or abrogated due to existence of conflicting leases, operating agreements, private claims or other future obligations or conditions which may affect all or any portion of the leased Tract, it shall not relieve the Lessee of the obligation to pay any bonus due thereon to the Louisiana State Mineral Board, nor shall the Louisiana State Mineral Board be obligated to refund any consideration by the Lessor prior to such modification, cancellation, abrogation, including, but not limited to, bonuses, rentals and royalties.

Applicant: PRIDE OIL & GAS PROPERTIES, INC.

Bidder	Cash	Price/	Rental	Oil	Gas	Other
	Payment	Acre				




TRACT 41488 - Natchitoches and Red River Parishes, Louisiana

All of the lands now or formerly constituting the beds and bottoms of all water bodies of every nature and description the title of which vests in the State of Louisiana, together with all islands arising therein and other lands formed by accretion or by reliction, where allowed by law, excepting tax adjudicated lands, and not presently under mineral lease on June 9, 2010, situated in Natchitoches and Red River Parishes, Louisiana, and more particularly described as follows: Beginning at a point having Coordinates of X = 1,770,630.00 and Y = 460,110.00; thence East 15,940.00 feet to a point having Coordinates of X = 1,786,570.00 and Y = 460,110.00; thence South 15,755.00 feet to a point having Coordinates of X = 1,786,570.00 and Y = 444,355.00; thence West 15,940.00 feet to a point having Coordinates of X = 1,770,630.00 and Y = 444,355.00; thence North 15,755.00 feet to the point of beginning, containing approximately 300 acres, all as more particularly outlined on a plat on file in the Office of Mineral Resources, Department of Natural Resources. All bearings, distances and coordinates are based on Louisiana Coordinate System of 1927, (North or South Zone), where applicable.

NOTE: The above description of the Tract nominated for lease has been provided and corrected, where required, exclusively by the nomination party. Any mineral lease selected from this Tract and awarded by the Louisiana State Mineral Board shall be without warranty of any kind, either express, implied, or statutory, including, but not limited to, the implied warranties of merchantability and fitness for a particular purpose. Should the mineral lease awarded by the Louisiana State Mineral Board be subsequently modified, cancelled or abrogated due to the existence of conflicting leases, operating agreements, private claims or other future obligations or conditions which may affect all or any portion of the leased Tract, it shall not relieve the Lessee of the obligation to pay any bonus due thereon to the Louisiana State Mineral Board, nor shall the Louisiana State Mineral Board be obligated to refund any consideration paid by the Lessor prior to such modification, cancellation, or abrogation, including, but not limited to, bonuses, rentals and royalties.

Applicant: LESLIE M. COOPER

Bidder	Cash	Price/	Rental	Oil	Gas	Other
	Payment	Acre				




TRACT 41489 - Sabine Parish, Louisiana

All of the lands now or formerly constituting the beds and bottoms of all water bodies of every nature and description the title of which vests in the State of Louisiana, together with all islands arising therein and other lands formed by accretion or by reliction, where allowed by law, excepting tax adjudicated lands, and not presently under mineral lease on June 9, 2010, situated in Sabine Parish, Louisiana, and more particularly described as follows: Beginning at the Southwest corner of State Lease No. 20192, also being the Northwest corner of State Lease No. 20193 having Coordinates of X = 1,606,628.01 and Y = 357,041.14; thence South 01 degrees 15 minutes 44 seconds West 5,292.74 feet along the Western boundary of said State Lease No. 20193 to its Southwest corner having Coordinates of X = 1,606,511.42 and Y = 351,749.69; thence North 89 degrees 26 minutes 35 seconds West 7,611.78 feet to a point on the Eastern boundary of State Lease No. 19158 having Coordinates of X = 1,598,900.00 and Y = 351,823.67; thence North 4,926.33 feet along the Eastern boundary of said State Lease No. 19158 to its Northeast corner also being the Southeast corner of State Lease 19157 having Coordinates of X = 1,598,900.00 and Y = 356,750.00; thence North 291.14 feet along the Eastern boundary of said State Lease No. 19157 to a point having Coordinates of X = 1,598,900.00 and Y = 357,041.14; thence East 7,728.01 feet to the point of beginning, containing approximately 21 acres, all as more particularly outlined on a plat on file in the Office of Mineral Resources, Department of Natural Resources. All bearings, distances and coordinates are based on Louisiana Coordinate System of 1927, (North or South Zone), where applicable.

NOTE: The above description of the Tract nominated for lease has been provided and corrected, where required, exclusively by the nomination party. Any mineral lease selected from this Tract and awarded by the Louisiana State Mineral Board shall be without warranty of any kind, either express, implied, or statutory, including, but not limited to, the implied warranties of merchantability and fitness for a particular purpose. Should the mineral lease awarded by the Louisiana State Mineral Board be subsequently modified, cancelled or abrogated due to the existence of conflicting leases, operating agreements, private claims or other future obligations or conditions which may affect all or any portion of the leased Tract, it shall not relieve the Lessee of the obligation to pay any bonus due thereon to the Louisiana State Mineral Board, nor shall the Louisiana State Mineral Board be obligated to refund any consideration paid by the Lessor prior to such modification, cancellation, or abrogation, including, but not limited to, bonuses, rentals and royalties.

Applicant: BARTON W. MCDONALD

Bidder	Cash	Price/	Rental	Oil	Gas	Other
	Payment	Acre				



TRACT 41490 - Concordia Parish, Louisiana

All of the lands now or formerly constituting the beds and bottoms of all water bodies of every nature and description the title of which vests in the State of Louisiana, together with all islands arising therein and other lands formed by accretion or by reliction, where allowed by law, excepting tax adjudicated lands, and not presently under mineral lease on June 9, 2010, situated in Concordia Parish, Louisiana, particularly described as follows: Beginning at a point Coordinates of X = 2,245,849.65 and Y = 299,508.99; thence West 2,147.39 feet to a point having Coordinates of X = 2,243,702.27 and Y = 299,508.99; thence North 884.90 feet to a point having Coordinates of X = 2,243,702.27 and Y =300,393.89; thence Easterly approximately 980 feet to the southwest corner of said State Lease No. 19724; thence continue Easterly approximately 1167 feet along the south boundary of said State Lease No. 19724 to a point having a Coordinate of X = 2,245,849.65; thence Southerly approximately 885 feet to the point of beginning, estimated to contain approximately 22 acres, all as more particularly outlined on a plat on file in the Office of Mineral Resources, Department of Natural Resources. All bearings, distances and coordinates are based on Louisiana Coordinate System of 1927, (North or South Zone), where applicable.

NOTE: The above description of the Tract nominated for lease has been provided and corrected, where required, exclusively by the nomination party. Any mineral lease selected from this Tract and awarded by the Louisiana State Mineral Board shall be without warranty of any kind, either express, implied, or statutory, including, but not limited to, the implied warranties of merchantability and fitness for a particular purpose. Should the mineral lease awarded by the Louisiana State Mineral Board be subsequently modified, cancelled or abrogated due to the existence of conflicting leases, operating agreements, private claims or other future obligations or conditions which may affect all or any portion of the leased Tract, it shall not relieve the Lessee of the obligation to pay any bonus due thereon to the Louisiana State Mineral Board, nor shall the Louisiana State Mineral Board be obligated to refund any consideration paid by the Lessor prior to such modification, cancellation, or abrogation, including, but not limited to, bonuses, rentals and royalties.

Bidder	Cash	Price/	Rental	Oil	Gas	Other
	Payment	Acre				

Applicant: LESLIE M. COOPER

